# 6th Cycle Housing Element City of Piedmont

# Adopted March 2023

**Revised August 2023** 





This Page Is Intentionally Left Blank

Executive Su	ummary	1
Piedmon	t 6th Cycle Housing Element	1
Key Find	lings	6
(For more in	formation see Appendices A through F.)	6
How to F	Read and Review the Draft Housing Element	
Section I	Introduction	11
I.A	Community Context	11
I.B	Housing Element Purpose	11
I.C	Organization of the Housing Element	
I.D	Data Sources and Methods	13
I.E	Summary of Public Participation	
I.F	Relationship to Other General Plan Elements	
I.G	Other Statutory Requirements	
Section II	Projected Housing Need	
II.A	Introduction and Overview of ABAG Methodology	
II.B	Alameda County Income Limits	
II.C	Regional Housing Needs Allocation	
Section III	Housing Resources	
III.A	Introduction	
III.B	Land Resources	
III.C	Financial and Administrative Resources	27
III.D	Opportunities for Energy Conservation	
Section IV	Housing Plan: Goals, Policies, and Programs	
IV.A	Introduction	
Goal 1: N	New Housing Construction	
Goal 2: H	lousing Conservation	55
Goal 3: A	Affordable Housing Opportunities	
Goal 4: E	Elimination of Housing Constraints	
Goal 5: S	Special Needs Populations	
Goal 6: S	Sustainability and Energy	
Goal 7: E	Equal Access to Housing	
IV.B	Quantified Objectives	

#### PUBLIC ADOPTED HEARING DRAFT

- Appendix A: Demographics and Housing Needs Assessment
- Appendix B: Housing Capacity Analysis and Methodology
- Appendix C: Constraints to Housing Production
- Appendix D: Evaluation of the 2015-2023 Housing Element
- Appendix E: Public Participation and Meeting Summaries
- Appendix F: Affirmatively Furthering Fair Housing Assessment

## **Executive Summary**

### **Piedmont 6th Cycle Housing Element**

#### A. What is the Housing Element and why does it have to be updated?

- The Housing Element is a key part of a city's General Plan and must be updated every eight years, per State law.
- This project will update the Housing Element for the period of 2023 to 2031. The time period of 2023 to 2031 is the 6th housing element cycle (6th cycle).
- The Housing Element will set forth the City's fair housing goals, policies, and programs to address the need for all housing and household types.
- By law the Housing Element must be certified by the California Department of Housing and Community Development (HCD) as meeting housing law requirements.

#### B. What are the components of the Housing Element?

#### The Housing Element will:

- Provide an analysis of development constraints and the immediate and long-term housing needs in Piedmont.
- Identify land and financial resources to meet the City's fair share of housing growth.
- Establish policies that address those needs based on the collective vision and values of the Piedmont community.
- Include programs that would help implement those policies.

The Housing Element, per State Law, must include:

- <u>Housing Element Review</u>: A performance evaluation of policies and programs from previous housing elements. (See Appendix D.)
- <u>Housing Needs Assessment:</u> A review of the existing and projected housing needs, especially regarding special needs populations (e.g., large households, low-income households, seniors, people with disabilities, and others). The demographic and data packets used in this have been pre-approved by HCD. (See Appendix A.)
- <u>Adequate Sites Inventory:</u> A record of suitable land with realistic capacity to accommodate the City's fair share of regional housing needs. (See Appendix B.)

"None of the employees can live in Piedmont with the exception of teenagers who live at home with their parents." -Businesses and Institutions Focus Group Meeting

- <u>Housing Resources Assessment</u>: A record of administrative and financial resources available to support the development, preservation, and rehabilitation of housing. (See Section III.)
- <u>Housing Constraints Assessment:</u> Identified governmental and non-governmental (market, environmental, and others) impediments to housing development. (See Appendix C.)
- <u>Affirmatively Furthering Fair Housing:</u> Analysis of existing fair housing and segregation issues and plan to address any identified disparities in housing needs, displacement, <u>housing mobility</u> or access to opportunity. (See Appendix F.)
- <u>Implementation Plan:</u> Goals, policies, and programs dedicated to meeting the City's housing needs. (See Section IV.)

Adoption of the Housing Element does not:

- Require property owners to do anything to their property.
- Require the City government to physically construct new housing.
- Implement specific controls for individual neighborhoods.
- Amend the Zoning Map or City Code.

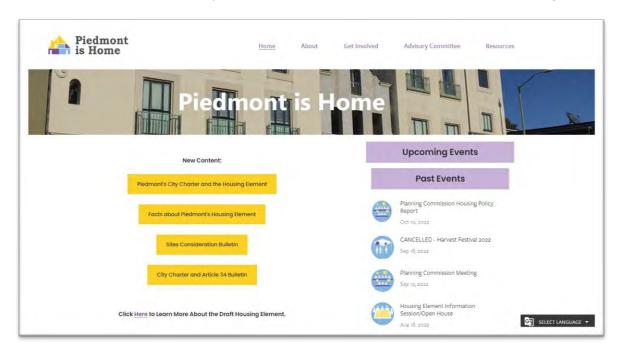
# C. Why is it important that I participate in the 6th Cycle Housing Element Update?

- The analysis of Piedmont residents shows that a large portion of Piedmonters, both renters and homeowners, are cost-burdened, meaning that they pay more than 30 percent of their income on housing. People of color, seniors, and women are more cost-burdened relative to other groups of residents. Many people employed in Piedmont must travel long distances to work. In addition, as the Piedmont community continues to age, there are few options for seniors to 'downsize', move to smaller homes, and remain in the Piedmont community. Families with young children cannot find their first 'starter homes' in Piedmont.
- Your input will help shape Piedmont housing for the next 8 years and make sure policies and programs are inclusive and represent the values and ideas of the diverse population. Your input will guide the development of key ideas, policies, and programs to ensure the future of affordable and accessible housing in Piedmont.



Housing Element flyers posted on a community bulletin board

• The City considers all input received through the outreach process when developing the housing plan for the 6<sup>th</sup> Cycle Housing Element. For more information on public outreach, see Section I.E, titled "Summary of Public Participation", or visit Piedmontishome.org.



#### D. Who is preparing and reviewing the Housing Element update?

On May 3, 2021, the City Council selected a housing consultant team lead by Lisa Wise Consulting (LWC), to prepare the Housing Element update. The Planning Commission, Housing Advisory Committee (HAC), and City Council are reviewing and providing feedback on draft documents, as well as input and guidance on the development of tasks under the Housing Element update process. Ultimately, the Housing Element update must be adopted by the City Council and must be certified by the California Department of Housing and Community Development (CA HCD) by January 31, 2023.

# E. What is the Regional Housing Needs Allocation (RHNA) and how does it relate to the Housing Element?

- Each region of the State is allocated a specific number of housing units to meet the projected housing needs of people in four income categories: very low, low, moderate, and above moderate. Income categories are measured based on Area Median Income (AMI). This allocation is termed the Regional Housing Needs Allocation or "RHNA."
- The RHNA determines how much housing each municipality must accommodate within city limits. Piedmont is tasked with creating a plan to ensure land use and zoning regulations allow for enough housing development to meet the needs of the community. Piedmont does not have to provide, physically construct, or develop all the housing needed but must have a plan that allows the housing to be built.

- See Section II, Projected Housing Need, for more information.
- Piedmont has a total RHNA of **587 units**, categorized as follows:
  - Extremely and Very Low Income: **163 units**
  - Low Income: 94 units
  - Moderate Income: 92 units
  - o Above Moderate Income: 238 units
- The RHNA for the 6th cycle is more than 9 times larger than the goal from the 5th cycle. Therefore, the 6th Cycle Housing Element includes new policies and programs to increase housing opportunities and reduce newly identified constraints to meeting the larger housing targets (see G, below).

#### F. What is the Housing Element Sites Inventory?

- The sites inventory (also called the available land inventory or land resources map) is a crucial part of the Housing Element. In the sites inventory, a jurisdiction identifies where it has capacity to meet the housing production quotas assigned to Piedmont by the State of California and the Association of Bay Area Governments (ABAG) for all income categories (the RHNA). It is typically in the form of a map and table listing features and characteristics of the properties that are suitable for residential development. State law establishes criteria to determine which sites are eligible for inclusion on the sites inventory, with additional restrictions for sites identified for lower income housing. See Appendix B for more information.
- Table ES-1 below demonstrates the City's plan to accommodate the City's RHNA on sites within the City:

	Extremely Low	Very Low	Low	Moderate	Above Moderate	Total
RHNA	See Very Low	163	94	92	238	587
ADUs	See Very Low	48	48	48	16	160
Approved/Entitled Projects	-	-	-	-	1	1
Site Inventory <sup>1,2</sup>	180 <sup>3</sup>			67	237	484
Total Capacity	276			115	254	645
Surplus	19			23	16	58
Source: City of Piedmont, LWC						

1. See Table B-10 in Appendix B for the complete inventory

2. See Section B.3.1 in Appendix B for information on the Specific Plan

3. For calculation purposes, extremely low, very low, and low income totals were grouped.

## G. What are the housing goals Piedmont is working towards? What is meant by the term housing "programs"?

The City of Piedmont's Public Hearing Draft Housing Element contains seven goals, 56 • policies, and 71 programs. The seven goals of the Housing Element are:



- City programs are the actions and public services that City staff will undertake and provide to the community over the next eight years, including the modifications to regulations and procedures required to comply with State law. City programs in the Housing Element must be consistent with other direction in the General Plan.
- Programs implement housing goals and policies and address housing needs, resources, and constraints, as identified in the Housing Element and through community input. For example:

- New housing programs are included in response to input from the Piedmont community indicating a need for housing opportunities for people of diverse ethnic and social backgrounds, seniors, persons with disabilities, people just starting their careers, and families.
- As noted above, the significant increase in the City's RHNA compared to previous cycles has led to changes to the City's policies and programs. The City proposes new policies and programs to update and amend development regulations and land use policies that were not previously considered a constraint, but now play a more significant role in hindering or facilitating housing development.
- New policies and programs are included to implement the recommendations in the sites inventory analysis, prepared in Appendix B, and address constraints to facilitating fair housing, as identified in the analysis conducted in Appendix F.
- Since the 5th cycle, the Governor has signed several new pieces of housing legislation (such as SB330, SB9, AB 2345, and AB1851) that affect housing elements and city regulations. To ensure compliance with State law, the City has proposed new policies and programs in this Housing Element.

### **Key Findings**

#### (For more information see Appendices A through F.)

- Average Piedmont households make more than double the Alameda County area median income (AMI); however, housing in Piedmont is only affordable to the highest earning households. In 2019, Piedmont's median household income was \$224,659 compared to an Alameda County median income of \$99,406.
- Over 80 percent of Piedmont households earn more than 100 percent of the AMI. Approximately 14 percent of Piedmont households are very low- or low-income, earning 80 percent or less of AMI, compared to 39 percent of households in Alameda County.

"I work in Piedmont but cannot afford to live in the City." - Community Workshop Participant

#### PUBLIC HEARINGADOPTED DRAFT

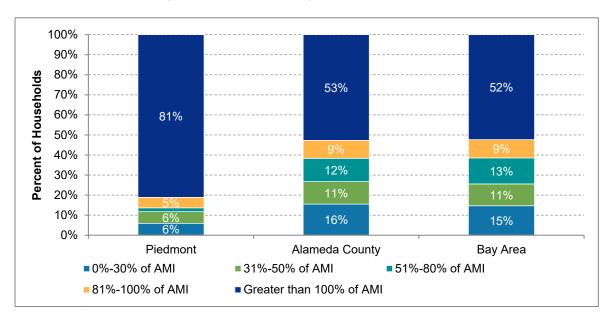


Figure ES-1: Households by Household Income Level

Notes:

Universe: Occupied housing units

Source: ABAG 2021 Pre-certified Housing Needs Data (U.S. Department of Housing and Urban Development (HUD), Comprehensive Housing Affordability Strategy (CHAS) ACS tabulation, 2013-2017 release)

- Approximately 84 percent of lower-income senior households are cost-burdened, while 10 percent of female-headed households with children live below the poverty line.
- Approximately one-fifth of households in Piedmont pay more than 30 percent of their household income on housing costs, meaning they are cost-burdened. Special housing groups, such as seniors, female-headed households, and non-White households, are more likely to face housing challenges (such as housing cost burden).

"We need affordable housing for firefighters, City staff, and teachers." - Community Workshop Participant

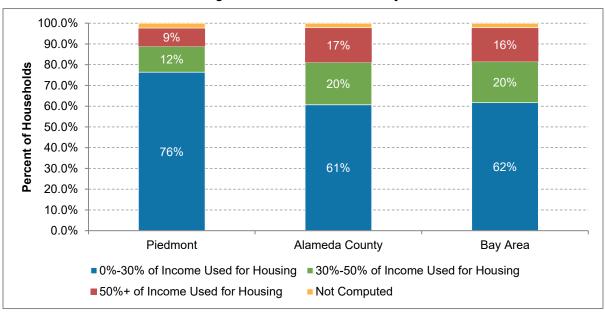


Figure ES-2: Cost Burden Severity

#### Notes:

Cost burden is the ratio of housing costs to household income. For renters, housing cost is gross rent (contract rent plus utilities). For owners, housing cost is "select monthly owner costs", which includes mortgage payment, utilities, association fees, insurance, and real estate taxes. HUD defines cost-burdened households as those whose monthly housing costs exceed 30% of monthly income, while severely cost-burdened households are those whose monthly housing costs exceed 50% of monthly income.

Source: ABAG 2021 Pre-certified Housing Needs Data (U.S. Census Bureau, American Community Survey 5-Year Data (2015-2019), Table B25070, B25091)

- There is limited opportunity currently for multi-family or residential mixed-use development, as Zone C and Zone D are relatively built-out under existing development regulations. Single-family residential development makes up over 68 percent of the City's land area. <u>Development in the</u> region and in neighborhoods on the city border, includes a greater percentage of areas zoned for multifamily housing. More housing units affordable to a range of household incomes would provide greater choices and greater housing mobility to both existing and new residents of Piedmont.
- Zoning Code doesn't allow for a variety of multi-family housing types, and development regulations for multi-family buildings are restrictive (e.g., height, setbacks, and parking).

"Having a diversified housing stock helps everyone, including existing residents and seniors."

- Community and Housing Advocates Focus Group Meeting

 Since the last Housing Element, the City has updated its programs for Accessory Dwelling Units (ADUs). The City has many programs and policies to encourage ADU construction, which have been effective in creating new market-rate and affordable housing opportunities in recent years, with 22 ADUs permitted in 2021, and 27 permitted in 2022.

- Since the last Housing Element, the City facilitated the redevelopment of the former PG&E substation site on Linda Avenue, which provided seven, new multi-family townhomes in Zone C at a residential density of 20 dwelling units per acre.
- Piedmont is a community of great opportunity and is classified as an area of the highest resource, based on economic, education, and environmental indicators. High resource areas are places that offer low-income residents the best chance of a high quality of life, whether through economic advancement, high educational attainment, or clean environmental health.

*"We need young families in Piedmont to create a healthy and diverse community."* 

- Community Workshop Participant

 The City has lower levels of segregation and isolation between neighborhoods (intra-city segregation) than average cities in the Bay Area region. However, the Piedmont community has a low population of racial groups other than non-Hispanic White and Asian populations, which may indicate segregation between Piedmont and the region (inter-city segregation).

#### How to Read and Review the Draft Housing Element

#### Organization.

- This Housing Element is organized into four sections:
  - I. Introduction

Provides an overview of the Housing Element and a summary of public participation.

II. Projected Housing Need

Summarizes the City's Regional Housing Need Allocation (RHNA) by income category for the 6<sup>th</sup> Cycle.

III. Housing Resources

Documents available administrative and financial resources for housing-related activities and summarizes the available land resources to accommodate the RHNA as documented in Appendix B.

IV. Housing Plan: Goals, Policies, and Programs

The City's roadmap to achieving established fair housing goals, which sets targets to facilitate housing of all types, at all income levels.

• The draft Housing Element includes six appendices (Appendices A through F), which detail the City's required technical analyses (Appendices A through D and Appendix F) and provide supplemental outreach information (Appendix E).

#### How to Provide Comments

- The City is seeking input from all perspectives on the contents of the draft Housing Element. Input will be considered in subsequent revised drafts including at the time of Housing Element adoption and throughout implementation. Some topics to consider when reviewing and providing feedback on this draft Housing Element may include:
  - Are there any housing needs (including special needs), constraints, or opportunities that have not been identified in this Housing Element update?
  - Do I have any other ideas on fair housing policies or programs?
  - How can I or my organization support the housing in Piedmont?
  - Any other housing-related comments, questions, or concerns?
- All interested persons are encouraged to provide comments. This can be done by participating at any upcoming meetings, providing comments through <u>Piedmontishome.org</u>, or emailing comments to <u>Piedmontishome@piedmont.ca.gov</u>.

#### What Has Happened/Happens Next

- The City of Piedmont received community input on the draft Housing Element update through the 2022 and made necessary and substantial changes as directed by the Planning Commission and City Council in response to public comment, at that time. With City Council approval, the City submitted the Housing Element to HCD for review in the Fall of 2022.
- The City has made changes, as necessary, in response to HCD feedback and is moving through the Housing Element update adoption process with the Piedmont community, Planning Commission, and City Council. The City is targeting adopting a substantially compliant Housing Element by March 2023.
- Potential environmental impacts of the Housing Element, including Housing Element policies and programs, will be evaluated pursuant to the California Environmental Quality Act (CEQA).

# Section I Introduction

#### I.A Community Context

The City of Piedmont is a charter city of approximately 11,000 residents located in the East Bay Hills, overlooking San Francisco Bay. The City consists primarily of established single-family homes on quiet, tree-lined streets. Piedmont contains five city parks and numerous landscaped areas which offer wooded paths, tennis courts, children's playgrounds, and picnic facilities. Piedmont's 1.7-square-mile area is virtually built-out; its landlocked setting has influenced its historic development patterns and affects its potential for new housing and employment today.

Piedmont is located approximately 10 miles east of San Francisco and is completely encompassed by the City of Oakland. Piedmont's proximity to the Bay Area's major employment centers, in addition to its schools, established neighborhoods, and well-maintained parks make Piedmont a desirable place to live. <u>Piedmont's setting within Alameda County and the greater</u> Bay Area region means it also benefits from public infrastructure, transit networks, highway systems, services, labor pool, and cultural amenities beyond its borders.

#### I.B Housing Element Purpose

The State of California has stated that the availability of decent and suitable housing for every California family is "a priority of the highest order" (California Government Code §54220). This objective has become increasingly urgent in recent years as communities across the State, including Piedmont, endeavor to meet the housing needs of all their residents. State Housing Element Law, established in 1969, recognizes the vital role local governments play in the supply and affordability of housing and requires all cities and counties in California to establish a long-range plan to meet their fair share of regional housing needs. Cities are charged with planning for the welfare of their residents, including ensuring that the existing and projected demands for housing are adequately met.

High housing costs — and related housing instability issues — increase health care costs (for individuals and the State), decrease educational outcomes (affecting individuals, as well as the State's productivity), and make it difficult for California businesses to attract and retain employees.

– State of California 2025 Statewide Housing Assessment

The Housing Element is the primary tool used by the State to ensure local governments are appropriately planning for and accommodating enough housing across all income levels. This

Housing Element covers the planning period 2023-2031. The Housing Element is a mandatory part of a jurisdiction's General Plan, but it differs from other General Plan elements in two key aspects. The Housing Element must be updated every eight years for jurisdictions within a metropolitan planning organization (MPO), such as the Association of Bay Area Governments (ABAG), on a four-year regional transportation plan (RTP) cycle. The Housing Element must also be reviewed and approved (i.e., certified) by the California Department of Housing and Community Development (HCD) to ensure compliance with statutory requirements. Certification also ensures that the City remains eligible for various State and federal funding sources.

In practical terms, the Housing Element provides the City with an opportunity to assess its housing needs and to develop policies and actions that effectively respond to those needs. Amongst other groups, the Housing Element affects teachers in our schools, employees in our local businesses, older residents on fixed incomes, parents and their adult children who want to remain in or return to Piedmont, and young persons wishing to live in the community. Ultimately, the supply and cost of housing affects the entire Bay Area economy and people's quality of life in the region.

At the time of publication, the COVID-19 crisis has impacted the Bay Area in significant ways. The pandemic has made the issue of housing security even more acute as residents face job loss, housing cost pressures, and disparate health impacts from the pandemic. This Housing Element has had to respond to these conditions by transitioning the public outreach process to reflect the limitations brought on by COVID-19. These actions are detailed in this report.

### I.C Organization of the Housing Element

Per California Government Code §65580-65589, a Housing Element must consist of the following components:

- Evaluation of the 2015-2023 Housing Element: An evaluation of the results of the goals, policies, and programs adopted in the previous Housing Element that compares projected outcomes with actual achieved results.
- Demographics and Housing Needs Assessment: An analysis of the existing and projected housing needs of the community. It provides a profile of socio-demographic information, such as population characteristics, household information, housing stock, tenure, and housing affordability. The assessment also considers local special housing needs, such as, seniors, farmworkers, homeless, large households, and female-headed households.
- Housing Capacity Analysis and Methodology: An inventory listing adequate sites that are suitably zoned and available within the planning period to meet the City's fair share of regional housing needs across all income levels.





- **Housing Resources:** An identification of resources to support the development, preservation, and rehabilitation of housing.
- **Constraints to Housing Production:** An assessment of impediments to housing production across all income levels covering both governmental (e.g., zoning, fees, etc.) and nongovernmental (e.g., market, environmental, etc.).
- Housing Plan: This section provides a statement of the community's goals, quantified objectives, and policies to maintain, preserve, improve, and develop housing, as well as a schedule of implementable actions to be taken during the planning period to achieve the goals, objectives, and policies. Quantified objectives for new construction, rehabilitation, and

conserved units by income category (i.e., very low, low, moderate, and above moderate) are included to make sure that both the existing and the projected housing needs are met, consistent with the City's share of the Regional Housing Needs Allocation (RHNA).

Section II of this Housing Element provides a summary of the projected housing need. Section III summarizes the adequacy of housing sites and identifies housing resources. Section IV contains goals, policies, and actions related to housing in Piedmont. The comprehensive research and analysis supporting the development of Section IV, are compiled in appendices to this Housing Element. These appendices contain the full set of information used to inform the City's goals, policies, and programs:

- Appendix A: Demographics and Housing Needs Assessment
- Appendix B: Housing Capacity Analysis and Methodology
- Appendix C: Constraints to Housing Production
- Appendix D: Evaluation of the 2015-2023 Housing Element
- Appendix E: Public Participation and Meeting Summaries
- Appendix F: Affirmatively Furthering Fair Housing Assessment

## I.D Data Sources and Methods

This Housing Element was updated in accordance with California Department of Housing and Community Development (HCD) guidelines for the 6th Housing Element Cycle, incorporating additional considerations required under new State housing-related legislation. Specific





documents are referenced throughout the Housing Element, including but not limited to the Piedmont 2009 General Plan and Zoning Ordinance, as well as the U.S. Census Bureau's OnTheMap mapping and reporting application. The analyses and findings in this document relied on data compiled from various sources, including:

- U.S. Census Bureau (American Community Survey)
- California Department of Housing and Community Development (HCD)
- California Department of Finance (DOF)
- U.S. Department of Housing and Urban Development (HUD)
- Consumer Financial Protection Bureau (CFPB)
- Association of Bay Area Governments (ABAG) pre-certified data

This document was also informed by information provided by residents, business groups, local institutions, City staff, and elected and appointed officials.

### I.E Summary of Public Participation

Public participation is crucial in shaping Piedmont's housing strategy. Understanding the needs of the community enables the development of housing strategies that are most appropriate and effective. Public outreach also allows the City to identify concerns unique to certain stakeholders that may not have been initially apparent. The City's public participation program included five focus group meetings; pop-up information tables at community events; public workshops and meetings; Town Hall meetings; Open House events; Housing Advisory Committee meetings;

meetings of the Planning Commission, Park Commission, and Recreation Commission; City Council meetings; and a variety of online, print, and digital engagement tools. Additionally, while in-person meetings and events were challenging due to the COVID-19 pandemic the City held hybrid meetings, whenever possible, and also attended popular local community events, such as the Harvest Festival on September 19, 2021, and the Labor Day Car Show on September 6, 2021, to raise awareness about the update. Public input played a significant role in the 6<sup>th</sup> Cycle Housing Element, with public comment directly resulting in new, updated, and modified programs, and revisions to the sites inventory. Activities are summarized below. For detailed public outreach summaries and meeting materials, please see Appendix E.



Piedmont Is Home Banners, March 2022

#### Website

The Housing Element update website (<u>Piedmontishome.org</u>) was used to provide an overview of the Housing Element update process and timeline, resources for Housing Element information (e.g., FAQs, meeting notices and summaries, draft documents, etc.), and to provide City contact information. Interested parties could sign up to receive information about upcoming meetings and

documents. The website was available in English, as well as Spanish (translated) and Mandarin (translated).

As of February 17, 2023, the website had received 15,000 total visits, 11,000 unique visitors, and 582 visitors in the past 30 days. Throughout the process, the website saw a substantial increase in visits immediately before and after public events and after flyers were circulated and banners were hung throughout Piedmont, publicizing the Housing Element update.

### Videos

Informational videos prepared as part of the Housing Element update are available at the following links:

#### Welcome from Mayor Teddy Gray King

 <u>https://www.youtube.com/watch?v=l</u> <u>qeilrdyvZA</u>



### Housing Element Introduction

<u>https://www.youtube.com/watch?v=</u>
 ShfKW10FPEA



### Regional Housing Needs Allocation

<u>https://www.youtube.com/watch?v=u</u>
 <u>UotF5M6HwA</u>



#### Housing Element Basics

 <u>https://www.youtube.com/watch?v=</u> <u>S1S5cwcXO98</u>




## Housing Element Components

<u>https://www.youtube.com/watch?v=y</u>
 <u>OTpfd-Lrkc</u>



## Housing Element Basics Animated Video

https://www.youtube.com/watch?v=a 96w9m6Dt7g



#### **Stakeholder/Focus Group Meetings**

The City conducted five focus group meetings over three days in preparation of the Housing Element update:

- Focus Group #1: Friday, July 23, 2021
- Focus Group #2 and #3: Monday, July 19, 2021
- Focus Groups #4 and #5: Thursday, July 22, 2021

Due to the ongoing COVID-19 crisis, the focus groups were held over webinar. Invitations were distributed to 64 individuals representing multiple stakeholder groups (See Appendix E for list of contacted groups). Of the 27 individuals who RSVP'd, 23 participants attended. Two participants who were unable to attend the scheduled meetings were able to provide written feedback.



Piedmont is Home free-standing sign encourages community participation.

#### **Community Workshops**

The City conducted community workshops.

• Community Workshop #1: December 2, 2021

The purpose of the Housing Element Update Community Workshop #1 was to provide an overview of the Housing Element process and the components of a Housing Element, share background information and preliminary findings from housing needs and constraints assessments, and gather questions/comments from meeting participants about critical housing issues, and needs and goals for housing in the City of Piedmont. Approximately 63 participants attended. The community workshop was held over webinar.

• Community Workshop #2: March 24, 2022

The purpose of Workshop #2 was to provide an update on the Housing Element progress and report the results from Workshop #1. Additionally, Workshop #2 was designed to present the Piedmont Housing Puzzle, an interactive online platform designed to allow community members the opportunity to develop their own housing plan to accommodate the City's RHNA. The workshop was centered around an introduction of the Piedmont Housing Puzzle and a live demonstration with workshop participants creating their own housing plans. Following the demonstration, participants had an opportunity to ask questions about how to use the tool or other questions about the Housing Element. Approximately 84 people participated in the virtual workshop. The Piedmont Housing Puzzle was widely publicized, accepted online submissions from March 24, 2022, to May 1, 2022, and generated 2,099 total page views and 1,050 new sessions. The City received 173 community member housing plans and comments.

#### Housing Advisory Committee

In February 2021, the City formed a Housing Advisory Committee (HAC) in part to review and provide feedback on draft documents prepared throughout the Housing Element update process. The HAC is made up of five members, composed of four residents at large and one member of the Planning Commission. The HAC advised on several housing related initiatives in the City, including the Housing Element update. The HAC meetings on the Housing Element are summarized below.

 Housing Advisory Committee #1 Joint Study Session with Planning Commission: September 29, 2021

The presentation included the purpose of the Housing Element, components of a Housing Element, and the project timeline. The presentation also provided discussion of the Regional Housing Needs Allocation (RHNA) for Piedmont broken down by income group, as set by the Association of Bay Area Governments (ABAG). The joint study session was held over webinar.

• Housing Advisory Committee #2: April 19, 2022

The presentation included an overview of the Housing Element, findings from the housing constraints assessment, an overview of the available site inventory, and fair housing goals, policies, and programs. The meeting was held over webinar and encouraged public participation. There were approximately 30 attendees.

#### Park Commission and Recreation Commission Meetings

City staff presented the Housing Element to the following City commissions:

- Park Commission: May 4, 2022
- Recreation Commission: May 18, 2022

The purpose was to:

- Provide an informational report to Piedmont's civic leaders about the Housing Element update
- Provide sources for Housing Element information
- Provide additional forums for public comment
- Highlight the opportunities and tradeoffs of the draft housing programs and sites inventory

The presentations included a description of the Regional Housing Needs Assessment (RHNA) and the 5<sup>th</sup> Cycle Housing Element, an explanation of new 6<sup>th</sup> Cycle Housing Element requirements, the sites inventory and housing plan, next steps, and how to find more information. The commission meetings were held both in the City Hall Council Chambers and over webinar and both accepted public comment.

#### **Planning Commission Meetings**

City staff presented the Housing Element to the Planning Commission on May 12, 2022, in addition to the joint Planning Commission/Housing Advisory Committee meeting described above.

• Planning Commission Meeting: May 12, 2022

City staff presented key findings and recommendations of the Public Review Draft Housing Element (released April 2022) and solicited feedback from the Planning Commission and the general public. The presentation began with an overview of the Housing Element update, and then focused more specifically on the sites inventory and draft goals, policies, and programs. The Planning Commission adopted Resolution 12-PL-22, recommending edits to the Draft Housing Element and recommending that the City Council direct staff to send the Draft Housing Element to the California Department of Housing and Community Development (HCD). The Planning Commission meeting was held both in-person and over webinar; approximately 50 members of the public attended.

• Planning Commission Meeting: January 12, 2023

City staff presented the Housing Element to the Planning Commission at a duly noticed public hearing in the City Council Chambers and on the Zoom and KCOM virtual meeting platforms. The Planning Commission heard a presentation by City staff and consultants, and afterwards conducted the public hearing. Approximately 15 people participated in Council Chambers and an unknown number participated via virtual meeting format. One speaker addressed the Planning Commission and one item of late mail was described to the Planning Commission by staff. The Planning Commissioners deliberated and then adopted a recommendation that the City Council adopt the Housing Element and the Initial Study and Negative Declaration prepared pursuant to CEQA for the Housing Element. The motion passed 3-0 by the Planning Commission to recommend the City Council adopt the 6<sup>th</sup> cycle Housing Element Update with revisions necessary to address HCD comments and adopt the Initial Study and Negative Declaration prepared pursuant to CEQA for the 6<sup>th</sup> Cycle Housing Element project.

• Planning Commission Meeting: March 13, 2023

City staff presented status report on the progress of the Housing Element update to the Planning Commission during a regular meeting held in the City Council Chambers and via the Zoom and KCOM virtual meeting formats. The Commission heard a presentation by staff which outlined the comment letter received by the California Department of Housing and Community Development (HCD) on February 16, 2023, and the City's responses to each of the 29 comments included in the letter. The Planning Commission opened the floor to public comment. No speakers addressed the Commission. Approximately 10 people participated in the meeting in Council Chambers and an unknown number via virtual meeting format. After the close of the public comment segment, the Planning Commission discussed the City's efforts.

In addition to the meetings described above, City staff made presentations monthly at the Planning Commission to provide updates on the Housing Element's progress.

#### Town Hall Meetings

City staff conducted two Town Hall meetings.

• Town Hall Meeting: June 7, 2022

City staff conducted a Town Hall meeting to answer common, recurring questions from Piedmont residents about the Draft Housing Element, and to provide a forum for additional questions. City staff presented answers to 27 questions selected from over 550 comments and questions the City received at various engagement events and by various means throughout the Housing Element update process. The Town Hall meeting was held over webinar.

• Housing Element 102 Session and Open House: August 18, 2022

City staff also conducted a Housing Element 102 Community Information Session. The presentation covered housing element basics, new State laws, penalties for noncompliance, the regional housing needs allocation (RHNA), the site inventory, recent direction from City Council, and the project schedule, and invited participants to an open house in the City Hall courtyard directly afterwards to discuss their questions with City staff.

#### **City Council Meetings**

City staff presented the Housing Element to the City Council.

• City Council Meeting #1: June 20, 2022

City staff presented the Housing Element update to the City Council at a special meeting, soliciting comments and questions from the City Council. At the onset of the meeting, the City Administrator clarified that staff was not seeking a recommendation at this meeting. The presentation began with an overview of the Housing Element update, including key findings, community outreach and noticing, common public comment topics, site inventory, and the implementation plan. Then most of the meeting time was focused on Council discussion and hearing public comment. The City Council did not take action or vote on the Housing Element update, but rather, directed staff to conduct additional analysis regarding the sites inventory. The June 20, 2022, City Council meeting was held both in-person and over webinar. Approximately 60 members of the public attended.

• City Council Meeting #2: August 1, 2022

City staff returned to the City Council to present a high-level economic feasibility analysis for a housing plan that includes the Civic Center sites, as well as alternative sites to accommodate units to be moved from 120 Vista Avenue, 801 Magnolia Avenue, the Highland Avenue grassy strip, and Corey Reich Tennis Center. Staff sought additional direction from City Council with how to proceed in its preparation of the sites inventory. The August 1, 2022 City Council meeting was held both in-person and over webinar.

• City Council Meeting #3: November 15, 2022

On November 15, 2022, the City Council held a special meeting to consider authorizing staff to submit the City's Draft 6<sup>th</sup> Cycle Housing Element to the California HCD for review. The presentation by staff described the revisions in response to comments and ideas made by the Piedmont community to the Draft Housing Element, published April 8, 2022. Approximately 60 people participated in the meeting. At the close of the public comment at the meeting, the City Council granted authorization to City staff by unanimous vote. Additional Outreach and Noticing

In addition to the outreach methods described above, the Housing Element was publicized to Piedmont residents and employees and regional visitors and commuters through the following:

- Piedmont Planning Bulletin: The City prepares and sends regular email bulletins noticing recipients about Planning and housing-related news, updates, and upcoming events.
- Balancing Act: The Piedmont Housing Puzzle, which was demonstrated at Workshop #2, is a digital online platform to provide comments directly to the City regarding opportunities and challenges related to housing in the City of Piedmont.
- Banners: The City posted banners throughout the City along major roadways, such as Grand Avenue, Highland Avenue, and Moraga Avenue to publicize the Housing Element update process and the project website to residents and inter-city commuters.



Piedmont is Home flyer in the window of an educational organization.

 Housing Element Table: The City set up a Housing Element information table at local community events, including the Harvest Festival on September 19, 2021 and the Labor Day Car Show on September 6, 2021, that were staffed by local officials.

• Local Press Coverage: The Piedmont Post newspaper, Piedmonter newspaper, and Piedmont Exedra and Piedmont Civic Association websites advertised and posted links to the public review Draft Housing Element and informed readers about how to submit comments.

#### **Summary of Public Comments**

Comments received are documented comprehensively in Appendix E. Community input played a significant and integral role in crafting the Housing Element including the sites inventory and programs. Some examples of how public outreach and repeated public comments resulted in meaningful program or sites edits to the Housing Element are described below. The topics reflected below represent responses based on hundreds of individual community comments received via email, in person, at hearings, and at public engagement events. The topics are grouped because there are dozens of similar comments received.

- **Blair Park.** The City should consider the role of Blair Park in supporting the City's housing related goals (City included Blair Park in the boundary of the proposed Moraga Specific Plan area in the November 2022 HCD Draft)
- Housing in Zone D. The City should consider the role of mixed-use properties in Zone D to support the City's goals (included additional Zone D sites in the sites inventory in the November 2022 HCD Draft)
- Civic Center Sites. The sites inventory should focus on housing in areas with the greatest opportunity and avoid unnecessarily constraining improvements to City facilities in the Civic Center (removed city owned property in the Civic Center from the sites inventory in the November 2022 HCD Draft, in recognition that is it infeasible for housing on these sites to be developed during the current planning period). In addition, the sites inventory identifies six privately-owned parcels in the Civic Center for the production of moderate and above-moderate housing.)
- Affordable Housing Choice. Piedmont should allow and promote smaller, more affordable homes, especially to lower- income individuals and households (see Programs 2. B, Availability of Small Homes; 4.J, Small Lot Housing Study; 4.K, Small Lot Affordable Housing Study; 5.H, Housing for Extremely Low-Income Individuals and Households; 5.H, Housing for Extremely Low-Income Individuals and Households; 5.I, Housing for Extremely Low-Income Families)
- Accessory Dwelling Units. Piedmont should promote ADUs and make them easier to build on existing lots, or even require ADUs for new single-family residence construction (see Program 1.B, Market-Rate Accessory Dwelling Units; 1.C, Public Engagement for Accessory Dwelling Units; 1.E, Require ADUs for New Single-Family Residence Construction; 1.M, Manufactured and Mobile Homes; 1.S, ADU Compliance; 3.B, Increase Number of Legal Accessory Dwelling Units; 3.C, Monitoring Accessory Dwelling Unit Missed Opportunities; 3.D, Monitoring Additional ADU Development Opportunities; 3.E, Affordable Housing Fund; 3.F, Incentives for Rent-Restricted ADUs; 3.H, Monitor ADU Occupancy/Affordability)
- **Missing Middle Housing.** Piedmont should allow missing middle housing, more multifamily housing, and denser development (see Programs 1.F, Increase Allowances for Housing in Zone B; 1.G, Facilitating Multi-family Development in Zone C; 1.H, Increase

Allowances for Housing in Zone D; <u>1.J SB9 Facilitation Amendments</u>, 1.L, Specific Plan, <u>7.E Fair Housing Mobility Program</u>)

- Religious Facilities. Religious facilities indicated interest in developing housing (see Program 1.D, Allow Religious Institution Affiliated Housing Development in Zone A; 4.V, Allow Emergency Shelters as Accessory uses to Religious Facilities in Zone A; 5.G, Faith Community Participation)
- **Funding.** Members of the public expressed interest in an Affordable Housing Fund (see Program 3.E, Affordable Housing Fund)
- Zoning Standards and Procedures. The City should amend its development and permitting standards to make it easier to build housing, including transitional and supportive housing, housing for people with disabilities, and other special needs groups (see Program 4.L, Allow Parking Reductions for Multi-Family, Mixed-Use, and Affordable Projects; 4.M. Facilitate Multi-Family and Residential Mixed-Use Projects by Right Subject to Objective Standards; 4.N, Allow Transitional and Supportive Housing by Right in Zones that Allow Residential Uses; 4.Q, Parking Reductions for Persons with Disabilities, Seniors, and Other Housing Types; 4.R, Permit Streamlining; 5.D, Accommodations for Disabled Persons; 5.J, Developmentally Disabled Residents; 5.K ,Transitional and Supportive Housing for Extremely Low-Income Residents)

#### I.F Relationship to Other General Plan Elements

The Housing Element is one of seven mandatory elements of the City's General Plan, a longrange vision document that provides guidance for future development in Piedmont. City Council adopted the most recent General Plan in 2009<sup>1</sup>. For the General Plan to provide effective guidance on land use issues, the goals, policies, and programs of each element must be internally consistent with other elements. This Housing Element builds upon the existing General Plan and must be consistent with its goals and policies. To ensure consistency, the General Plan will be amended, as needed, to align with recommendations from the Housing Element. In the event an element of the General Plan is amended, the City will consider the impacts of the amendment on the other elements to maintain consistency across all documents.

### I.G Other Statutory Requirements

<sup>&</sup>lt;sup>1</sup> Piedmont approved its first Preliminary Master Plan in 1958, with amendments addressing noise and safety in 1974 and 1975, respectively. The City adopted its first General Plan in 1984. The 2009 General Plan was the first comprehensive update since 1984 Most recently, the City adopted its updated Environmental Hazard Element on February 18, 2020.

#### Water and Sewer Priority

Government Code §65589.7 requires each public agency or private entity providing water or sewer services to grant a priority for the provision of these services to proposed developments that include lower income housing units. In Piedmont, sewer infrastructure services are provided by the City and water services are provided the East Bay Municipal Utility District (EBMUD). The City has not denied, applied conditions, or reduced the amount of sewer service for a development that includes housing affordable to lower-income households, consistent with State law. As part of this Housing Element, the City will adopt written policies and procedures that grant a priority for sewer hook-ups and service to developments that help meet Piedmont's share of the regional need for lower-income housing (see Policy 4.8 and Program 4.S).

Government Code §65589.7 also requires adopted Housing Elements to be immediately delivered to all public agencies or private entities that provide water or sewer services for municipal and industrial uses, including residential. The City will provide the adopted Housing Element to EBMUD immediately upon adoption.

## Section II Projected Housing Need

#### II.A Introduction and Overview of ABAG Methodology

State Housing Element law (Government Code §65580 et. seq.) requires regional councils of governments to identify for each member jurisdiction its "fair share allocation" of the Regional Housing Needs assessment provided by the California Department of Housing and Community Development (HCD). In turn, each city and county must demonstrate the capacity to accommodate their local share of regional housing needs in the community's Housing Element. Each jurisdiction's responsibility for meeting the overall regional housing need is established as a Regional Housing Needs Allocation (RHNA).

The Association of Bay Area Governments (ABAG), the council of governments for the Piedmont area, adopted its final 6<sup>th</sup> Cycle RHNA allocation methodology in December 2021. ABAG considered several factors in preparing the methodology, which weighed both projected and existing need. Projected need was informed by the target vacancy rate, the rate of overcrowding, and the share of cost-burdened households, household growth, future vacancy need, and replacement need, while existing need considered transit accessibility and job accessibility. The distribution of the RHNA across the four income categories factored in a social equity adjustment, which allocated a lower proportion of lower-income RHNA to jurisdictions that already had a high concentration of such households in comparison to the County, as well as the goal to Affirmatively Further Fair Housing (AFFH), which adjusted the distribution of RHNA in jurisdictions considered either very low or very high resource areas. According to Appendix 6 of ABAG's Final RHNA Plan, Piedmont had a net zero change in RHNA on account of the equity adjustment.

### II.B Alameda County Income Limits

The projected housing needs are broken down by income category based on definitions in the California Health and Safety Code (§50079.5). HCD calculates "extremely low", "very low", "low", "median", "moderate", and "above moderate" income limits, and publishes these limits at the county level. Alameda County's 2021 income limits for households of one to four persons are shown in Table II-1. See Appendix A, Table A-5, for a table listing income limits for households of up to eight persons.

#### Table II-1: Alameda County 2021 Income Limits

Number of Persons in Household	1	2	3	4		
Extremely Low (0-30% of AMI)	\$28,800	\$32,900	\$37,000	\$41,100		
Very Low (30-50% of AMI)	\$47,950	\$54,800	\$61,650	\$68,500		
Low (50-80% of AMI)	\$76,750	\$87,700	\$98,650	\$109,600		
Median (80-120% of AMI)	\$87,900	\$100,500	\$113,050	\$125,600		
Moderate (120% of AMI)	\$105,500	\$120,550	\$135,650	\$150,700		
Source: Department of Housing and Community Development, 2021						

#### II.C Regional Housing Needs Allocation

The RHNA for Piedmont is shown in Table II-2. The City has a total allocation of 587 units for the 2023 to 2031 planning period.

ber of hits 87 63	Percent 100%	Number of Units 88,997	Percent	Number of Units 441,176	Percent
-		,		,	100%
63	28%	22.606	070/		
	2070	23,606	27%	114,442	26%
)4	14%	13,591	15%	65,892	15%
92	15%	14,438	16%	72,712	17%
38	43%	37,362	42%	188,130	42%
tegory, as	ssumed to be 50	)% of the Very L	ow allocation.	II	
	38	38 43%	38         43%         37,362		38 43% 37,362 42% 188,130

#### Table II-2: 6<sup>th</sup> Cycle RHNA

The City of Piedmont is not responsible for the actual construction of these units. Piedmont is, however, responsible for creating a regulatory environment in which the private market could build unit types included in its State housing allocation. This includes the creation, adoption, and implementation of General Plan policies, zoning standards, and/or economic incentives to encourage the construction of various types of units.

# Section III Housing Resources

#### **III.A Introduction**

There are a variety of resources available to support the City in implementing its housing strategy, including resources for landowners, developers, and residents. This Section provides a summary of land resources available to accommodate future housing in the City. The detailed housing capacity analysis and methodology is contained in Appendix B. This Section also includes a list of local, regional, State, and federal programs that provide financial and related assistance to support the City in meeting its housing goals.

#### III.B Land Resources

A critical part of the Housing Element is the sites inventory, which identifies a list of sites that are suitable for future residential development. State law mandates that each jurisdiction ensure availability of an adequate number of sites that have appropriate zoning, development standards, and infrastructure capacity to meet its fair share of regional housing need (i.e., RHNA) at all income levels. The inventory is a tool that assists in determining if the jurisdiction has enough land to meet its RHNA given its current regulatory framework.

#### Identification of Sites Suitable for Housing

The sites identified in the site inventory (Appendix B) are comprised of parcels located in various areas and zones within the City. Due to the nearly built-out nature of Piedmont, critical areas for housing and redevelopment are City-owned property, public land (including a park), and underutilized land used for



commercial and/or mixed-uses. Each site has undergone an assessment to determine development potential and residential unit capacity given existing zoning standards, potential capacity under new zoning regulations, and development trends. For detailed information, please see Appendix B.

#### **Summary of Adequate Sites**

Table III-1 summarizes the City's methods for satisfying its RHNA. Based on accessory dwelling unit (ADU) projections, entitled and proposed projects, available 6<sup>th</sup> Cycle sites (including a zoning amendment program), the City has capacity for 644 units across all income categories, resulting in a 10 percent, or 58-unit, excess over the RHNA.

Assumptions and methodology for this determination and a detailed list of sites are included in Appendix B.

	Extremely Low	Very Low	Low	Moderate	Above Moderate	Total	
RHNA	See Very Low	163	94	92	238	587	
Approved/Entitled Projects	-	-	-	-	1	1	
Remaining RHNA		163	94	92	237	586	
ADUs	See Very Low	48	48	48	16	160	
Site Inventory <sup>1,2</sup>		180 <sup>3</sup>		67	237	484	
Total Capacity		276		115	253	644	
Surplus	19			23	16	58	
<ol> <li>See Appendix B, Table B-11 for the complete inventory</li> <li>See Appendix B, Section B.3.1 for information on the Specific Plan</li> <li>For calculation purposes, extremely low, very low, and low-income totals were grouped.</li> </ol>							

#### Table III-1: Residential Development Potential and RHNA

Source: City of Piedmont, LWC 2021

#### III.C **Financial and Administrative Resources**

The following Section contains a list of financial, administrative, and other resources at the local, regional, State, and federal levels to help the City address its housing needs. Availability of these resources is dependent on governmental priorities, legislation, and continued funding, which may be subject to change at any time.



#### City Resources

SB 2 Housing Programs Grant: On September 16, 2019, the City Council approved the City's application to participate in the State of California SB 2 grants program. The application included a scope of work, which outlined the tasks and activities that the City wished to pursue in order to accelerate the production of housing in Piedmont. The grant application's scope focused efforts on the two main strategies in the existing 2014 Piedmont Housing Element: the construction of ADUs and Junior ADUs on residential properties and development of objective design standards for mixed-use multi-family development in Zones C and D (multi-family and mixed-use zones, respectively).



City Center Plaza in Redwood City, California, is a mixed-use affordable housing development. It has 81 units with a density of 46 du/ac.

Source: http://www.carducciassociates.com/ In 2020. The City's SB 2 grant application was accepted by State of California Department of Housing and Community Development (HCD), and HCD awarded the City \$160,000 in reimbursable funds to complete the project scope. On August 17, 2020, the City Council authorized a contract with Lisa Wise Consulting (LWC) to complete the SB 2 Housing Programs project. The scope of work for ADUs included the analysis of possible incentives for rent-restricted affordable ADUs, including consideration of State and regional grant opportunities, such as Measure A1 (2016). This work is on-going.

• Recent Improvements to Housing Regulations: Piedmont's Zone C, multi-family zoning district, consists of a cluster of parcels near the Oakland Avenue bridge and Linda Avenue, and a few lots scattered among the Zone A district. In 2013, the City modified its commercial zoning district (Zone D) along Grand Avenue and near Highland and Vista Avenues to include mixed-use, multi-family development. In 2017, the City updated the development standards for Zone D to better accommodate mixed-use, multi-family development. In 2020, the City completed comprehensive updates to the Accessory Dwelling Unit Ordinance, consistent with State law. These improvements created new ministerial development standards for both ADUs and Junior ADUs, as well as other changes. Since the 1990's and into the 5<sup>th</sup> Cycle Housing Element, the City has found that an effective housing program is to actively encourage the production of ADUs.

#### **Regional Resources – Alameda County**

- **Measure A1:** Measure A1 is a low-interest loan program funded through a countywide parcel tax and administered by the Alameda County Department of Housing and Community Development (Alameda HCD). In 2016, Alameda County residents voted to adopt Measure A1, a \$580 million property tax revenue bond for affordable housing. The City's Measure A-1 allocation (\$2.2 million) project application was originally set to be approved by the County of Alameda by December 31, 2021, with the funds be spent within 5 years after the application is approved. City staff have received an extension of the application deadline to December 2024.
- AC Boost Down Payment Assistance Program: Funded by Measure A1 funds, the program offers shared appreciation loans of up to \$210,000 to first-time homebuyers who live, work in, or have been displaced from Alameda County. There is limited preference for First Responders and Educators (including public school employees and childcare providers). This program is administered by the non-profit organization Hello Housing, on behalf of Alameda County Housing and Community Development Department.
- Renew AC Home Improvement Loan Assistance Program: Renew AC provides lowincome homeowners in Alameda County with one percent interest rate loans of \$15,000 to \$150,000 to complete home improvement projects ranging from correcting health and safety hazards to accessibility upgrades and structural rehabilitation. No monthly payments are required. Renew AC is operated by Habitat for Humanity East Bay/Silicon

Valley, on behalf of Alameda County Housing and Community Development Department and funded by Measure A1.

 Mortgage Credit Certificate Program: This program provides income eligible first-time home buyers the opportunity to reduce the amount of federal income tax they owe each year they own and live in their home. The Mortgage Credit Certificate (MCC) assists a family in qualifying for a higher first mortgage with no effect on monthly expenses. Refinanced Mortgage Credit Certificates (RMCC) are also available when the homeowner refinances their original MCC Loan. A RMCC must be issued for each refinance for the homeowner to continue receiving their federal tax credit. Funding for this program is provided by the California Debt Limit Allocation Committee (CDLAC).

#### Regional Resources – Housing Authority of the County of Alameda (HACA)

- Section 8 Housing Choice Voucher Program (HCVP): Over 7,000 families and 3,500 housing owners participate in the HCVP. The HCVP provides rental assistance to eligible families and guarantees monthly payments to owners. The family's portion of the rent ranges from 30 to 40 percent of household income, and HACA pays the difference directly to the landlord, up to the established payment standards. Effective May 26, 2021, Section 8 Housing Choice Voucher households are eligible to enroll in an Emergency Broadband Benefit (EBB). The EBB will provide a discount of up to \$50 per month towards broadband service for eligible households and up to \$75 per month for households on qualifying Tribal lands. Eligible households can also receive a one-time discount of up to \$100 to purchase a laptop, desktop computer, or tablet from participating providers if they contribute more than \$10 and less than \$50 toward the purchase price.
- Section 8 Project-Based Program: This program subsidizes the rent and utilities of a unit in a subsidized development. If the tenant in a Project-Based unit moves out of the development during the first year of the lease, the tenant's assistance ends. If the tenant moves out of the development after the first year, the assistance continues and follows the tenant. HACA provides 713 units of Project-Based assistance in the various developments, none of which are currently in Piedmont.
- Section 8 Moderate Rehabilitation Program: This program subsidizes the rent and utilities of a unit in a subsidized development that has undergone some rehabilitation. If, at any time, the tenant in a Section 8 Moderate Rehabilitation unit moves out of the development, the tenant's Section 8 assistance ends. HACA provides 18 units of Section 8 Moderate Rehabilitation assistance at two developments in Hayward and one in Emeryville.
- Section 8 VASH Program: Similar to the Section 8 Housing Choice Voucher Program, the Veterans Affairs Supportive Housing (VASH) Voucher Program helps homeless veterans lease safe, affordable housing. VASH is a partnership between the Veterans Administration (VA) and the U.S. Department of Housing and Urban Development

(HUD). Participating veterans receive case management and clinical services provided by the VA to help them maintain healthy, productive lives.

- Mainstream Voucher Program: HACA administers 189 vouchers under HUD's Mainstream program. The program is targeted to households with at least one non-elderly disabled family member who is homeless, at-risk of homelessness, coming out of an institutional facility or at-risk of entering an institutional facility due to lack of housing. HACA partners with an array of supportive services organizations that provide appropriate services to program participants.
- Eden Council for Home and Opportunity, Inc. (ECHO Housing): ECHO Housing offers
  various programs including classes on how to find, qualify for and buy a home; debt and
  financial education and counseling; and a Rental Assistance Program (RAP) that assists
  with move-in costs or delinquent rent due to a temporary financial setback. They also
  provide tenant-landlord counseling and fair housing services to assist Piedmont renters to
  remain in their homes.

#### **State Resources**

- Accessory Dwelling Unit Grant Program: The ADU Grant Program, provided by the California Housing Finance Agency, provides a grant of up to \$40,000 to reimburse predevelopment costs associated with the construction of the ADU. Pre-development costs include site prep, architectural designs, permits, soil tests, impact fees, property survey, and energy reports.
- Affordable Housing and Sustainable Communities Program (AHSC): Administered by the Strategic Growth Council, this program provides grants and/or loans to fund land-use, housing, transportation, or land preservation projects that support infill and compact development that reduce greenhouse gas emissions.
- **CalHome:** HCD provides grants to local public agencies and non-profit housing developers to assist first-time homebuyers with down payment assistance through deferred-payment loans, rehabilitation, homebuyer counseling, self-help mortgage assistance, or other technical assistance. \$57 million available in State CalHome program.
- California Emergency Solutions and Housing (CESH): This program provides funds for a variety of activities to assist persons experiencing or at risk of homelessness, such as housing relocation and stabilization services (including rental assistance), operating subsidies for permanent housing, flexible housing subsidies, emergency housing operating support, and homeless delivery systems.
- **Homekey:** This program provides funding to protect Californians experiencing homelessness who are impacted by COVID-19.

- Housing for a Healthy California (HHC) Program: This program creates supportive housing for recipients of or those eligible for healthcare provided through the California Department of Health Care Services' Medi-Cal program.
- Housing Navigator's Program: This grant program funds housing navigators to help young adults aged 18 to 21 years secure and maintain housing, with priority for individuals in the foster care system.
- Infill Infrastructure Grant Program (IIG): This program promotes infill housing development by providing grant funding, in the form of gap assistance, for infrastructure improvements required for qualifying multi-family or mixed-use residential development.
- Joe Serna, Jr. Farmworker Housing Grant (FWHG) Program: This program provides deferred payment loans for both owner-occupied and rental housing for agricultural workers, with a priority for lower income households.
- Local Housing Trust Fund (LHTF) Program: This program provides matching funds to local or regional housing trust funds for the creation, preservation, and rehabilitation of affordable housing, transitional housing, or emergency shelters.
- Mills Act: The Mills Act is an economic incentive programs for the restoration and preservation of qualified historic buildings by private property owners. It grants local governments the authority to enter into contracts with owners of qualified historic properties who actively participate in the restoration and maintenance of their historic properties while receiving property tax relief.
- **Mobilehome Park Rehabilitation and Resident Ownership Program (MPRROP):** This program provides financing to support the preservation of affordable mobilehome parks through conversion of the park to an ownership model.
- **Multi-family Housing Program (MHP):** This program provides deferred payment loans for the construction, preservation, and rehabilitation of permanent and transitional rental housing for lower-income households.
- **National Housing Trust Fund:** This program provides deferred payment or forgivable loans for the construction of permanent housing for extremely low-income households. The covenant is for 55 years.
- Permanent Local Housing Allocation (PLHA) Program: This program provides a permanent source of funding to all local governments in California to help cities and counties implement plans to increase affordable housing stock. Funding for this program is provided through a \$75 recording fee on real estate transactions. Also see discussion above under Local Resources.
- **Predevelopment Loan Program (PDLP):** This program provides financing to cover predevelopment costs to construct, preserve, or rehabilitate assisted housing.

- **Supportive Housing Multi-family Housing Program (SHMHP):** This program provides low interest deferred loan payments to developers building affordable rental housing that contain supportive housing units.
- **Transit-Oriented Development (TOD) Housing Program:** This program provides lowinterest loans as gap financing for higher density affordable rental housing near transit.
- Veterans Housing and Homelessness Prevention Program (VHHP): This program supports the acquisition, construction, rehabilitation, and preservation of affordable multi-family housing for veterans and their families.
- **Golden State Acquisition Fund:** This \$93 million fund provides low-cost financing aimed at supporting the creation and preservation of affordable housing across the State.
- **California Housing Finance Agency (CalHFA):** CalHFA offers a variety of low-cost loan programs to support the development of affordable multi-family rental housing, mixed-income housing, and special needs housing.
- California Housing Finance Agency (CalHFA), Mortgage Credit Certificate Program: The MCC program is a homebuyer assistance program designed to help lower-income families afford home ownership. The program allows home buyers to claim a dollar-fordollar tax credit for a portion of mortgage interest paid per year, up to \$2,000. The remaining mortgage interest paid may still be calculated as an itemized deduction.
- **Elderlink:** A senior care referral service licensed by the Department of Public Health. This organization provides independent and free personalized senior care placement services to fully screened and approved nursing home, board and care, and assisted living facilities.

#### Federal Resources

- HOME Program: Participating jurisdictions may use HOME funds for a variety of housing activities, according to local housing needs. Eligible uses of funds include tenant-based rental assistance; housing rehabilitation; assistance to homebuyers; and new construction of housing. HOME funding may also be used for site acquisition, site improvements, demolition, relocation, and other necessary and reasonable activities related to the development of non-luxury housing. Funds may not be used for public housing development, public housing operating costs, or for Section 8 tenant-based assistance, nor may they be used to provide non-federal matching contributions for other federal programs, for operating subsidies for rental housing, or for activities under the Low-Income Housing Preservation Act.
- Community Development Block Grant (CDBG): Federal funding for housing programs is available through the U.S. Department of Housing and Urban Development (HUD). Piedmont participates in the CDBG program through the "Alameda County Urban County CDBG Grant", which applies to HUD for funds on behalf of the City and other jurisdictions, including unincorporated Alameda County, Albany, Dublin, Emeryville, and Newark. The

Alameda CDBG program funds community centers, food banks (including Meals on Wheels-type programs), housing rehabilitation programs, childcare facilities, and park and sidewalk improvements, among other items.

- Section 108 Loan Guarantee Program: Allows CDBG entitlement jurisdictions to leverage their annual grant allocations to access low-cost financing for capital improvement projects. Eligible activities include housing, economic development, public facility, and infrastructure. This program is often used to catalyze private investment in underserved communities or as gap financing.
- Section 811 Project Rental Assistance: HUD offers long-term project-based rental assistance through a NOFA published by the California Housing Finance Agency (CalHFA).
- Emergency Solutions Grants (ESG) Program: This program provides funding for cities, counties, and states to (1) engage homeless individuals and families living on the street;
   (2) improve the number and quality of emergency shelters for homeless individuals and families; (3) help operate these shelters; (4) provide essential services to shelter residents, (5) rapidly rehouse homeless individuals and families, and (6) prevent families/individuals from becoming homeless.
- Veterans Affairs Supportive Housing (VASH) Program: HUD-VASH is a collaborative program between HUD and VA that combines HUD housing vouchers with VA supportive services to help veterans who are homeless and their families find and sustain permanent housing.
- Low-Income Housing Preservation and Residential Home Ownership Act (LIHPRHA): This program requires all eligible HUD Section 236 and Section 221(d) projects at risk of conversion to market-rate rentals from mortgage pre-payments be subject to LIHPRHA incentives, which include subsidies to guarantee an eight percent annual return on equity.
- Low-Income Housing Tax Credit: Administered through the California Tax Credit Allocation Committee (TCAC), the Low-Income Housing Tax Credit (LIHTC) subsidizes the acquisition, construction, and rehabilitation of affordable housing by providing a tax credit to construct or rehabilitate affordable rental housing for low-income households.
- Federal Historic Preservation Tax Program: The Federal Historic Preservation Tax Incentives program encourages private sector investment in the rehabilitation and re-use of historic buildings. The National Park Service and the Internal Revenue Service administer the program in partnership with State Historic Preservation Offices.
- **Continuum of Care (CoC) Program:** The Continuum of Care (CoC) Program is designed to promote communitywide commitment towards ending homelessness. It provides funding to nonprofits, State, and local governments to provide shelter and services to

people experiencing homelessness. CoC also establishes coordinated entry system policies, which are designed to ensure that all people experiencing a housing crisis have fair and equal access and are quickly identified, assessed for, referred, and connected to housing and assistance based on their strengths and needs.

• U.S. Department of Agriculture (USDA) Housing Programs: This program provides homeownership opportunities for individuals and below market-rate loans/grants to public and non-profit organizations for new construction, preservation, or rehabilitation of farmworker/rural multi-family rental housing.

# III.D Opportunities for Energy Conservation

The cost of energy can greatly impact housing affordability, as energy costs can constitute a significant portion of total housing costs. High energy costs also particularly impact low-income households that are less likely to have the ability to cover increased expenses. This section lists energy conservation programs available at the local, regional, State, and federal levels. Energy conservation programs are consistent with the City of Piedmont's Climate Action Plan (CAP 2.0)

### Pacific Gas & Electric and East Bay Community Energy

Pacific Gas & Electric (PG&E) and East Bay Community Energy (EBCE) provide electricity services for the City of Piedmont. PG&E and EBCE assist low-income customers through several programs. PG&E administers all the following programs, even for customers who receive service from EBCE.

- CARE (California Alternate Rates for Energy) Program: This program reduces monthly energy bills for qualified households by about 30 percent (for electricity; 20 percent for natural gas). Eligibility is based on whether any person living in the home participates in a list of public assistance programs or household income guidelines.
- FERA (Family Electric Rate Assistance) Program: Family Electric Rate Assistance is PG&E's rate reduction program for large households of three or more people with low- to middle-income. Qualifications are based on household income guidelines. FERA generally provides an 18 percent discount on electricity.
- Energy Savings Assistance Program: The Energy Savings Assistance Program provides qualified low-income customers with energy-saving improvements at no charge, significantly reducing energy bills. Both renters and owners who live in a house, mobile home, or apartment that is at least 5 years old are eligible. Common improvements may include free weatherization measures and energy-efficient appliances to reduce gas and electricity use.
- **Medical Baseline Program:** Residential customers can get additional quantities of energy at the lowest (baseline) price. To qualify for Medical Baseline a full-time resident in the home must have a qualifying medical condition and/or require the use of a qualifying

medical device to treat ongoing medical conditions. Only one Medical Baseline application per household is required.

- Relief for Energy Assistance through Community Help (REACH): This is a one-time energy-assistance program sponsored by PG&E and administered through non-profit organizations like the Salvation Army from 170 offices in Northern and Central California. Those who have experienced an uncontrollable or unforeseen hardship may receive an energy credit for up to \$300. Generally, recipients can receive REACH assistance only once within a 12-month period, but exceptions can be made for seniors, the physically challenged, and the terminally ill.
- Low-Income Home Energy Assistance Program (LIHEAP): LIHEAP is a federally funded program that helps low-income households pay their energy bills. The program offers a variety of services, including HEAP, which provides one-time financial assistance; LIWP, which provides weatherization services; and the Energy Crisis Intervention Program (ECIP), which assists low-income households that are in a crisis situation, such as receiving a disconnection notice. Qualifying customers receive up to \$1,000 in assistance.
- **Resilient Home:** Resilient Home is a program from EBCE that provides quotes and prenegotiated pricing for property owners considering installing a solar and battery backup system for their home. To further lower customer cost, EBCE partner Sunrun will also pay property owners an additional incentive after installation for agreeing to share their stored energy with EBCE when the power grid is operating normally, but demand is high. For homeowners the incentive is \$500. For multi-family property owners, the incentive will vary based on system size.
- Arrearage Management Plan (AMP): AMP is a debt assistance program eligible to customers enrolled in the CARE or FERMA financial assistance programs. Customers eligible to participate in the AMP program include those who owe at least \$500 on their gas and electric bill, are more than 90 days past due, have made at least one on-time payment, and have been a PG&E or EBCE customer for at least 6 months. The maximum amount eligible for AMP forgiveness is \$8,000.

# **City of Piedmont**

The City has a Climate Action Plan (CAP 2.0), which was initially adopted in 2018. The CAP 2.0 was developed by City staff and a Climate Action Plan Task Force of Piedmont residents with expertise in various aspects of climate solutions, who were appointed by the City Council. The CAP 2.0's building and energy objectives are as follows:

- Reduce residential and commercial building energy use
- Increase renewable energy to 100 percent
- Partner with schools to reduce energy use

- Reduce local air pollution and high global warming potential gases
- Investigate infrastructure upgrades and new technologies
- Serve as a foundation for future planning efforts such as General Plan updates, climate action plans, Housing Element updates, zoning ordinance updates, among others.

An implementing policy of CAP 2.0 is to monitor effectiveness of policies on greenhouse gas (GHG) emissions. The GHG inventory was last updated in 2021. Piedmont's municipal and residential accounts were enrolled into EBCE's 100% renewable energy plan in November of 2018. The City and its residents being enrolled into a 100% renewable energy plan helps to reduce GHGs emissions the City produces; therefore, making significant steps towards reaching the CAP 2.0 objectives. The City of Piedmont has adopted Reach Codes which require all new detached dwelling units to be electric and requires energy improvements at certain building permit cost and size thresholds. Other conservation programs available on a regional, State, and federal level are described below.

### **Regional Energy Resources**

- Alameda County Season of Sharing Critical Family Needs (CFN) Assistance: Onetime, merit-based assistance to applicants who demonstrate a critical need arising from emergency circumstances beyond their control.
- Alameda County Emergency Assistance: The Alameda County Housing Secure Emergency Rental Assistance Program (ACHS-ERAP) helps income-eligible households pay rent and utilities, both for past due and future payments. The federal Consolidated Appropriations Act of 2021 provides funding to support the program. Phase 1 of the program launched March 17, 2021. Phase 1 of the program will prioritize (1) tenant households making less than 30% of the area median income; (2) small rental property owners (5 units or less); and (3) tenants in subsidized affordable housing units. These priorities will be expanded in Phase 2.
- Bay Area Regional Energy Network (BayREN): BayREN provides energy efficiency rebates, no-cost energy consulting to Alameda County residents. Single family homeowners can receive rebates up to \$5,000. BayREN also offers a program for multifamily property owners to qualify for \$750 cash back per unit to save 15% of their building's energy use.

### State Energy Resources

 California Department of Community Services & Development Programs Low-Income Weatherization Program (LIWP): California's Low-Income Weatherization Program (LIWP) provides low-income households with solar photovoltaic (PV) systems and energy efficiency upgrades at no cost to residents. LIWP is the only program of its kind in California that focuses exclusively on serving low-income households with solar PV and energy efficiency upgrades at no cost. The program reduces greenhouse gas emissions and household energy costs by saving energy and generating clean renewable power. LIWP currently operates three program components: Multi-Family, Community Solar, and Farmworker Housing. According to CDS's Nov. 2020 Low-Income Weatherization Program Impact Report, LIWP has received \$212 million from the Greenhouse Gas Reduction Fund since 2014. Note: The multi-family energy efficiency & renewables program component is estimated to end in June 2022.

- California Public Utilities Commission Energy Savings Assistance Program (ESA): ESA provides no-cost weatherization services to low-income households who meet the CARE income guidelines. Services provided include attic insulation, energy efficient refrigerators, energy efficient furnaces, weatherstripping, caulking, low-flow showerheads, water heater blankets, and door and building envelope repairs which reduce air infiltration.
- **GoGreen Home Energy Financing**: The California State program administers financing loans for central heating and air conditioning, windows and appliances, cool roofs, and many other home improvements.
- **Property Assessed Clean Energy (PACE)**: PACE financing allows property owners to borrow money to pay for renewable energy systems, energy efficient improvements, seismic retrofits, and more by spreading the cost of the upgrade over a period of time. Payments are made through a special assessment on the property tax bill.

### Federal Energy Resources

• Federal Housing Administration Energy Efficient Mortgage Program (EEM): This program helps families save money on their utility bills by enabling them to finance energy efficient improvements with their FHA-insured mortgage. The EEM program recognizes that an energy-efficient home will have lower operating costs, making it more affordable for the homeowners. Cost-effective energy improvements can lower utility bills and make more income available for the mortgage payment.

# Section IV Housing Plan: Goals, Policies, and Programs

### **IV.A** Introduction

The Housing Plan of the Housing Element serves as the City's strategy for addressing its housing needs. This section describes the housing goals, policies, and programs of the Housing Element for the City of Piedmont.

~	-
~	_
V	_

Goals are aspirational purpose statements that indicate the City's direction on housing-related needs. Each goal encompasses several policies, which are

statements that describe the City's preferred course of action among a range of other options. Each goal also includes programs, which provide actionable steps to implement the City's goals and to further the City's progress towards meeting its housing allocation. Some programs contain quantified objectives, which refer to the number of units that are expected to be constructed, preserved, or rehabilitated through the program during the planning period. These quantified objectives represent measurable outcomes that can be used to benchmark the success of each program.

This Housing Element contains comprehensive institutional changes intended to significantly increase the amount and type of housing for all income levels in Piedmont. These efforts are expected to be initiated throughout the planning period, which is from January 31, 2023, to January 31, 2031. In accordance with State law, the City will also evaluate the progress and effectiveness of these programs on an annual basis. Together, these initiatives reflect the City's commitment to increasing affordable housing and improving existing housing conditions.

The City has fair housing goals, policies, and programs for the following topics:

- 1. New Housing Construction
- 2. Housing Conservation
- 3. Affordable Housing Opportunities
- 4. Elimination of Housing Constraints
- 5. Special Housing Needs Populations
- 6. Sustainability and Energy
- 7. Equal Access to Housing

The following list of goals, policies, and programs includes a combination of strategies, including a continuation of existing successful policies and programs, as well as new policies and programs to tackle emerging opportunities and constraints, address changes in State law, and provide innovative approaches to accommodate the larger RHNA in the 6<sup>th</sup> Cycle given Piedmont's size and relatively limited options for providing significantly more housing.

### **Goal 1: New Housing Construction**

#### Policies

**Policy 1.1: Adequate Sites.** Maintain an adequate number of sites and opportunities for the development of housing consistent with the Regional Housing Needs Allocation.



Policy 1.2: Housing Diversity and Housing Mobility. Continue to maintain Maintain planning, zoning, and building regulations that accommodate the development of housing for households at all income levels. Strengthen Piedmont's relationship to the Bay Area region for residents seeking greater choices and housing mobility, meaning greater opportunities to improve housing types, sizes, locations, and access to opportunities and amenities.

**Policy 1.3: Promoting Residential Use.** Continue to allow residential uses in all of Piedmont's zoning districts.

**Policy 1.4: Context-Appropriate Programs.** Participate in those State and federal housing assistance programs that are most appropriate to Piedmont and that recognize the limited affordable housing opportunities in the City.

**Policy 1.5: Accessory Dwelling Units.** Continue to allow accessory dwelling units and junior accessory dwelling units "by right" in all residential zones within the City, subject to dimensional and size requirements, parking standards, and occupancy requirement for junior accessory dwelling units, as appropriate.

**Policy 1.6: Accessory Dwelling Units in New or Expanded Homes.** Consider amendments to the zoning ordinance to require the inclusion of accessory dwelling units when new homes are built and when existing homes are expanded.

**Policy 1.7: Housing in Commercial Districts.** Ensure that local zoning regulations, through density limitations and use allowances, accommodate multi-family residential uses on commercial properties in the City, including the addition of apartments to existing commercial buildings.

**Policy 1.8: Mobile and Manufactured Housing.** As required by State law, allow mobile and manufactured housing on all residential areas in the City, subject to the same standards as other homes in that Zone.

**Policy 1.9: Maintaining Buildable Lots.** Outside of Zones C and D, discourage lot mergers, lot line adjustments, and other changes to legally conforming parcels which would reduce the number of buildable lots in the City, except when consolidating lots for multi-family housing production, and encourage lot splits where feasible

**Policy 1.10: Lot Mergers.** Create incentives to merge lots for new multi-family and mixed-use housing in Zone D and multi-family in Zone C.

**Policy 1.11: Intergovernmental Coordination.** Coordinate local housing efforts with the California Department of Housing and Community Development, the County of Alameda, and

adjacent cities. Where City-sponsored housing programs are infeasible due to limited local resources, explore the feasibility of participating in programs initiated by other jurisdictions.

**Policy 1.12: Multi-family Housing City Service Fee:** Require developers of multi-family housing, including mixed-use multi-family housing, to contribute to meeting the costs of City services and infrastructure.

**Policy 1.13: Remediation Grants.** Pursue grants to support remediation and the study feasibility of redevelopment of non-vacant sites, including brownfields, gas stations, and other sites with reuse opportunities.

### Programs

#### 1.A Vacant Land Inventory

A vacant land inventory has been prepared as part of this Housing Element update (see Table B-11). This inventory should be updated regularly, with an indication of the ownership, sites available for sale, and status of any pending construction projects. Information about potential new parcels should be added if lot standards or subdivision regulations change or if lot mergers or splits occur.

- Objective: Prepare a regular update of the City's vacant land inventory, indicating the status and availability of each site in Table B-11 for potential development.
- Timeframe: Annually.
- •\_\_\_Responsible Agency: Planning & Building Department.
- Geographic Targeting: Citywide

### 1.B Market-Rate Accessory Dwelling Units

This Housing Element includes program recommendations for two types of accessory dwelling units. The first recommendation, listed here, relates to market-rate accessory dwelling units. These units have no limit on the rent that may be charged and no restrictions on the income of the occupants. The second set of recommendations, listed under Goal 3, addresses rent-restricted accessory dwelling units, which are subject to deed restrictions that limit the rent that may be charged and the income of the occupants (see Program 3.F).

The City of Piedmont allows market-rate accessory dwelling units by right in all residential zones (including Zone D), provided they meet certain criteria. Such units are permitted through ministerial review, meaning they require no discretionary review by the Planning Commission or neighbors. Piedmont City Code Section 17.38.060 sets forth the development standards that relate to accessory dwelling units. Prior to 2005, a conditional use permit (CUP) was required for "secondary dwelling units." The removal of this

requirement, combined with the relaxation of standards consistent with State law, has increased the volume of applications and created important new housing opportunities in Piedmont.

- Objective: Maintain and update zoning regulations and procedures that support the development of market-rate accessory dwelling units in Piedmont neighborhoods.
- Timeframe: Ongoing (maintain and update existing regulations).
- Responsible Agency: Planning & Building Department with direction of City Council.
- Geographic Targeting: Citywide

### 1.C Public Engagement for Accessory Dwelling Units

The City of Piedmont will expand publicity and public engagement for the ADU programs to reach underserved and racially and ethnically diverse members of the Piedmont community, including residents and employees (also see Program 3.A, Affordable Accessory Dwelling Unit Information Campaign). The City will identify groups and community organizations that have contact with and/or are representative of said groups (e.g., social/religious organizations, non-profit groups) and work with these groups to develop outreach materials to explain the City's ADU program and opportunities with the intent to reach underserved and racially and ethnically diverse groups.

- Objective: Increase awareness of the ADU program amongst underserved and racially and ethnically diverse members of the Piedmont community.
  - o Timeframe:
  - Establish goals and metrics for ADU program and identify underserved and racially and ethnically diverse groups and potential contacts and liaisons by the end of 2022.
  - Coordinate with liaisons and groups to develop appropriate outreach and informational materials by July 2023.
  - o Distribute media and materials by December 2023.
  - Annually monitoring program success starting in January 2024.
- Responsible Agency: Planning & Building Department.
- Geographic Targeting: While promotion of materials and outreach will occur citywide, the City will enhance promotion efforts to reach underserved and racially and ethnically diverse groups.

# 1.D Allow Religious Institution Affiliated Housing Development in Zone A

In 2020, the California legislature passed Assembly Bill (AB) 1851, and AB 2244 in 2022, which encourage the use of religious facility sites (including parking lots) for housing developments and prohibits jurisdictions from requiring replacement parking when used for qualified development. State law defines "religious institution affiliated housing" as housing that is on religious institution property and is eligible for a State density bonus, meaning it has elements of affordability. Consistent with AB 1851 and AB 2244, the City will amend the Zoning Ordinance to allow religious institution affiliated housing development projects by right in Zone A as accessory to a permitted religious institution use, allow these uses at densities up to 21 units per acre, and update the parking requirements consistent with State law (also see Program 4.V regarding allowing emergency shelters as accessory uses to religious facilities in Zone A). The City commits to modifying standards and make making other modifications as needed to achieve maximum allowed densities.

- Objective: To facilitate affordable multifamily housing development in all parts of the city by allowing religious institution affiliated house by right in Zone A, accessory to religious facilities.
- Timeframe: Amend Zoning Ordinance by March 2024.



St. Paul's Commons in Walnut Creek, CA is an affordable housing development sponsored by the neighboring church. It houses 44 units and has a density of 69 du/ac.

#### Source: https://www.housingfinance.com/



Jordan Court at 1601 Oxford Street, Berkeley, CA, is affordable housing, sponsored by the neighboring church. It houses 35 units with a density of 100 du/ac.

Source: Satellite Affordable Housing Associates

- Responsible Agency: Planning & Building Department with direction of City Council and Planning Commission.
- <u>Geographic Targeting: Religious institutions in Zone A, including Corpus</u> <u>Christi Church, Kehilla Synagogue, Piedmont Community Church, Plymouth</u> <u>Community Church, and Zion Community Church.</u>

#### 1.E Require ADUs for New Single-Family Residence Construction

In order to increase the production of ADUs, the City will amend the Zoning Ordinance to require the construction of an ADU or JADU with the construction of a new residence, whether on vacant property or on any property that is proposed to be redeveloped, when

the property meets certain size thresholds to be established in the implementing ordinance. As part of the Program, the City will study and develop an alternative which will allow an in-lieu fee to fund City affordable housing programs, including Programs 3.E and 3.F.

- Objective: To promote housing development, distribute housing growth across the community, and increase the production of housing through ADUs in single family areas.
- Timeframe: Zoning amendment completed within 3 years of the Housing Element rezoning deadline, by January 2026.
- Responsible Agency: Planning & Building Department with direction of the City Council and Planning Commission.
- Geographic Targeting: Zone A and Zone E

#### 1.F Increase Allowances for Housing in Zone B

In order for the City to <u>have</u> adequate capacity to meet its RHNA obligation throughout the planning period, it will expand residential development in publicly owned lands. To ensure these properties are viable for multi-family residential development, the City wants to accommodate at a minimum 20 units per site and will amend the Zoning Ordinance to increase the allowed density in the Public Facilities Zone (Zone B) to 60 dwelling units per acre maximum.

The City has set a target of producing a minimum of 132 units on properties in Zone B See Program 1.L, Specific Plan).

- Objective: To facilitate multi-family housing development in Zone B,
- Timeframe: Zoning amendment completed within 3 years of the Housing Element rezoning deadline, by January 2026.
- Responsible Agency: Planning & Building Department with direction of the City Council and Planning Commission.
- Geographic Targeting: City property in the Zone B zoning district and in particular Moraga Canyon.

### 1.G Facilitating Multi-family Development in Zone C

The City of Piedmont continues to explore ways to encourage or incentivize multi-family development in Zone C. The City already provides rapid processing of development applications and has modified the development standards (i.e., reducing parking requirements for units less than 700 square feet and allowing greater hardscape coverage) to facilitate affordable housing development.

To help further reduce constraints, the City will amend the Zoning Ordinance to increase the maximum allowed residential density in Zone C to 60 dwelling units per acre, will increase the three-story maximum height limitation to 4 stories, and will allow parking reductions for certain multi-family and affordable projects (see Program 4.L below). Reductions to front yard setbacks and increases in lot coverage allowances will also be implemented. The City commits to modifying standards as listed above and <u>make-making</u> other modifications as needed to achieve maximum allowed densities.

Provisions for fee reductions for multi-family projects that incorporate affordable units should continue to be explicitly provided in the Zoning regulations. As noted in



Il Piemonte in Oakland, CA, is a mixed-use development with all 26 units being market rate. This four-story development has a density of 89 du/ac.

Source: http://www.kpaarch.com

Program 4.M, the City intends to replace the Residential Design Guidelines with objective design standards for multi-family and residential mixed-use development. Consistent with State law, housing projects in the City are eligible for a density bonus for projects with a percentage of affordable units.

This program is not necessary for meeting the City's RHNA, but illustrates the City's goodfaith efforts to produce additional housing. The City has set a target of producing 15 units on properties in Zone C.

- Objective: Continue to develop and implement possible incentives and reduce constraints to facilitate multi-family development in Zone C.
- Timeframe: Complete Zoning Amendments by January 2026.
- Responsible Agency: Planning & Building Department with direction of the City Council and the City Planning Commission.
- Geographic Targeting: All of Zone C zoning district.

#### 1.H Increase Allowances for Housing in Zone D

The Piedmont Zoning Ordinance was amended in December 2013 (effective 1/1/14) and updated in 2017 to allow multi-family housing in the Commercial Zone (Zone D) when incorporated as a component of a mixed-use project at densities up to 21 units per acre. This 2017 amendment created an opportunity for residential additions above stores or offices. For residential uses in Zone D, the City requires one parking space for a studio or one-bedroom dwelling unit, one and a half spaces per each two-bedroom dwelling unit, and two spaces for each dwelling unit with three bedrooms or more (accessory dwelling units do not require parking in Piedmont). The City considers requests for parking variances on a case-by-case basis, depending on the physical conditions of each site,

heath, and public safety in the surrounding neighborhood, and whether the required parking would cause an unreasonable hardship in planning, design, or construction of the parking space. As required by State law, density bonuses would be allowed for projects incorporating affordable units.

Since the Ordinance was amended, the City has not seen redevelopment of any commercial properties in Zone D. To help facilitate future mixed-use redevelopment to achieve the City's RHNA, the City will amend the Zoning Ordinance to allow residential densities up to 81 units per acre in Zone D, remove the Conditional Use Permit requirements for multi-family development in Zone D, and relax parking, setback, and lot coverage requirements in Zone D. The City will also waive ground floor commercial in Zone D as an incentive for residential development. In addition, the City will increase allowable height to four stories and reduce parking requirements to minimum one space per unit to facilitate residential development up to 81 units per acre in Zone D. The feasibility analyses and massing study conducted for the Housing Element (see Section B.2.3 of Appendix B) found that 83 units per acre could be achieved in four stories of residential use over a podium level with commercial uses. Due to the high cost of podiumtype construction and the program's emphasis on 100 percent residential development with an affordable housing component, four-stories is a feasible development scenario within the 8-year planning cycle. Moreover, the City further commits to modifying standards as outlined above, and make-making other modifications as needed, to achieve maximum allowed densities.

The City has set a target of producing 191 multi-family or mixed use units in Zone D by the close of the planning period (January 31, 2031).

- Objective: To facilitate redevelopment of commercial and residential sites in Zone D for mixed use and multi-family development, including new mixed-use projects on underutilized commercial and residential sites and the addition of residential units to existing commercial and residential structures
- Timeframe: Zoning amendment completed by January 2026. Ongoing coordination with property owners.
- Responsible Agency: Planning & Building Department with direction of the City Council and Planning Commission.
- Geographic Targeting: All of Zone D zoning district.

#### 1.1 Lot Mergers to Facilitate Housing in Zone C and Zone D

The City is limited in the availability of sites suitable for higher density housing development, with few areas zoned for multi-family development. Of those sites, many are small (less than 0.5 acres). In order to help create viable housing sites and facilitate new

multi-family and mixed-use housing in Zone C and Zone D, the City will amend the City Code to incentivize lot mergers and create lot merger standards.

- Objective: To facilitate new multi-family and mixed-use housing in Zone C and Zone D.
- Timeframe: Zoning amendment completed within 3 years of the Housing Element rezoning deadline, by January 2026. Ongoing coordination with property owners.
- Responsible Agency: Planning & Building Department with direction of the City Council and Planning Commission.
- Geographic Targeting: All of Zone C and Zone D zoning districts.

### 1.J SB 9 Facilitation Amendments

Senate Bill (SB) 9, adopted in 2021, requires proposed housing developments containing no more than two residential units within a single-family residential zone to be considered ministerially, without discretionary review or hearing, if the proposed housing development meets certain criteria. SB 9 also requires local agencies to ministerially approve a parcel map for an urban lot split subject to certain criteria. The goals of the City's program to implement SB 9 are to allow up to four housing units per property in single-family zoning districts like Piedmont's Zone A and Zone E. which includes the promotion-integration of missing middle housing, such as duplexes, triplexes, fourplexes, bungalow courts, and ADUs, in these zones. As part of these amendments, the City will amend the Zoning Code to facilitate missing middle product types up to four units per lot, greater than those standards required at a minimum per State law.

To help create additional housing sites and additional housing<u>and respond to community</u> <u>interest in this housing type during development of the Housing Element</u>, *→*the City will adopt objective design standards for single-family zones (Zone A and Zone E) to help streamline review and approval of projects on properties that are eligible for lot splits and/or additional units under SB 9. In addition, the City will amend the Zoning Ordinance to encourage large lots to take advantage of opportunities under SB 9. Lastly, the City will develop factsheets and FAQs to explain SB 9 to eligible property owners.

The City has set a target of producing 40 units as part of this program.

- Objectives:
  - Facilitate the implementation of SB 9 in Piedmont by adopting objective design standards for SB 9 units/lot splits.
  - Encourage large lot splits per SB 9.
  - Explain the SB 9 process and criteria to property owners to promote housing construction.

- Timeframe:
  - Adopt objective design standards for SB 9 properties by December 2023.
  - Amend the Zoning Ordinance to encourage large lots splits under SB 9 by April 2024.
  - o Develop SB 9 factsheets and FAQs by July 2024.
- •\_\_\_Responsible Agency: Planning & Building Department.
- Geographic Targeting: All of Zone A and Zone E zoning districts.

### 1.K City Services Impact Fee for Multi-family Housing

The City has high standards for provision of services to community residents. In order to maintain the existing level of services, City will study the nexus between the impacts of new multi-family development on City services and infrastructure and the costs to provide the services and infrastructure. If warranted, such study would provide the basis for the City's impact fees for developers of multi-family housing including mixed-use multi-family housing. Fees received will help fund continuation of service to offset potential impacts of the increased population envisioned in the Housing Element.

- Objective: To ensure new projects help pay for the cost of maintaining City services and infrastructure.
- Timeframe: Review impact fees by December 2024. Modify fees, as directed through study, by July 2025
- Responsible Agency: Planning & Building Department with Public Works and Finance Departments with direction of City Council and Planning Commission.
- Geographic Targeting: Citywide.

### 1.L Specific Plan

As described in Appendix B, Section B.3.1, the City owns four sites (comprised of APN 050457901900, 050457908000, 048A700200303, and 050457906100) totaling about 18.25 acres on both the north and south sides of Moraga Avenue near Red Rock Road. The City of Piedmont has the ability to subdivide the parcels and declare them to be surplus under the Surplus Land Act (SLA- California Government Code §54222 et seq.). The intent of this process would be to facilitate the development of below-market-rate housing to help meet the demand for affordable housing in the City. In order for the City to meet its RHNA requirements, these sites need to accommodate at least 132 housing units at all income levels. Given the size of the site, existing constraints, and the desire to preserve the existing public uses (open space, recreation, and City Corporation Yard), the area will be planned using the specific plan process outlined in Government Code §65450 et seq. This process requires the orderly development of the area, including the following: phasing; subdivision; adequate infrastructure; identification of financing; protection of

amenities and City facilities; and production of affordable housing. The goals of the specific plan are as follows.

The first goal is to enable construction of housing at a minimum of 132 units, on portions of the site, totaling approximately 3.5 acres of land, yielding a minimum of 60 units of housing affordable to households earning less than 80 percent of the area median income (AMI) and a minimum of 72 units affordable to households earning more than 80 percent of the AMI.

In addition, specific plan goals include improved safety. New habitable structures shall be built to meet fire code requirements for Wildland Urban Interface Areas.

The specific plan must include replacement and/or modernization of existing Public Works Department facilities, offices, storage areas, vehicle storage areas, etc., so that service capacity is maintained or increased, and so that the facilities meet current building and fire code requirements.

The specific plan must include recreation facilities, including but not limited to an under-14 soccer field, youth baseball/softball field, batting cages, artificial field turf, ballfield seating, a skate spot, a picnic area, and parking for these facilities.

The specific plan must provide all public utilities to new housing and all City facilities to be constructed within the specific plan area in a manner consistent with public safety standards and Piedmont Climate Action Plan goals and programs.

The specific plan must include improvements to pedestrian and vehicular circulation, as determined necessary by the City Engineer, to provide safe pedestrian, bicycle, and motor vehicle movements, ensure safe evacuation routes, and provide optimal emergency response.

The goals of the specific plan include a comprehensive landscape plan for areas planned for development. The landscape plan shall prioritize to the extent practicable: fire safety and the preservation of significant open space, scenic views, and native and heritage trees.

Density in the plan area will be determined at the time of plan development, and could range from 40 to 60 dwelling units per acre, including housing for seniors, disabled persons, single-parents, low-income families, and/or people requiring supportive services. This program requires an amendment to the City's General Plan and the preparation of a specific plan to accommodate the density and create development standards for the unique site conditions. The required amendments would be reviewed by the City Attorney for conformance with the City Charter and other legal requirements. If it is determined that it is infeasible to develop this site during the planning process, the City will consider utilizing other City-owned properties as alternative sites (See Appendix B).

The City will apply for grants and other funding sources to help fund the planning and development of affordable housing in this area. The City could also leverage local, State, and federal affordable housing funding sources.

The City issued a request for proposals (RFP) seeing professional services for the preparation of a Moraga Canyon Specific Plan on January 23, 2023. Proposals were received on March 13, 2023 and contract execution and project kick-off are expected to occur by the end of <u>May-July</u> 2023. There are no known impediments to the development of housing within the study area. The scope of services detailed in the RFP include but are not limited to the following:

- Detailed guidance on phasing and subdivision that accommodates the 60 units of lower-income housing and 72 units of above moderate-income housing identified for the study area in Housing Element program 1.L and the Sites Inventory (Housing Element Appendix B), and that prioritizes and expedites the identification of a site for the development of affordable housing that meets the criteria and timelines to secure Alameda County Measure A-1 funding. (The due date for the City to gain County approval of a project using Measure A-1 funding is December 31, 2024.);
- The preparation of a surplus land declaration;
- A program of implementation measures including regulations, programs, infrastructure projects, and financing measures necessary to implement the Specific Plan; and
- An evaluation of the economic feasibility of the Specific Plan.

Necessary entitlements and the issuance of building permits will occur during the planning period and will be specified through the Specific Plan process. As noted in Appendix F, any new housing in Piedmont represents increased access to opportunity and housing mobility, as the City is considered to be "highest resource" throughout. The Specific Plan will promote housing choice and affordability, given that it includes measures to provide housing for below-market rate households, which will help overcome existing patterns of income segregation within the Bay Area and East Bay region.

The City will also determine appropriate partnership opportunities in order to ensure successful implementation of this program and adequate funding for the development of affordable housing. Proposals would be reviewed and approved by the City Council.

- Objective: Develop a specific plan to accommodate at least 132 dwelling units at a density of 40 to 60 dwelling units per acre affordable to a variety of households, including seniors, disabled persons, single-parents, low-income families, and people requiring supportive services.
- Timeframe:

- Award contract for professional services for the preparation of the specific plan and kick off project by <u>May-July</u> 2023.
- Apply for available grant funding by <u>mid-December</u>2024.
- Begin subdivision of site and Surplus Land declaration <u>timed to be</u> <u>completed concurrent with Specific Plan adoption.</u> no later than early <u>2024.</u>
- <u>0</u>
- Prepare specific plan with the goal of completion by the end of 2025.
- Adopt specific plan, General Plan amendments (See Program 1.P), and associated development standards by the end of 20262025.
- Pursue goal of entering into exclusive negotiating agreement with development partners by the end of 2026.
- <u>Issue building permits by the end of 2027 (if an agreement is finalized</u> with developers by 2026).
- <u>Identify alternative site(s) by June 2027 (if no agreement is finalized by</u> the end of 2026).
- Responsible Agency: Planning & Building Department, with direction of City Council and Planning Commission.
- <u>Geographic Targeting: City owned land in Moraga Canyon within the Zone B</u>
   <u>zoning district.</u>

#### 1.M Manufactured and Mobile Homes

Though the City does not contain existing mobile home parks, mobile and manufactured homes can be an important source of housing choice and affordability. As manufactured homes that meet certain requirements must be permitted in mobile home parks and are frequently regulated by jurisdictions together, they are discussed here jointly.

Government Code §65852.3 requires cities to allow and permit manufactured and mobile homes on a permanent foundation in the same manner and in the same zone as a conventional stick-built structure, subject to the same development standards that a conventional single-family home on the same lot would be subject to. The sole reference to manufactured homes in the Zoning Ordinance is located in Chapter 17.38 (Accessory Dwelling Units), where manufactured homes are identified as being included in the definition of an ADU. During the 5<sup>th</sup> cycle, two manufactured ADUs on permanent foundations were built in Piedmont.

The 5th Cycle Housing Element Update carried forward a 4th Cycle recommendation, Policy 1.8 (Mobile and Manufactured Housing), to allow mobile and manufactured housing on all lots in the City subject to design standards which ensure that such housing is compatible in character with the community. To ensure compliance with State law and allowance of manufactured homes in single family zones as a primary structure, the Housing Element includes this program.

- Objective: Amend the Zoning Ordinance to allow manufactured homes consistent with State law.
- Timeframe: Amend the Zoning Ordinance by March 2024.
- Responsible Agency: Planning & Building Department with direction of City Council and Planning Commission.
- <u>Geographic Targeting: Citywide.</u>

### 1.N Municipal Services Parcel Tax Study

The City will study the local municipal services parcel tax to determine if the tax could be structured to collect an annual tax from each new unit created under Housing Element programs, including ADUs over 750 square feet (as allowed by State law). Potential revenue enhancements will be measured against the possibility of creating new constraints to housing production.

- Objective: Study local municipal services tax to potentially generate additional revenue from units created under Housing Element programs.
- Timeframe: Conduct study by April 2026.
- Responsible Agency: Planning & Building Department and Finance Department with direction of City Council and Planning Commission.
- <u>Geographic Targeting: Citywide.</u>

### 1.0 Gas Station and Brownfields Remediation Study

The City will pursue a brownfields grant to study the remediation of gas stations in Zone D<u>and other possible contaminated sites</u> in Piedmont. If a study shows potential for successful remediation, gas station sites could be converted to residential opportunity sites consistent with Zone D regulations, as discussed in section 1.H. This program is not necessary for meeting the City's RHNA, but illustrates the City's good-faith efforts to produce additional housing.

- Objective: Obtain grant to study gas station remediation to convert underutilized gas station sites to residential parcels.
- Timeframe: Pursue funding and (if funding received) begin study by March 2025. If funding <u>is\_not</u> available, present status to Council in March 2025 for direction and <u>consideration\_sources\_</u>of alternate funding.
- Responsible Agency: Planning and Building Department with direction of City Council and Planning Commission.

 Geographic Targeting: Existing gas stations in Zone D zoning district and sites with possible hazardous materials contamination, such as lead paint or contamination from fuel storage tanks on neighboring property.

#### 1.P General Plan Amendments

To ensure consistency between the City's General Plan and the Zoning Ordinance, the City will amend the General Plan to allow the uses and densities as proposed under the Housing Element in Programs 1.D, 1.F, 1.G, 1.H, and 1.L.

- Objective: Maintain consistency in City regulatory and policy documents.
- Timeframe: Amend General Plan consistent with programs describe in Program 1.P above, by January 2026.
- Responsible Agency: Planning and Building Department with direction of the City Council and Planning Commission.
- Geographic Targeting: Citywide.

### 1.Q Density Bonus Ordinance

Issue a request for proposals for a consultant or consulting firm to develop a local density bonus that is inclusive of State of California density bonus incentives and creates incentives for local goals for affordable housing above the minimum requirements of State density bonus law.

- Objective: Encourage utilization of the density bonus to promote market-rate and affordable housing construction.
- Timeframe: RFP and Zoning amendment completed within 3 years of the Housing Element rezoning deadline, by January 2026.
- Responsible Agency: Planning and Building Department with direction of the City Council and Planning Commission.
- Geographic Targeting: Citywide.

### 1.R Lower-Income Sites Modifications to Address Shortfall

Because the standards are not in place to accommodate the RHNA obligation at the time of Housing Element adoption, the City has a shortfall of sites. Consistent with California Government Code Section 65583.2(h) and (i), sites identified in the sites inventory for lower income units will also be modified to:

- 1. Allow owner-occupied and rental multi-family use by-right for developments in which 20 percent or more of the units are affordable to lower-income households;
- 2. Accommodate a minimum of 16 units per site;

- 3. Establish a minimum density of 20 units per acre; and
- 4. Require residential use occupancy of at least 50 percent of the total floor area of any mixed-use project on these sites.

Lower income sites will also have zoning standards relaxed to facilitate achievement of the maximum allowed densities according to the densities, development standards, and uses allowed by the various zoning standard relaxation programs, identified above under Goal 1 to facilitate achievement of the maximum density targets (See Programs 1.D, 1.F, 1.G, 1.H, and 1.L). The lower income RHNA is accommodated on 16.9 acres of sites throughout the City. The City will amend the zoning regulations of the entire 16.9 acres of the lower income sites in the sites inventory as described in this program in order to comply with California State law and to meet RHNA.

- Objective: Accommodate the lower income shortfall as required by Government Code Section 55583.2(h) and (i).
- Timeframe: Amend the Zoning Ordinance as described above by April 2024. Complete zoning amendment programs (1.D, 1.F, 1.G, and 1.H by January 2026)
- Responsible Agency: Planning and Building Department, with direction of City Council and Planning Commission.
- Geographic Targeting: New housing programs increasing development potential in Zone A, Zone B, Zone C, Zone D, and Zone E.

### 1.S ADU Compliance

The City will revise its ADU ordinance for compliance with State law to address any issues that the California Department of Housing and Community Development (HCD) raises upon review of the City's ordinance. The City anticipates that HCD will be providing comments to the City on its current ordinance.

- Objective: Encourage the creation of accessory dwelling units by adopting an ordinance that is compliant with State law.
- Timeframe: Zoning amendment completed within 6 months of receipt of the letter from HCD
- Responsible Agency: Planning and Building Department with direction of the City Council and Planning Commission.
- <u>Geographic Targeting: Citywide.</u>

### 1.T On- and Off-Site Improvement Standards

The City of Piedmont requires on- and off-site improvements for certain projects, as established in Chapter 17 (Planning & Land Use), Chapter 18 (Streets & Sidewalks), and Chapter 19 (Subdivisions) of the Piedmont City Code. Many of the standards are not codified and are subject to City Engineer interpretation.

To facilitate and streamline housing development and ensure necessary improvements are constructed, the City will develop clear and objective on- and off-site improvement standards. On- and off-site improvements for which the City will provide new and/or additional standards for include, but are not limited to, street and sidewalk dimensions, and any other public improvements necessary for new development.

- Objective: Develop clear development standards for on- and off-site infrastructure development
- Timeframe: January 2025.
- Responsible Agency: Planning and Building Department with direction of the City Council and Planning Commission.
- Geographic Targeting: Citywide.

### 1.U Priority Development Area Designation

- The City will pursue a Priority Development Area (PDA) designation for land within Zone C and Zone D along Grand Avenue and City owned land within Moraga Canyon, areas where existing programs support increased density and use of surplus public land to increase production of lower income housing during the 6<sup>th</sup> Cycle. On June 20, 2023, Piedmont's City Council approved moving forward with the PDA nomination process. PDA designation will make Piedmont eligible for additional State funding to support affordable housing development in these areas and create new incentives for redevelopment to occur.
  - Objective: Support affordable housing development and other redevelopment through the PDA designation.
  - <u>Timeframe: Secure PDA designation by December 31, 2023 and seek State</u> <u>funding to support affordable housing development when OBAG 4 funding</u> <u>becomes available.</u>
  - Responsible Agency: Planning and Building Department
  - Geographic Targeting: This program focuses resources, possible future grant funding, and planning in two areas. The first area is Zone C and Zone D along Grand Avenue, and the second is City owned land in Moraga Canyon.

### **Goal 2: Housing Conservation**

#### Policies

**Policy 2.1: Encouraging Private Reinvestment.** Strongly encourage private property owner reinvestment in the City's housing stock.



Policy 2.2: Public Funds for Housing Maintenance. Support housing stock

maintenance and repair through government funding such as Community Development Block Grants when private funding is not available.

**Policy 2.3: Availability of Small, More Affordable Homes.** Encourage the creation of small homes within Piedmont's existing stock of homes and historic houses. Promote the affordability of smaller-sized homes.

**Policy 2.4: Code Enforcement.** Enforce local building codes to ensure that housing is safe and sanitary and to protect the character of Piedmont neighborhoods. Promptly investigate all reports of nuisances and require the abatement of such situations, as needed.

**Policy 2.5: Use of Original Materials.** Allow the use of original materials and methods of construction when alterations to homes are proposed unless a health or safety hazard would occur.

**Policy 2.6: Preservation of Multi-Family Housing.** Preserve existing multi-family rental housing, including non-conforming multi-family units in the single-family zone. Require the review of permits that would demolish a housing unit, including non-conforming units in the single-family zone.

**Policy 2.7: Home Occupations.** Continue to encourage Piedmont residents to maintain home offices as a means of making housing more affordable for persons who would otherwise need to rent office space outside the home.

**Policy 2.8: Conservation of Rental Housing Opportunities.** Conserve rental housing opportunities by monitoring and limiting the use of existing or potential rental properties, such as apartments, accessory dwelling units, and rooms in shared homes, for short-term stays.

#### Programs

#### 2.A CDBG Funding

The Alameda Urban County CDBG program provides funds to assist lower income households with home repair and maintenance projects. A limited amount of funds are provided to local cities, with disbursal to qualifying lower income households. The City of Piedmont has participated in this program in the past and will continue to participate in the future.

During the 2014 Housing Element update, it was observed that many Piedmont households are unaware of this program. If the City is successful in obtaining funds, a public information campaign should be initiated to solicit applications for grants/loans by Piedmont households, with an emphasis on extremely low-income households. This should include feature stories in the local news media as well as announcements on the City's website.

If sufficient funds are obtained to produce new affordable housing units, the City will work with non-profit developers to explore complementary measures to facilitate housing production, such as reduced permitting and environmental review costs. While there are no known properties in need of rehabilitation, the City has set a target of assisting 8 low-income households with home rehabilitation by the close of the planning period (January 31, 2031).

- Objective: Apply for Community Development Block Grant (CDBG) funds for housing maintenance and production and establish a process for informing the public that such funds are available. If such funds are received, a priority should be placed on their use to assist households with incomes less than 30 percent of area median income.
- Timeframe: Apply for Community Development Block Grant (CDBG) funds for housing maintenance and production on an annual basis; Ongoing public awareness campaign, if funds are received.
- Responsible Agency: Planning & Building Department/Finance Director.
- <u>Geographic Targeting: Citywide and properties owned by lower income households.</u>

### 2.B Availability of Small Homes

Small homes, due to a reduced square footage, may be more affordable than larger homes. Small homes serve a role in the City of Piedmont to promote housing opportunities for a variety of households including seniors, small families, and single person households. In conjunction with SB 9 (see Program 1.J), the City seeks to accommodate small homes on small lots. The City's existing supply of small homes is currently protected by:

- Floor area ratio and lot coverage requirements which limit the square footage and coverage of structures relative to lot size.
- Requirements to provide conforming off-street parking in the event that bedrooms are added (creating a disincentive to the expansion of two- and three-bedroom homes with one-car garages and limited driveway space).

• Design Review Guidelines which strive to maintain the scale and mass of existing homes (See also Program 4.M).

All of these provisions should be retained, with the design guidelines for new homes replaced with objective standards (see Program 4.M). In addition, the City is proposing Program 4.J to study feasibility of development on smaller lots, which would accommodate smaller homes, and Program 4.K to study feasibility of affordable small lot projects.

- Objective: Maintain zoning regulations that allow for small (less than 1,800 square feet) homes.
- Timeframe: Ongoing (see specific timeframes for other programs: 1.J, 4.J, 4.K, 4.M).
- Responsible Agency: Planning & Building Department with direction of City Council and Planning Commission.
- Geographic Targeting: Citywide.

### 2.C Use of Original Materials and Construction Methods

The City's design standards, plan checking, and building inspection processes currently allow the use of original materials and methods of construction when remodeling projects are proposed. These provisions can mean significant cost-savings for property owners, who might otherwise need to use more expensive materials. They also help support the City's Climate Action Plan objectives, including increased use of recycled building materials and fixtures. The City applies the State Historic Building Code to structures that qualify as "historic," including those properties listed in inventories of historic resources but not formally designated as historic. This Code allows the relaxation of certain UBC standards (such as staircase width) in order to preserve historic buildings.

- Objective: Maintain Planning and Building standards which allow the use of original materials and construction methods in home remodeling.
- Timeframe: Ongoing.
- Responsible Agency: Planning & Building Department.
- Geographic Targeting: Citywide.

### 2.D Condominium Conversions

The City's Subdivision Ordinance includes a "no net loss" provision for apartment conversions. Section 19.63(C) of the code states that any apartments converted to condominiums must be replaced in kind by an equivalent number of equivalently priced rental units. If the units currently rent for very low-, low-, or moderate-income rents, the replacement units must remain rent restricted for at least 55 years. This requirement reduces the likelihood of condo conversions in the City and protects the multi-family rental housing supply.

- Objective: Maintain the existing requirement that the removal of any multifamily rental apartment must be matched by the creation of a new rental apartment elsewhere in the City.
- Timeframe: Ongoing.
- Responsible Agency: Planning & Building Department.
- Geographic Targeting: Citywide and properties with multifamily development.

# **Goal 3: Affordable Housing Opportunities**

#### Policies

**Policy 3.1: Rent-Restricted Accessory Dwelling Units.** Encourage the creation of rent restricted accessory dwelling units for low and very low-income households through incentive-based programs such as increased height limits, additional number of ADUs, pre-approved plans, and more lenient lot coverage and floor area standards.



**Policy 3.2: Occupancy of Permitted Accessory Dwelling Units.** Encourage property owners with permitted accessory dwelling units to actively use these units as rental housing rather than leaving them vacant or using them for other purposes.

**Policy 3.3: Legalization of ADUs.** Allow for and offer incentives for owners of unintended and/or illegal accessory dwelling units to apply for permits to convert them into permitted unit(s).

**Policy 3.4: Accessory Dwelling Unit Building Regulations.** Maintain building code regulations which ensure the health and safety of accessory dwelling unit occupants and the occupants of the adjacent primary residence. Implement Building Code regulations intended to facilitate "tiny home" construction.

**Policy 3.5: Density Bonuses.** Consistent with State law, allow density bonuses (such as allowances for additional square footage or lot coverage) for housing projects which incorporate affordable or special needs housing units.

**Policy 3.7: Room Rentals.** Continue to allow the renting of rooms in private homes to provide housing opportunities for single people. Recognize the potential for rented rooms to meet the housing needs of single low-income, very low-income, and extremely low-income Piedmont residents.

**Policy 3.8: Inclusionary Housing**. Encourage the provision of affordable housing as part of market rate multi-family housing projects.

#### Programs

#### 3.A Affordable Accessory Dwelling Unit Public Information Campaign

This program would use a variety of media to inform the community about Piedmont's accessory dwelling unit program (Program 1.C, above, specifically targets underserved groups, as well). This includes maintaining and updating the dedicated page on the City's website informing residents of what accessory dwelling units are and why they are an essential part of the City's housing stock. The website describes the different types of accessory dwelling units in the City, the regulations that govern them, and the application process. Additionally, the City would continue to use FAQs, brochures, and other print media to explain the steps for applying for an accessory dwelling unit, with special attention given to the homeowner benefits of applying for a rent-restricted unit. The City's local access cable station (KCOM) should also be used to convey this information.

Further positive news coverage about accessory dwelling units could be generated through press releases and articles in local news outlets. This should include human interest stories about accessory dwelling unit owners and tenants in the City. Accessory dwelling unit occupants should be contacted by the City and invited to tell their stories to local reporters in a way that illustrates the "real world" benefits of having accessory dwelling units in the community. In addition, the City should establish a category in its annual design awards for outstanding accessory dwelling units.

- Objective: Initiate a public information and education campaign about accessory dwelling units, including definitions, regulations for their use, opportunities for their construction, and the various incentives offered by the City to create rent-restricted units. The campaign should add a "human interest" dimension by focusing on the stories of actual accessory dwelling unit owners and tenants in Piedmont.
- Timeframe: Complete campaign strategy and materials by 2024, ongoing advertising of materials in print and digital media.
- •\_\_\_Responsible Agency: Planning & Building Department.
- Geographic Targeting: While the campaign will be citywide, the City will target homeowners with property in Zones A and E.

#### 3.B Increase Number of Legal Accessory Dwelling Units

Work with owners of illegal and/or "unintended" accessory dwelling units to bring the unit into compliance with City standards, including single-family homes that have been reported by Alameda County as having two, on-site units despite City records indicating a single-family home. These are spaces that have the potential for conversion to accessory dwelling units based on their physical characteristics. Examples include pool houses with indoor cooking facilities; basements with kitchens, bathrooms, and separate entrances; and finished rooms over garages. City will monitor for indications that these spaces are being used for unauthorized short-term rentals (STR).

The City will contact owners of potential unintended ADUs with a letter informing them of the opportunity to apply for a legal market rate or rent-restricted accessory dwelling unit.

The City has set a target of converting at least 17 unintended accessory dwelling units into permitted accessory dwelling units during the planning period. These units are included in the totals shown in Table IV-1, as units preserved or conserved, and could include both market rate and rent-restricted units.

Efforts should also be made to contact the owners of suspected illegal accessory dwelling units, with a focus on legalizing these units as new rent-restricted units. The address data base of "suspected" accessory dwelling units is an important resource. The potentially illegal status of such units provides incentives to convert them into rent-restricted units. The City will work with the owners of such units in order to convert them into legal apartments, on the condition that they be rent-restricted to a low or very low-income household.

- Objective: Increase the ADU stock with legal, complying units by offering incentives and waivers for unintended and/or existing non-permitted ADUs.
- Timeframe: Initial contact of known unpermitted ADUs by December 2024, ongoing coordination.
- •\_\_\_Responsible Agency: Planning & Building Department.
- Geographic Targeting: Citywide and properties with unpermitted ADUs.

### 3.C Monitoring Accessory Dwelling Unit Missed Opportunities

As noted in Program 3.B the City intends to pursue additional housing opportunities in "unintended" and/or and illegal accessory dwelling units.

In addition, the City will also seek input from applicants who considered adding an accessory dwelling unit, but ultimately decided not to, and applicants who received approval for a unit but then decided not to build or rent it. Their perspectives would be informative and could lead to changes in the program which would encourage more households to participate.

- Objective: Increase the ADU stock and improve ADU policies and regulations through a better understanding of property owners that considered adding an ADU, but decided not to move forward.
- Timeframe: Ongoing
- Responsible Agency: Planning & Building Department, City Clerk, Building Official

• Geographic Targeting: All Zone A and Zone E zoning districts.

### 3.D Monitoring Additional Accessory Dwelling Unit Development Opportunities

While Program 3.C addresses improving ADU policies and regulations based on applicant feedback, Program 3.D focuses on lots which are conducive to accessory dwelling unit creation due to their large size, location, or ability to accommodate additions or new structures (such as down-sloping lots with built out lower levels). This includes vacant lots, lots in the Estate Zone, and large lots in Zone A. As development applications for new homes or major home additions are received on these properties, the City will advise applicants of the opportunity to add an accessory dwelling unit.

The City has set a target of accommodating 10 new accessory dwelling units in new homes or homes that are expanded with major additions during the planning period. These would generally be market-rate (rather than rent-restricted) accessory dwelling units.

- Objective: Monitor potential opportunities for accessory dwelling units with new home construction or as part of renovation or expansion of existing homes located on larger lots that are conducive to accessory dwelling unit creation.
- Timeframe: Identify all sites which meet threshold by 2024. Contact property owners by 2025. Ongoing advertisement of ADU opportunities as applications are submitted.
- Responsible Agency: Planning & Building Department.
- Geographic Targeting: Citywide.

#### 3.E Affordable Housing Fund

The City will create a Piedmont affordable housing fund to receive philanthropic donations, in-lieu fees, and other sources of funding. These funds could be used for affordable housing programs including a loan program for ADUs with Habitat for Humanity or other programs for other affordable housing types.

The affordable housing fund could be administered by a nonprofit affordable housing developer, such as Habitat for Humanity or other entity, to make low-interest loans (e.g., 4% interest rate) available to low or moderate-income property owners (e.g., up to approximately \$135,650 for a household of three people), with a focus on members of protected classes. Loans could be made available for the construction of new ADUs, Junior ADUs, and/or other small housing units with



Mabuhay Court in San Jose, CA is an affordable senior housing development by Bridge Housing. It houses 96 units with a density of 56 dwelling units per acre.

Source: https://bridgehousing.com/ occupancy restricted to very-low-income (31% to 50% AMI) and extremely-low-income (30% or less of AMI) residents for a minimum period of 15 years.

The City is targeting supporting approximately 10 new income-restricted ADUs, Junior ADUs, or other housing unit types during the planning period.

The Program could be extended to property owners with above moderate incomes with additional funding sources, such as fund-raising efforts, philanthropic contributions, or grant funding.

- Objective: Create Affordable Housing Fund for the construction of new ADUs and Junior ADUs and other affordable housing types with occupancy restricted to very-low-income (31% to 50% AMI) and extremely-low-income (30% or less of AMI) residents for a minimum period of 15 years.
- Timeframe: Meet with City Council by December 2023 to discuss potential risks and opportunities. Create affordable housing fund by July 2024.
- Responsible Agency: Planning & Building Department, with direction of City Council and Planning Commission.
- Geographic Targeting: Highest resource areas in Zone A and Zone E zoning districts.

#### 3.F Incentives for Rent-Restricted ADUs

Per State law (Gov. Code, § 65583, sub (c)(7)), the City is currently considering several measures to incentivize the production affordable ADUs, including ADUs that would be deed-restricted for a period of 10 years to lower income households. Consistent with the findings and recommendations from the City's SB2 grant program, and in order to incentivize ADUs, the City will:

- Provide architectural plans for ADUs and JADUs that are "pre-approved" for a planning permit, subject to deed restriction.
- Increase the allowed height of ADUs above that permitted under State law. This may include increasing the 18-foot height limit and/or measuring height to the average height of the highest roof surface to encourage sloped roof form (e.g. a gable or shed). This would enable two-story ADUs or second-story ADUs over a garage or living space in a primary residence in Piedmont's hillside setting (also see below).
- Allow a larger, 300-square-foot expansion of an existing accessory building.
  - Currently, conversion of an existing garage or other accessory structure into a JADU is currently limited to the existing square footage plus a maximum 150 square feet expansion to allow entry/exit from the unit.

With small existing structures this may severely limit the feasibility of a JADU.

- Allow three ADUs on a single-family property, under the following conditions:
  - One is a standard ADU,
  - One is a JADU, and
  - One ADU is rent restricted for a period of 10 years and only if one of the following are met:
    - An additional ADU greater than 500 square feet by right on properties that have an existing ADU, where the primary residence is at least 45 years old.
    - The developer of the additional ADU may take a 5% increase in permitted FAR for the purposes of building the additional ADU, meaning 60% for lots less than 5,000 square feet, 55% for lots between 5,000 and 10,000 square feet, and 50% for lots greater than 10,000 square feet.
    - The developer of the additional ADU may take a 5% increase in permitted structure coverage for the purposes of building the additional ADU, meaning 45% structure coverage in most cases.
    - The total number of dwelling units on each Zone A or Zone E property would be a maximum of four dwelling units.

Additionally, the City will continue to actively promote accessory dwelling unit construction in the 6<sup>th</sup> Cycle and expedite the review and approval of new ADUs. To the extent the City budget will allow, this will include keeping accessory dwelling unit application fees at less than one percent of construction costs as a way to encourage accessory dwelling unit production. The City of Piedmont is targeting 20 new, income-restricted ADUs and/or Junior ADUs (JADUs) during the planning period.

- Objective: Consider amendments to the zoning regulations and procedures that create new incentives for rent and occupant income-restricted ADUs and streamline the review of all ADUs and JADUs.
- Timeframe: Amend ADU ordinance to increase by January 2026.
- Responsible Agency: Planning & Building Department with direction of the City Council and Planning Commission.
- Geographic Targeting: Highest resource areas in Zone A and Zone E.

### 3.G Inclusionary Housing

Inclusionary housing is generally a program that requires provision of affordable housing on-site or off-site, or payment of an affordable housing in-lieu fee, as part of an otherwise market-rate housing development. The City will evaluate the potential to establish inclusionary housing requirements for new multi-family housing development, which would require affordable housing development. The City should also consider alternatives, such as land dedication and/or payment of an in lieu fee, with the fee adequately calibrated to be equivalent to the cost of constructing an affordable unit.

- Objective: Provide additional affordable housing opportunities equally distributed and integrated with market-rate developments.
- Timeframe: Issue RFP to hire consultant to evaluate inclusionary options by December 2023. Finalize recommendations by December 2024. Adopt requirements April 2025, if applicable and recommended by the analysis.
- Responsible Agency: Planning & Building Department with direction of the City Council and Planning Commission.
- Geographic Targeting: Sites for multifamily and mixed-use development in Zone C and Zone D zoning districts.

#### 3.H Monitor ADU Occupancy/Affordability

The City will monitor the occupancy and affordability of ADUs using its list of all permitted ADUs and any known unpermitted ADUs to determine whether they are occupied as an independent dwelling unit, and if so, at what income level is it rented. The City will conduct a survey to gather this information and will inform property owners of ADUs contacted through the survey of local incentives for affordable ADUs, as outlined in Program 3.F. Moreover, the City will again monitor the affordability of ADUs midway through the planning period, by January 2027, to assess whether ADU assumptions regarding production are being realized, and make necessary changes to meet its ADU goals if they are not being met at that time.

- Objective: Issue survey to property owners of permitted and known unpermitted ADUs to determine occupancy/affordability of existing ADU stock, and based on the results of the survey, adjust city programs accordingly to ensure adequate capacity for the City's sites inventory
- Timeframe: Issue survey to relevant property owners by April 2024 and again, no later than April 2027.
- Responsible Agency: Planning & Building Department with direction of the City Council and Planning Commission.
- Geographic Targeting: Citywide.

# **Goal 4: Elimination of Housing Constraints**

#### Policies

**Policy 4.1: Communicating Planning and Building Information.** Encourage public understanding of the planning and building processes in Piedmont to facilitate permit processing and reduce project costs and delays.



**Policy 4.2: Planning and Building Standards.** Ensure that planning and building standards, development review procedures, and fees do not form a constraint to the development, conservation, and rehabilitation of housing, or add unnecessarily to the cost of building or improving housing.

**Policy 4.3: Expeditious Permitting.** Promote the expeditious processing and approval of residential projects that are consistent with the General Plan, the Zoning Ordinance, and Objective Design Standards and Design Guidelines (for projects that do not add a new housing unit).

**Policy 4.4: Updating Standards and Codes.** Maintain updated codes and standards for residential development to reflect changes in State and federal law, new technology, and market trends.

**Policy 4.5: Code Flexibility.** Allow certain development standards to be relaxed to accommodate affordable housing, where there is no threat to the health, safety, and welfare of the City or potential for adverse impacts on the surrounding neighborhood.

**Policy 4.6: Housing Coordinator.** Designate the Planning & Building Director as the City's Housing Coordinator.

**Policy 4.7: Infrastructure Maintenance.** Support the regular maintenance of infrastructure, including water, sewer, drainage, streets, and sidewalks, so that these facilities are available when new housing is proposed.

**Policy 4.8: Infrastructure Prioritization for Lower Income Housing.** Consistent with Government Code §65589.7, prioritize water and sewer services to lower income housing developments to help meet Piedmont's share of the regional share of lower-income housing units. Work with East Bay Municipal Utility District (EBMUD) water service.

**Policy 4.9: Housing Finance Programs.** Participate in appropriate County programs which address financial constraints for first-time homebuyers, including down payment assistance, silent second mortgages, Mortgage Credit Certificates, and Mortgage Revenue Bonds.

### Programs

#### 4.A Media Strategy

Several pamphlets and printed handouts have been prepared to explain Piedmont's planning and permitting requirements. Over time, the City has improved and updated

these materials to make them more readable and incorporate contemporary graphic design conventions. The City's website also continues to expand and improve. In recent years, especially during the COVID-19 pandemic, the website and email bulletins have become a more important information resource and have overtaken printed pamphlets as the preferred means of obtaining information by most customers. Many application materials are now downloadable from the City's website. Continued efforts should be made to improve the content and usability of information on the Planning homepage, and to use the web to assist residents and reduce the wait for permits. New tools such as YouTube video tutorials will be considered to inform applicants of permitting procedures and requirements.

- Objective: Prepare and update printed brochures and web-based materials which inform residents about the planning and building processes in Piedmont.
- Timeframe:
  - Update all printed brochures with the most recent information as of Housing Element adoption by December 2023.
  - o Upload materials to the website by December 2023.
  - Update materials as new processes, standards, or guidelines are adopted is ongoing.
- •\_\_\_Responsible Agency: Planning & Building Department.
- Geographic Targeting: Citywide.

#### 4.B Home Improvement Workshops

In the past, the City Planning Commission has held sessions on topics such as window replacement and upper story additions. Additional Planning Commission sessions on Bay-friendly landscaping, solar panel installation, energy conservation, and other home improvements would be helpful and could ultimately make home maintenance and improvement projects more affordable for Piedmont households. Such workshops should be aired on KCOM (local access cable) to reach as broad an audience as possible. The City has set a target of providing at least two workshops during the planning period.

- Objective: Conduct City-sponsored meetings, programs, and workshops which inform residents on home improvement and maintenance practices in Piedmont.
- Timeframe: Seminars held in 2023 and 2024.
- Responsible Agency: Planning & Building Department.
- Geographic Targeting: Citywide, including contractors working in Piedmont.

#### 4.C Building Code Updates and Ongoing Enforcement

As updates to the California Building Code of Regulations are published, the City should amend Chapter 8 of the City Code (the Building, Construction and Fire Prevention Code). Amendments reflecting local concerns may also be made, as needed. Particular attention should be given to standards which would encourage creation of accessory dwelling units in the City. There may be instances where exceptions to the Code could be considered (for instance, lower ceiling heights or the design of existing staircases) to make it easier for property owners to convert unintended units/space into rental properties.

- Objective: Continue to implement the California Building Code of Regulations, as locally amended. Update or amend the codes as State requirements change, and as conditions in Piedmont warrant.
- Timeframe: Ongoing.
- Responsible Agency: Planning & Building Department with direction of the City Council and Planning Commission.
- Geographic Targeting: Citywide.

#### 4.D Fee Review

Fees should be reviewed annually to ensure that they cover operating costs only. Planning and building fees are not used to subsidize other City departments and services. The City should continue efforts to use a "sliding scale" for planning and building fees based on project value to reduce the cost burden on applicants for minor home improvements. Fees should also be structured to provide incentives for rent-restricted accessory dwelling units and other projects which provide opportunities for lower income households.

- Objective: Review all planning and building fees annually to be sure that they cover required costs but are not more than is necessary to provide the required City services
- Timeframe: Ongoing.
- Responsible Agency: Finance Director, Planning & Building Director.
- Geographic Targeting: Citywide.

#### 4.E **Temporary Staff Additions**

As a small city, Piedmont is susceptible to fluctuations in the volume of planning and building applications. With only one building inspector, one plan checker, and a small planning staff, processing of all applications at the same speed throughout the year can be a challenge. Vacation schedules, staff absences, and staff turnover add to this challenge. Because the City is committed to customer service in its Planning and Building functions, contract staff may be hired to provide building inspection, plan checking, and

planning services during peak periods or prolonged staff absences. This will continue in the future.

- Objective: Add contract staff as needed to ensure prompt processing of all applications.
- Timeframe: Ongoing.
- Responsible Agency: Planning & Building Director.
- Geographic Targeting: Citywide.

#### 4.F Capital Improvement Plan (CIP) Updates

The CIP update provides assurance that City-maintained facilities such as streets, sidewalks, and storm drains are kept in excellent condition, thereby avoiding deferred maintenance expenses for Piedmont residents. The City has created a CIP Committee to provide citizen input in this process. At least once a year, the CIP Committee should be briefed on the Piedmont General Plan, including the Housing Element, and the requirement that CIP decisions be consistent with Plan policies and priorities. Funding for the maintenance and replacement of City facilities also occurs through the Facilities Maintenance Fund. The Fund was established per City Council directive in FY 2007-08. It identifies annual maintenance needs for all buildings owned by the City as well as parks and recreational facilities. <u>Also see Program 4.W regarding the prioritization of CIP funding.</u>

- Objective: Update the Capital Improvements Plan (CIP) and Facilities Maintenance Fund to ensure that municipal systems are kept in good condition and that funding decisions are consistent the General Plan, including the Housing Element.
- Timeframe: Update the Capital Improvements Plan (CIP) and Facilities Maintenance Fund each fiscal year. Brief the CIP Committee on the General Plan, including the Housing Element and the requirement that CIP decisions be consistent with General Plan policies and priorities each fiscal year.
- •\_\_\_Responsible Agency: Public Works Director.
- Geographic Targeting: See Program 4.W.

#### 4.G Monitoring the Effects of Clarify the City Charter through Outreach to Residents

In the 5th Cycle Housing Element, Piedmont's rent-restricted accessory dwelling unit program was successful in accommodating and achieving the City's share of the regional housing need, including producing housing for very low income households. However, given the substantial increase in the City's fair share of housing in the 6th Cycle, and other new State laws, the City will need to expand residential opportunities. <u>There are misconceptions regarding the City Charter that can negatively affect the City's</u> <u>efforts to promote housing in Piedmont.</u> It is important to note that neither the City Charter nor the City Code contains any restrictions on the authority of the Council to modify permitted and conditional uses within a zone. Additionally, the language in the Charter and the City Code do not preclude the Council from <u>modifying zoning regulations such as</u> changing the densities <u>or uses</u> allowed within each zone. <u>The City has undertaken prior</u> modifications and updates to Title 17 (Zoning) without requiring a city vote, including the modification to Zone D standards and to allow mixed-use in Zone D.

In about 1961, the City of Piedmont Charter was amended to require a vote of the electorate to change the zoning boundaries, including changing zoning of land, from one <u>zone</u> to another. Section 9.02 of the City's Charter provides that [t]he<u>the</u> Council may classify and reclassify the zones established, but no existing zones shall be reduced or enlarged with respect to size or area, and no zones shall be reclassified, without submitting the question to a vote at a general or special election.

<u>The City Attorney's office issued a legal interpretation of the City Charter available to the public to clarify any misconceptions, including the following:</u>

Section 9.02 does not apply to changes within existing zoning districts like those called for in Zone A, Zone B, Zone C, and Zone D in the 6<sup>th</sup> Cycle Housing Element. In fact, Section 17.02.010.C of the City Code <u>(amended in 2017) makes make</u> it clear that "reclassify" as used in the City Charter means changing a property from one zone to another. The Code provides: "the prohibition not to reduce, enlarge, or reclassify a zone without a vote is understood to mean the city may not change the zone boundaries, or change (reclassify) a property from one zone to another." Moreover, the legislative history demonstrates that "reclassification" or "reclassify" has always referred to changing property from one zone to another.

The City Council may modify the permitted or conditional uses or densities within an established zone without submitting the question to a vote at a general or special election or amending the City Charter. In the 6<sup>th</sup> Cycle Housing Element, the City of Piedmont commits to programs to change zoning regulations to increase residential densities and modify land uses across and within existing zoning districts by more than 400 percent increased development potential.

This Housing Element proposes allowing religious institution affiliated housing in Zone A (Program 1.D), increasing the density for multi-family housing in Zone B (Program 1.F), increasing density in Zone C (Program 1.G), and increasing density for multi-family housing in the commercial zone (Zone D), and creating new incentives for multi-family uses (Program 1.H), all without amending the Charter. This program supplements other programs by monitoring, annually evaluating, and reporting on the effects of the City Charter on: (a) the cost and supply of housing, particularly multi-family housing and (b)

the effectiveness of City strategies to mitigate related impacts of the Charter. or requiring a vote of the public.

City Planning & Building Department staff will continue to track annual housing production and permit activity as they have in the past, will prepare annual reports to the Council evaluating housing and building permitting trends, and the effects of the Charter, as described above. These reports will specifically evaluate the Charter for impacts on multifamily housing production and costs, based on various criteria such as:

- Any failure of a citywide ballot measure associated with a proposed Zoning Map change to multi-family housing.
- A multi-family development proposal which has been endorsed or approved by the Planning Commission or City Council but does not proceed because a citywide ballot measure to change the zoning would be required.
- Conclusions of research done by a third-party finding that the City Charter constrains the ability to do multi-family housing.
- Lack of multi-family development proposals.
- Input from the development community, including non-profits, property ewners, stakeholders and advocates on behalf of lower-income households such as the Non-Profit Housing Association of Northern California (NPH), EBHO and the League of Women Voters.

Based on the outcomes of the evaluation, the City will implement program and zoning changes within 12 months including, if necessary, a Charter amendment or other appropriate remedies not requiring voter approval. These remedies could include streamlining multi-family permit procedures and identifying and designating, additional sites for multi-family development within 12 months.

Objective: Monitor, evaluate, and report on the effects of the City Charter on:

 (a) the cost and supply of housing, particularly multi-family housing and (b) the effectiveness of City strategies to mitigate related impacts of the Charter. Adopt strategies to address and mitigate identified constraints.

This program expands upon other previously issued statements and interpretations by clarifying what the Charter does and does not do (as described above) through outreach to Piedmont residents in order to dispel misconceptions. As identified in Section 4 of Appendix F, a contributing factor to fair housing in Piedmont is community opposition to housing and pro-housing programs; in some cases, this community opposition may be based on misunderstandings of current laws regarding zoning and land use regulations, including the City Charter. This program would address these misunderstandings through local outreach and education.

- Timeframe: Review the effects of the Charter annually each March to April, if constraints are identified, begin Charter modifications within 12 months.
- Objective: Combat misconceptions by proactively educating and informing the public regarding City processes and clarifying the legal interpretation of City Charter Section 9.02.
- Timeframe: Conduct two town hall meetings: One at the time of Zoning Code updates described in programs (1.D, 1.F, 1.G, 1.H) estimated in January 2024 and one at the time of Specific Plan adoption (Program 1.L), estimated in 2025.
- Responsible Agency: Planning & Building Department with direction of City Council and Planning Commission.
- <u>Geographic Targeting: Citywide.</u>

# 4.H Consider Modifying Charter Regarding Zoning Amendments<u>Reform the Municipal</u> Code to Clarify the Charter

The City will reform the Municipal Code to clarify the interpretation of the Charter with respect to zoning, the interpretation of which is described in greater detail above in Program 4.G.

- Objective: Facilitate housing development by annually examining the potential benefits and viability of a charter amendment authorizing the Piedment-Reform the Municipal Code to clarify that the City Council to make the necessaryCharter does not preclude zoning reclassifications and boundary changes.amendments and does not impede the production of housing.
- <u>Timeframe: Annually in March or April in coordination with the Housing</u>
   <u>Element Annual Progress Report</u>Concurrent with other Zoning Amendments,
   <u>but no later than end of 2024.</u>
- Responsible Agency: Planning & Building Department and City Attorney with direction of the City Council and Planning Commission.
- Geographic Targeting: All zoning districts, citywide.

The City will hold an annual review of Section 9.02 of its charter to determine if it should seek to eliminate the requirement that the reclassification of zones and/or reduction or enlargement of size or area of zones be subject to a majority vote at a general or special election, as this presents a potential constraint to the production of housing (see Program 4.G above regarding the City's ability to make zoning text amendments without an election).

- Objective: Facilitate housing development by annually examining the potential benefits and viability of a charter amendment authorizing the Piedmont City Council to make the necessary zoning reclassifications and boundary changes.
- Timeframe: Annually in March or April in coordination with the Housing Element Annual Progress Report.
- Responsible Agency: Planning & Building Department and City Attorney with direction of the City Council and Planning Commission.

## 4.1 Health and Safety Code 17021.5 Compliance

The California Legislature has established that cities must allow the development of employee housing commensurate with local needs. State Health and Safety Code (Section 17021.5) requires that cities treat employee housing for six or fewer employees as single-family residential uses and allowed by right in residential zones which allow single-family uses. Employee housing may not be defined as "a boarding house, rooming house, hotel, (or) dormitory."

The City does not currently allow employee housing (also called farmworker housing) in any zoning districts. The 5<sup>th</sup> Cycle Housing Element Update included Program 4.I (Health and Safety Code 17021.5 Compliance; program number modified to reflect current numbering) to amend the City Code to ensure compliance with the employee housing provisions of California Health and Safety Code §17021.5. This program was not yet completed.

- Objective: Amend the City Code to ensure compliance with the employee housing provisions of California Health and Safety Code 17021.5.
- Timeframe: By March 2024.
- •\_\_\_Responsible Agency: Planning & Building Department.
- Geographic Targeting: Citywide.

## 4.J Small Lot Housing Study

As discussed in Program 2.B, the City's existing supply of small homes is currently protected by limitations on the square footage and coverage of structures and parking requirements. However, to further facilitate development of smaller homes, the City will study and develop standards for small lot/infill projects to facilitate small home projects. The City should study measures that other cities are taking to retain smaller homes and determine if any of these measures might be transferable to Piedmont. One concept to be explored is to include a category in the City's annual design awards program for outstanding small homes and accessory dwelling units. This program is not necessary for meeting the City's RHNA, but illustrates the City's good-faith efforts to produce additional housing.

- Objective: Explore other incentives to protect small homes, including design awards for exemplary small home improvement projects.
- Timeframe: Complete small lot/infill study by December 2025. Present results and any recommendations of the study to Council in Q1 2026 for direction to pursue zoning amendments or other recommendations.
- •\_\_\_Responsible Agency: Planning & Building Department.
- Geographic Targeting: Citywide.

# 4.K Small Lot Affordable Housing Study

The City should seek funding to conduct a study to better understand viability of affordable housing development on small lots, or develop a program to help facilitate the consolidation of land to realize the potential of smaller building sites in this area. The study would analyze viability of small site and small project (e.g. <10 unit) affordable development projects. This program is not necessary for meeting the City's RHNA, but illustrates the City's good-faith efforts to produce additional housing.

- Objective: Understand the viability of affordable housing on smaller, infill lots.
- Timeframe: Monitor grant funding opportunities through March 2024. If no funding becomes available, present status of program to Council =in March 2024 for direction.
- •\_\_\_Responsible Agency: Planning & Building Department.
- Geographic Targeting: Citywide.

## 4.L Allow Parking Reductions for Multi-Family, Mixed-Use, and Affordable Projects

The City should allow parking reductions for certain multi-family, mixed-use, and affordable projects in order to reduce constraints that may adversely affect multi-family project feasibility. Priority reductions shall be granted for projects with affordable housing. Parking reductions should be coupled with programs to prevent overflow parking or other impacts on city mobility and emergency vehicle access, such as centralized structured parking, regulated on-street parking, residential parking permits, transportation demand management, red curb parking restrictions on narrow or marginal streets, or other strategies.

- Objective: Reduce constraints to multi-family housing development and amend the Zoning Ordinance to reduce parking for multi-family, mixed-use, and affordable housing projects.
- Timeframe: Amend the Zoning Ordinance by March 2024.
- •\_\_\_Responsible Agency: Planning & Building Department
- Geographic Targeting: Zone C and Zone D

# 4.M Facilitate Multi-Family and Residential Mixed-Use Projects by Right Subject to Objective Standards

Consistent with State law, including SB 35 and SB 330, the City will adopt objective design standards for multi-family and residential mixed-use projects. The purpose of these standards is to expedite the approval and development process for such projects and support the City in meeting its housing goals.

The City is currently undergoing a study to develop recommendations for objective design standards for multi-family and residential mixed-use projects in Zone C and Zone D, with the intent of increasing density and development potential, reducing level of review and

allowing multi-family and residential mixeduse by right, subject to the objective standards. Updates are planned in two phases, first, to amend the Piedmont Design Guidelines, and second, to amend the City Code. Recommendations include upper story step-backs, articulation requirements, regulation of building placement, standards for frontage design, and standards for architectural elements. Code amendments SB35 development for will include consideration of relaxation of street yard setback, coverage, and height standards, as well as new provisions for required



G Square Living is a market-rate, mixed-use development in San Rafael, CA. It has 10 units with a density of 59 dwelling units per acre.

Source: https://gsquare.today/

private and shared open space and transportation demand management standards. The City has a target of 50 multi-family housing units facilitated by program 4.M, during the planning period.

- Objective: Adopt objective design standards for multi-family and residential mixed-use projects and amend required findings for approval to eliminate subjectivity consistent with State law.
- Timeframe: Adopt first phase of standards by July2023. Complete second phase City Code amendments by end of 2023.
   Responsible Agency: Planning & Building Department.
- Geographic Targeting: Zone C and Zone D zoning districts, as well as on City
   owned land in Moraga Canyon within Zone B.

# 4.N Allow Transitional and Supportive Housing by Right in Zones that Allow Residential Uses

Consistent with AB 2162 and other State law provisions, the City will amend the Zoning Ordinance to permit transitional and supportive housing uses by-right in all zones which allow residential uses, subject to the same standards of similar dwellings. Currently, transitional and supportive housing are only allowed by right in Zone B (Public Facilities; see Piedmont City Code Section 17.22.020(F)). All other zones in the City allow for residential uses (i.e., Zone A, C, D, and E). The City will amend its Zoning Ordinance to permit permanent supportive housing without discretionary action in zones allowing multifamily and mixed-use development and comply with Government Code Section 65651.

- Objective: Amend the Zoning Ordinance to facilitate transitional and supportive housing throughout the planning period as described in the program above
- Timeframe: Amend the Zoning Ordinance by March 2024.
- Responsible Agency: Planning & Building Department with direction of the City Council and Planning Commission.
- Geographic Targeting: All zoning districts, citywide.

# 4.0 Allow Low Barrier Navigation Centers by Right in Zones that Allow Residential Uses

The City's Zoning Ordinance does not specifically address Low Barrier Navigation Centers pursuant to AB 101 (Government Code §65660 et seq.). Low Barrier Navigation Centers are Housing First, low-barrier, service-enriched shelters focused on moving people into permanent housing that provides temporary living facilities, while case managers connect individuals experiencing homelessness to income benefits, health services, shelter, and housing. Low Barrier Navigation Centers must be allowed by-right in all residential zones, areas zoned for mixed-uses, and non-residential zones permitting multi-family uses. Therefore, the City must amend the Zoning Ordinance to allow Low Barrier Navigation Centers in all zones that allow residential and mixed-use, consistent with AB 101 (Government Code §65660 et seq.).

- Objective: Amend the Zoning Ordinance to facilitate low barrier navigation centers throughout the planning period.
- Timeframe: Amend the Zoning Ordinance by March 2024.
- Responsible Agency: Planning & Building Department with direction of the City Council and Planning Commission.
- Geographic Targeting: All zoning districts, citywide.

#### 4.P Residential Care Facilities

State law requires local governments to treat licensed residential care facilities (sometimes called group homes) with six or fewer residents as a residential use and subject to the same development standards as a single-family dwelling. Furthermore, no conditional use permit, zoning variance, or other zoning clearance shall be required of a residential facility that serves six or fewer persons that is not required of a family dwelling of the same type in the same zone. The residents and operators of a residential care facility shall be considered a family for the purposes of any law or zoning ordinance that relates to the residential use of property. However, "six or fewer persons" does not include the operator, operator's family, or persons employed as staff. These facilities are licensed and regulated by the State of California.

The City does not define or allow residential care facilities in the Zoning Ordinance. To comply with State law, the City adds this Program to amend the Zoning Ordinance to permit residential care facilities for six or fewer persons by right in all zones which allow residential uses.

Additionally, recognizing that larger facilities provide necessary supportive environments for a variety of households, the City will amend the Zoning ordinance to allow unlicensed facilities of <u>Zeven</u> or more persons in all zones which allow residential uses similar to other residential uses in the zone, subject to specific objective design standards and appropriate findings. The City will amend the Zoning Ordinance to establish conditional use permit findings for licensed residential care facilities for seven or more persons, and allow subject to a conditional use permit in Zone B and Zone D.

- Objective: Amend the Zoning Ordinance to define and allow residential care facilities consistent with State law and HCD guidance for care facilities for both up to six persons and for seven or more persons.
- Timeframe: Amend the Zoning Ordinance by March 2024.
- Responsible Agency: Planning & Building Department with direction of the City Council and Planning Commission.
- Geographic Targeting: All zoning districts, citywide.

# 4.Q Parking Reductions for Persons with Disabilities, Seniors, and Other Housing Types

Persons with disabilities normally have certain housing needs that include accessibility of dwelling units, access to transportation, employment, and commercial services; and alternative living arrangements that include on-site or nearby supportive services. The Lanterman Developmental Disabilities Services Act of the California Welfare and Institutions Code (§5115 and §5116) declares that mentally and physically disabled

persons are entitled to live in normal residential surroundings. This classification includes facilities that are licensed by the State of California to provide permanent living accommodations and 24-hour primarily nonmedical care and supervision for persons in need of personal services, supervision, protection, or assistance for sustaining the activities of daily living. It also includes hospices, nursing homes, convalescent facilities, and group homes for minors, persons with disabilities, and people in recovery from alcohol or drug addictions.



Hillcrest Gardens in Daly City, CA is an affordable senior housing development with 40 units. It has a density of 100 dwelling units per acre.

Source: https://www.vmwp.com/

The City ensures that new housing developments comply with California building standards (Title 24 of the California Code of Regulations and the Americans with Disabilities Act (ADA)) and federal requirements for accessibility. The City's definition of family includes unrelated individuals living as a single unit and does not unnecessarily constrain living configurations conducive to persons with disabilities. However, the Zoning Ordinance does not define or contain regulations for the provision of housing types designed for persons with disabilities. Also, as noted above, there are no parking reductions for housing types for persons with disabilities; neither are there parking reductions for senior or other housing types. As such, this program recommends amending the Zoning Ordinance to include parking reductions or waivers for housing for persons with disabilities, seniors, and other housing types which may not require the standard number of spaces.

- Objective: Allow parking reductions or waivers for housing for persons with disabilities, seniors, and other housing types to reduce development constraints.
- Timeframe: Amend the Zoning Ordinance by March 2024.
- Responsible Agency: Planning & Building Department with direction of the City Council and Planning Commission.
- Geographic Targeting: All zoning districts, citywide.

#### 4.R **Permit Streamlining**

California Senate Bill 35 ("SB 35"), codified at Government Code Section 65913.41, became effective January 1, 2018. The intent of SB 35 is to expedite and facilitate construction of affordable housing. SB 35 requires cities and counties that have not made sufficient progress toward meeting their affordable housing to streamline the review and approval of certain qualifying affordable housing projects through a ministerial process.

The City of Piedmont complies with State requirements of SB 35 as part of project review when projects are proposed.

However, the City proposes to adopt local procedures consistent with SB 35. The City will develop an application form, checklist, and written policy and/or project approval guidelines to specify the SB 35 streamlining approval process and requirements for eligible projects as set forth under Government Code §65913.4 and the HCD Updated Streamlined Ministerial Approval Process Guidelines.

- Objective: Permit streamlining consistent with SB 35.
- Timeframe: Develop department application form, handouts, and checklists and provide on City's website by March 2024.
- Responsible Agency: Planning & Building Department with direction of the City Council and Planning Commission.
- Geographic Targeting: Zone C and Zone D, as well as City owned land in Moraga Canyon in Zone B.

# 4.S Prioritize Sewer Hookups for Residential Development for Lower-Income Housing

Consistent with Government Code Section 65589.7, the City will adopt written policies and procedures that grant a priority for sewer hookups to developments that help meet Piedmont's share of the regional need for lower-income housing. Government Code §65589.7 also requires adopted Housing Elements to be immediately delivered to all public agencies or private entities that provide water or sewer services for industrial and municipal uses, including residential. The City will provide the adopted Housing Element to EBMUD immediately upon adoption.

- Objective: Grant a priority for sewer hookups to developments that help meet Piedmont's share of the regional need for lower-income housing.
- Timeframe: August 2024.
- •\_\_\_Responsible Agency: Planning and Building Department/Public Works Department.
- Geographic Targeting: All zoning districts, citywide.

# 4.T Establish Standards for Emergency Shelters

Consistent with SB 2 and Government Code Section 65583(a)(4), the City will amend the Zoning Ordinance to establish objective standards for emergency shelters including the maximum number of beds, parking requirements for shelter staff, provision of onsite management, length of stay, and security as allowed by SB 2. In addition, as part of its efforts to establish objective design standards for emergency shelters and to reduce

constraints as identified in Appendix C, the City will eliminate the need for design review for emergency shelters that conform to the standards.

- Objective: Develop objective standards for Emergency shelters.
- Timeframe: Amend the Zoning Ordinance by March 2024.
- Responsible Agency: Planning and Building Department with direction of the City Council and Planning Commission
- Geographic Targeting: All zoning districts, citywide.

# 4.U Amend Conditional Use Permit Findings

To eliminate a potential governmental constraint, the City of Piedmont proposes new program 4.U, Amend Conditional Use Permit findings. In implementing program 4.U, the City will develop a conditional use permit process that complies with State law and distinguishes between required findings for commercial uses and required findings for residential uses. The new conditional use permit findings for residential uses will no longer require a finding that "The use is primarily intended to serve Piedmont residents (rather than the larger region)".

- Objective: Develop revised conditional use permit process and findings.
- Timeframe: Implement Zoning amendments within 3 years of the Housing Element rezoning deadline (by January 2026).
- Responsible Agency: Planning and Building Department with direction of the City Council and Planning Commission.
- Geographic Targeting: All zoning districts, citywide.

# 4.V Allow Emergency Shelters As Accessory Uses to Religious Facilities in Zone A

To facilitate the development of emergency shelters, the City will amend its Zoning Ordinance to allow emergency shelters by right as an accessory use to religious facilities.

- Objective: Facilitate the development of emergency shelters at religious facilities in Zone A.
- Timeframe: Implement Zoning amendments within 3 years of the Housing Element rezoning deadline (by January 2026).
- Responsible Agency: Planning and Building Department with direction of the City Council and Planning Commission.
- Geographic Targeting: All religious institution property in Piedmont (Zone A).

# 4.W Place-Base Improvement Priority Program

The City will continue to implement a variety of place-based improvement programs which target planning, implementation, and allocation of CIP funding to areas based on observed and identified need, including areas with brownfield contamination such as gas stations, marginal ADA access (sidewalks and curb ramps that are missing or in disrepair), or in need of specific mobility, roadways, and/or sewer systems improvements.

<u>The City will target improvements in Piedmont that could expand housing choices for lower</u> income people (including people with disabilities), increase housing development opportunities, address community concerns regarding access, and target investment in areas that could be impacted by failing infrastructure, such as a future sewer system. Areas that will benefit from these programs include areas identified for future lower income housing in the sites inventory, such as Park Boulevard, Grand Avenue, and Moraga Canyon. This program will help direct the CIP funding described in Program 4.F.

- Objective: Prioritize infrastructure funding using a place-based and equitybased framework.
- Timeframe: Prioritize CIP annually.
- <u>Responsible Agency: Public Works Department in concert with Planning and</u>
   <u>Building Department.</u>
- <u>Geographic Targeting: Park Boulevard, Grand Avenue, and Moraga Canyon.</u> <u>See Program 4.F.</u>

# **Goal 5: Special Needs Populations**

# Policies

**Policy 5.1: Retrofits for Diminished Mobility of Piedmont Residents.** Ensure that planning and building regulations accommodate the retrofitting of homes to meet the needs of aging or disabled residents.



**Policy 5.2: Accessory Dwelling Units, Shared Housing, and Seniors.** Encourage accessory dwelling units and shared housing as strategies to help seniors age in place. Accessory dwelling units and shared housing can provide sources of additional income for senior homeowners, housing for seniors wishing to move to Piedmont, and housing resources for seniors seeking to downsize but remain in Piedmont.

**Policy 5.3: Reasonable Accommodation.** Continue to provide reasonable accommodation for people with disabilities, including developmental disabilities, in the City's rules, policies, practices and procedures related to zoning, permit processing, and building codes.

**Policy 5.4: Extremely Low-Income Residents.** Strive to meet the needs of extremely lowincome Piedmont community members, including single parents, seniors on fixed incomes, and persons in financial crisis or at risk of losing their homes.

**Policy 5.5: Regional Approaches to Homelessness.** Actively cooperate with and participate in regional discussions and programs addressing homelessness and the need for emergency shelter and supportive housing in the East Bay.

**Policy 5.6: Foreclosure.** Support State, regional, and countywide initiatives to reduce the risk of foreclosure and to assist those facing foreclosure.

**Policy 5.7: Persons with Disabilities.** Address the unique housing needs of Piedmont community members with disabilities, including those with developmental disabilities.

# Programs

# 5.A Shared Housing Publicity and Media Initiative

Piedmont City Code Section 17.40.020 authorizes homeowners to rent a room or multiple rooms to a tenant (under a single lease). The City continues to inform residents of the regulations for renting rooms. However, there are no handouts or FAQs (frequently asked questions) available to this effect, at this time.

Home sharing can enable a live-in caregiver, or simply provide for added security and assistance for a senior householder. It also provides potential affordable housing opportunities for very low- and extremely low-income households. Programs such as those named in 5.B, below, can help place housemates with Piedmont homeowners.

A public information campaign, including web-based information and news articles, is recommended to encourage additional room rentals during the planning period. The target audience for such a campaign would be persons living alone in large single-family homes.

- Objective: Increase awareness of Piedmont's shared housing regulations and encourage households to participate in the program.
- Timeframe: Initiate in 2022 and ongoing.
- •\_\_\_Responsible Agency: Planning & Building Department.
- Geographic Targeting: Citywide.

## 5.B Shared Housing Matching Services

Some of Piedmont's "empty nesters" or other residents who have surplus space in their homes may wish to rent that space in return for income or care, but they may be reluctant to rent to strangers. The non-profit Eden Council for Hope and Opportunity (ECHO Housing), which serves residents throughout Alameda County, operates a shared housing

program, which could potentially benefit these residents. Organizations, such as Roomily and Covia Home Match, provide similar programs. These programs match persons needing housing with homeowners who have available space. Shared housing programs can also provide a resource for low-income households, including families and seniors. The ECHO program includes counseling on shared living, supportive services, referrals, and educational workshops on home sharing.

To help increase awareness of home sharing options, the City of Piedmont will issue a request for proposals (RFP) to partner with an organization to provide shared housing matching services (such as counseling, referrals, educational workshops, and supportive services) in Piedmont. Any shared housing program in Piedmont should be designed to include extremely low-income families, as well as empty nesters and other seniors. In addition, the City will amend its zoning ordinance to relax the limits on the number of home sharing leases allowed per single-family residence to further promote affordable housing.

- Objective: Issue an RFP to partner with an organization to provide shared housing matching services, particularly to low-income households, including families and seniors.
- Timeframe: September 2023. Amend Ordinance by August 2024.
- Responsible Agency: Planning & Building Department, City Administrator with direction of City Council.
- Geographic Targeting: Citywide.

## 5.C Assistance to Nonprofit Developers

There are several nonprofit entities in the East Bay who are actively engaged in developing housing for low- and moderate-income households. These developers make an important contribution to the region's housing market and are the largest producers of affordable housing units in the area. Although there are very few vacant sites in Piedmont, the City is committed to working collaboratively with the nonprofit sector, including developers who represent underserved and/or racially and ethnically diverse communities.

As development opportunities arise, the City will provide technical assistance to nonprofits in the completion and/or co-sponsoring of applications for State and federal housing funds and other grants.



Mackey Terrace is located in Novato, CA. It is an affordable, special needs housing development that was sponsored by Eden Housing Inc., a non-profit developer. Mackey Terrace has 50 units with a density of 26 dwelling units per acre.

#### Source:

https://merrittcap.org/property/mackey

The City will also work with nonprofit applicants to identify and proactively address issues of concern in the community, such as traffic, parking, and design compatibility. Finally, the City will consider regulatory concessions, incentives, and other methods which reduce project costs and make the project more viable.

The City has begun assisting Habitat for Humanity in their plans to provide services to low-income residents and will be proactive to help nonprofit developers to develop housing.

- Objective: Provide assistance to nonprofit entities interested in developing housing for low- and moderate-income Piedmont residents, including the elderly and others with special needs. Establish a package of incentives that will be ready to assist the development of housing for lower-income households such as funding, adopting priority processing, granting concessions and incentives beyond State Density Bonus Law (see Program 1.Q), waiving parking requirements, waiving fees, and assisting with site preparation or predevelopment.
- Timeframe: Ongoing. Annual proactive check-in with potential non-profit applicants/developers beginning March 2024. Package of incentives to be established by March 2025, except as directed in Program 1.Q.
- Responsible Agency: Planning & Building Department, City Administrator with direction of City Council and Planning Commission.
- Geographic Targeting: Citywide.

## 5.D Accommodations for Disabled Persons

The City will work with local advocates and service providers (such as the Center for Independent Living) to provide an explanation of the process to retrofit a home to meet the needs of persons with disabilities, including developmental disabilities, on an as requested basis. Links to the websites of key service providers and advocacy organizations should be provided on the City's website. Printed information (such as brochures or FAQ handouts), produced by these organizations should be available at City Hall, on an as requested basis. This information should identify the range of features that might be incorporated in a barrier-free home, and the steps an applicant would need to take to add these features to a residence. Also see Programs 4.N and 5.K regarding City efforts to promote permanent supportive housing.

• Objective: Provide access to printed and web-based information on an as requested basis which describes the procedures for making a Piedmont home "barrier free". Work with regional providers and non-profit developers to identify development opportunities (as identified in Program 5.C)

- Timeframe: City website with links will be provided by December 2023. Printed materials available by December 2023, upon request, and updated annually (as appropriate). Meetings with advocates upon request.
- •\_\_\_Responsible Agency: Planning & Building Department.
- Geographic Targeting: Citywide.

# 5.E Housing Support for Families in Crisis

Despite the absence of a visible (albeit present) homeless population in Piedmont, the City is located in an urban area where homelessness is a serious issue and families often keep hidden their experiences of homelessness or their risk of homelessness. For example, during the COVID-19 pandemic, approximately 41 Piedmont residents requested emergency rental assistance to remain in their apartments or homes.

Piedmont currently provides financial assistance to Alameda County to fund countywide programs, such as Everyone Home and taxes collected to fund Measure A-1, to meet the needs of homeless persons and persons at risk of becoming homeless. The beneficiaries of these programs may include Piedmont residents, as well as those in other cities. Funds are allocated as they are available. On an on-going basis, the City will stay apprised of homelessness issues, work with homeless service providers, and offer referrals for any Piedmont resident faced with the risk of homelessness.

- The City will also identify additional funding to pursue permanent supportive housing options in the City. (See Program 5.K for City initiatives related to increasing supply of permanent supportive housing.)Objective: Support public and non-profit agencies in Alameda County which provide food and shelter for families in crisis. Seek grant funding that supports housing for families in crisis.
- Timeframe: Provide referrals and information to at risk Piedmont residents on an ongoing basis. Annually monitor Piedmont homeless count through the Alameda County PIT. Annually present updates to Council on status of homelessness in Piedmont as part of Housing Element progress report in April.
- •\_\_\_Responsible Agency: City Administrator.
- Geographic Targeting: Citywide.

## 5.F EveryOne Home

In October 2009, the City of Piedmont joined 13 other cities in committing to work with Alameda County to alleviate homelessness. The Countywide Plan has been prepared in response to federal requirements that mandate the development of subregional plans to end homelessness. It recognizes the regional nature of the problem and the need for regional solutions. The Plan was designed to end chronic homelessness and provide more

secure and permanent housing for low-income people with mental illness, HIV/AIDS, and other disabilities or high risk of homelessness. It includes a 10-year action plan, within a broader 15-year implementation plan. More recently, Alameda County developed its own plan to address homelessness. Piedmont will work with Alameda County to understand potential opportunity to adopt a similar plan for the City of Piedmont, which would replace EveryOne Home.

Participating in an established homeless plan is an important part of Piedmont's efforts to meet the housing needs of extremely low-income households, as required by State law. Endorsement of the plan by the City establishes general agreement with its



Warner Creek is located in Novato, CA. This affordable housing development has 61 units and a density of 26.9 dwelling units per acre.

Source: https://edenhousing.org/

strategies and provides a guide to address homelessness in a way that is consistent with other communities in Alameda County. It also represents a funding commitment by the City to countywide homeless services. The City of Piedmont contributes a pro-rata share of the funds used for operation and administration of the program.

- Objective: Participate in the Alameda County EveryOne Home Program, a Countywide planning effort to increase housing opportunities for extremely lowincome and disabled persons and strengthen the services the County provides to the homeless. Investigate opportunities to incorporate elements of the Alameda County plan, or develop a Piedmont specific plan.
- Timeframe: Investigate opportunities to participate in Alameda County EveryOne Home Program implementation plan action items by March 2026 or adopt a City-specific plan to address homelessness by March 2026. Provide funding for operation and administration of the EveryOne Home Program annually in July.
- Responsible Agency: Planning & Building Department, with direction of City Council.
- Geographic Targeting: Citywide.

## 5.G Faith Community Participation

Piedmont's religious institutions, including but not limited to churches and synagogues, are potential partners in efforts to address the housing needs of extremely low-income residents in Piedmont and nearby cities. Across California, 38,800 acres of developable land held by faith-based organizations could (and very likely would) be developed for

#### PUBLIC ADOPTED HEARING DRAFT

affordable housing, if local land-use regulations would permit them. Assembly Bill 1851 requires that local governments allow religious institution affiliated housing development projects by right and update their parking requirements for this use (i.e., not require a replacement of parking that the new housing has been constructed on). Updating the City's regulations would remove constraints that currently make it difficult to build housing on property held by religious institutions (See also Program 1.D above). Emergency shelters are also allowed by right as accessory uses to religious facilities in Zone A (per Program 4.V).

Additional efforts should be made to coordinate local housing programs with the faith community. Introduce the concept of the use of faith-based institutions as partners in the development of new income-restricted and supportive housing in Piedmont. The City will also continue to work with its congregations to promote charitable contributions and develop proactive solutions to avoid homelessness and help those at risk of becoming homeless. This includes not only housing-related programs, but those which help extremely low-income persons with other needs, such as food, medical assistance, and access to supportive services. This program is implemented on an on-going basis. Local houses of worship continue to provide volunteer-run services (house repairs, tiny home construction, financial support, food drives, etc.) for lower income persons.

- Objective: Work with the local faith community to serve residents in need within Piedmont and the greater East Bay, and to identify potential partners for meeting local extremely low-income housing needs. Conduct two outreach meetings with local faith-based organizations to inform them about AB 1851 and provide technical assistance.
- Timeframe: Work with local faith-based institutions to assist extremely-low income persons on an ongoing basis; Conduct two outreach meetings with local faith-based institutions to discuss AB 1851, AB 2244, and Housing Element Program 1.D in June 2024 and September 2024.
- Responsible Agency: City Administrator, Planning and Building Department with direction of City Council and Planning Commission.
- Geographic Targeting: Religious institutions in Piedmont (Zone A).

## 5.H Housing for Extremely Low-Income Individuals and Households

Pursuant to Assembly Bill 2634, local governments are required to assist in the development of a variety of housing types to meet the needs of these households. In larger communities, this is usually done by accommodating single room occupancy hotels (SROs), providing multi-family developments with units set aside for extremely low-income (ELI) households, and facilitating supportive and transitional housing. In smaller communities, provisions for shelters and supportive and transitional housing are required

by State law, but additional steps must still be taken to meet the diverse housing needs of extremely low-income residents.

Based on the most recent data available from the U.S. Department of Housing and Urban Development's Comprehensive Housing Affordability Strategy (CHAS) American Community Survey from 2013-2017, 47 percent of Piedmont's households with incomes of \$41,100 or less are headed by seniors (110 of 234 households). Several programs under this goal focus on these residents (Programs 5.B and 5.H). As these programs are administered, the City will place a priority on serving extremely low-income senior applicants.

For extremely low-income residents in Piedmont who are *not* seniors, accessory dwelling units, SROs, and shared housing are the best prospects for meeting housing needs. Anecdotally, an unknown number of the City's accessory dwelling units appear to be occupied by extremely low-income households who live rent-free in accessory dwelling units in exchange for assistance with home repair and other household chores. Such units are an important housing resource for extremely low-income households and should be sustained.

In addition, Single-Room Occupancy (SRO) units are also one of the most traditional forms of affordable housing for lower income individuals, including seniors, persons with disabilities, and extremely low-income persons. An SRO unit is usually small, between 80 and 250 square feet. These units provide a valuable source of affordable housing and can serve as an entry point into the housing market for formerly homeless people. Some SRO units are marketed as affordable co-housing, and micro-unit housing development types where residents share certain facilities, such as community rooms or kitchens. Typically, in today's co-housing or micro-unit housing SRO developments, residents live independently and do not receive communal meals. Affordable student housing does not qualify if occupants must be students to be eligible for housing.

In the future, the City will pursue and establish strategies to increase the inventory of extremely low-income housing through a request for proposals from planning consultants to develop standards to encourage the development of SROs, co-housing, and additional extremely low-income accessory dwelling units through the City's affordable accessory dwelling unit program and other means. This is already being done through allowances for room rentals and units to be constructed without off-street parking if they are 500 square feet or less and comply with JADU development regulations. It could also be done through a waiver of the business license tax, fee reductions, parking reductions, or other incentives, so that some of the very low-income units produced through the affordable accessory dwelling unit program are suitable for extremely low-income households, including seniors and persons with disabilities.

- Objective: Issue a request for proposals from planning consultants to support City staff in expediting developing standards that encourage the development of SROs, co-housing, and additional extremely low-income accessory dwelling units through the City's affordable accessory dwelling unit program and other means. Amend the Zoning Ordinance to allow SROs in Zone C and Zone D.
- Timeframe: Issue RFP by March 2024 and amend the Zoning Ordinance to allow SROs in Zones C and D within 3 years of the Housing Element rezoning deadline (by January 2026).
- Responsible Agency: City Clerk, Planning and Building Department with direction of the City Council and Planning Commission.
- Geographic Targeting: Citywide.

# 5.1 Housing For Extremely Low-Income Families

The City will pursue new incentives for housing for extremely low-income families, including apartments, two-bedroom units, and larger ADU incentives. The intent of this Program is to provide larger housing configurations to serve families, whereas the actions in Program 5.H. are intended to serve individuals.

Piedmont presently allows accessory dwelling units to be as large as 1,200 square feet if the units are rent restricted to very low-income households, including extremely lowincome households. The allowance for larger units if the unit is rented to a very low-income household provides a strong incentive that benefits extremely low-income families. A unit of this size would typically be associated with a two-bedroom apartment or carriage house, which could accommodate a three- or four-person extremely low-income family.

The City will also pursue additional incentives to encourage the inclusion of units that are affordable to extremely low-income households in new multi-family development. This Housing Element includes programs to develop incentives, such as allowances for higher lot coverage and floor area ratios in Zone C for buildings that dedicate one or more units for extremely low-income families and amendments to land use regulations in Zone D to make multi-family housing more feasible for low-income residents, including extremely low-income residents. The City has a goal of facilitating 5 new units for ELI individuals.

- Objective: Develop incentives to meet the needs of Piedmont's extremely lowincome families, potentially including modified development standards for ADUs.
- Timeframe: Investigate incentives by December 2023 and pursue recommendations within 1 year (December 2024).
- Responsible Agency: Planning & Building Department, Building Official with direction of the City Council and Planning Commission.
- Geographic Targeting: Citywide.

#### 5.J Developmentally Disabled Residents

Developmentally disabled residents include those with cerebral palsy, autism, epilepsy, and other conditions that typically appear before an individual reaches 18. Supportive housing is often required for such individuals to lead independent lives upon adulthood. As required by State law, the City will continue to work with social service providers to explore opportunities for such housing within Piedmont. The City will also maintain communication with the Regional Center of the East Bay to identify service needs within the City and to identify available resources for local residents.

- Objective: Coordinate with the Regional Center for the East Bay, the East Bay Housing Consortium, and other organizations to better respond to the housing needs of developmentally disabled residents and ensure that sufficient resources exist within and around the community to meet these needs.
- Timeframe: Contact the Regional Center for the East Bay, the East Bay Housing Consortium, and other organizations to identify the needs of developmentally disabled residents and to identify available resources for local residents by March 2026.
- Responsible Agency: Planning & Building Department, Building Official.
- Geographic Targeting: Citywide.

#### 5.K Transitional and Supportive Housing for Extremely Low-Income Residents

The City is pursuing collaborative Alameda County grant funding so that a local affordable housing organization may be able to purchase a single-family home in a single-family neighborhood in Piedmont to convert into transitional and supportive housing for six persons in a shared housing community. The house or houses will be limited to six extremely low-income residents who have experienced chronic homelessness.

The City has applied for a Homokey grant with Bay Area Community Services (BACS) and several jurisdictions in Alameda County in the amount of \$20 million, total, to secure a location for permanent supportive housing which will provide shared housing with supportive services to members of the community.

- Objective: Collaborate with nonprofit affordable housing organization to convert a home or homes to transitional housing for six persons.
- Timeframe: Within 3 years of the Housing Element rezoning deadline, by January 2026.
- •\_\_\_Responsible Agency: Planning and Building Department.
- <u>Geographic Targeting: Citywide.</u>

# 5.L **Definition of Family**

To ensure no potential constraints to housing for persons with disabilities persist in the Zoning Ordinance, Program 5.L (Definition of Family) is proposed to revise the definition of "family" and remove any implicit requirements that families be "traditional," that members "share household activities," and requiring a "single written lease."

- Objective: Update definition of "family" in zoning code.
- Timeframe: Within 3 years of the Housing Element rezoning deadline, by January 2026.
- •\_\_\_Responsible Agency: Planning and Building Department.
- Geographic Targeting: Citywide.

# Goal 6: Sustainability and Energy

## Policies

**Policy 6.1: Energy-Efficient Design.** Require all new housing to be designed to encourage energy efficiency. Building design and construction methods should promote and support energy conservation.



**Policy 6.2: Energy-Efficient Materials.** Encourage major additions and remodeling projects to use windows, building materials, ventilation systems, and appliances which reduce home heating and cooling costs and conserve energy resources.

**Policy 6.3: Weatherization.** Encourage weatherization of existing homes to reduce heating and cooling costs and lower home energy bills.

**Policy 6.4: Renewable Energy.** Maintain development regulations which accommodate the installation of solar panels and other devices which result in lower energy costs for homeowners and renters.

**Policy 6.5: Energy Retrofits.** Support the use of federal, State, county, and utility-sponsored programs which provide financial assistance or incentives for energy retrofits.

**Policy 6.6: Housing and Climate Change.** Recognize the link between housing and climate change in the City's decision-making process. Specifically, the City should strive to create additional local housing opportunities for persons employed within Piedmont in order to reduce commuting and associated greenhouse gas emissions. A particular emphasis should be placed on transportation and on housing for municipal and school district employees, since these are the largest employers in the City.

**Policy 6.7: Water Conservation.** Encourage drought-tolerant and Bay-friendly landscaping as a way to conserve water, reduce greenhouse gas emissions associated with water transportation, and reduce homeowner water bills, thereby freeing up more income for other purposes.

# Programs

#### 6.A Title 24 and Reach Codes

The City will continue to require compliance with the Title 24 energy efficiency standards established by the California Energy Commission and Reach Codes adopted by the City Council. Adhering to these standards can reduce energy costs in new construction and existing buildings undergoing renovations by as much as 50%.

- Objective: Continue to enforce Title 24 requirements for energy conservation.
- Timeframe: Ongoing.
- •\_\_\_Responsible Agency: Planning & Building Department, Plan Checker.
- Geographic Targeting: Citywide.

## 6.B Green Housing

"Green" construction has the potential to reduce home utility costs and produce healthier living environments. The City should use tools such as the "Build it Green" checklist to encourage greener housing construction. The City will also monitor proposed changes to the building code at the State level and amend its ordinances accordingly.

- Objective: Explore ways to encourage and incentivize greener residential construction.
- Timeframe: Ongoing.
- Responsible Agency: Planning & Building Department, Building Official.
- Geographic Targeting: Citywide.

## 6.C Renewable Energy Funding Assistance

In 2009, the City of Piedmont developed a Climate Action Plan (CAP) to help achieve local greenhouse gas reduction goals. Because it is a City of older single-family homes, Piedmont must find ways to improve the energy efficiency of its existing housing stock in order to meet these goals. In December 2009, the City voted to join the California Statewide Communities Development Authority (CSCDA) and the California FIRST Program. More recently, the City has been participating in Energy Upgrade California, a statewide program that provides financial assistance for homeowners for select energy-saving home improvements. The program includes energy assessments and physical improvements that reduce energy loss and improve energy efficiency. It encompasses rebates and incentives, income-qualified assistance for energy bills, and financing assistance to households seeking to install renewable energy systems and similar improvements. Piedmont will continue to participate in such programs in the future, reducing the burden of utility costs on homeowners and renters, while advancing its climate action and sustainability objectives.

- Objective: Participate in Energy Upgrade California or equivalent programs which assist homeowners with renewable energy and energy efficiency improvements on their property.
- Timeframe: Ongoing.
- Responsible Agency: Planning & Building Department.
- Geographic Targeting: Citywide.

## 6.D Financial Assistance

Financial assistance for energy efficiency include:

- Energy audits, which may be provided by PG&E or private vendors.
- Rebates (sponsored by non-City entities) for the use of energy efficient appliances, and for the recycling of less efficient appliances.
- The federal Low-income Home Energy Assistance program (LIHEAP), which offers qualifying low-income households financial assistance to offset energy costs (through weatherization or assistance in paying energy bills).
- "REACH" (Relief for Energy Assistance through Community Help), which is a PG&E program administered by the Salvation Army that provides energy assistance to low-income customers in the form of onetime payments for energy costs.
- CARE (California Alternate Rates for Energy) and FERA (Family Electric Rate Assistance), both programs which provide rate discounts for lower income households
- A Medical Baseline Allowance for persons with high medically related electric bills.
- Local rebate programs under consideration by the City of Piedmont, such as a new electrification rebate pilot program.

Information on these programs should be kept at the Planning and Building counter for interested residents and should be accessible via links on the City's website.

The City promotes REACH Codes and energy reduction programs as a part of the Climate Action Plan. Building Permits for residential solar energy systems are expedited with a flat fee. The City also participates in Energy Upgrade California and PACE programs.

- Objective: Promote the use of programs which reduce residential energy costs.
- Timeframe: Ongoing.
- •\_\_\_Responsible Agency: Planning & Building Department, Building Official.
- Geographic Targeting: Citywide.

# **Goal 7: Equal Access to Housing**

## Policies

**Policy 7.1: Housing Choice.** Promote the development of housing for all persons regardless of race, religion, ethnic background or other arbitrary factor.



**Policy 7.2: County Fair Housing Programs.** Support and participate in Alameda County programs which ensure that all persons have equal access to housing.

**Policy 7.3: Fair Housing Enforcement.** Implement and enforce relevant State of California and federal fair housing laws.

**Policy 7.4: Fair Housing Education.** Promote public education and awareness of fair housing requirements, and reduce public misconceptions about low-income housing.

# Programs

## 7.A Public Information

This is an ongoing program that will be continued in the future. Pamphlets on fair housing laws and procedures are kept at the Planning and Building public counter. Materials should continue to be provided in English, Spanish, and Chinese to ensure that those in need are made aware of their fair housing rights. Vietnamese and Tagalog language material will be made available on request. This information, including links to ECHO housing's website, should also be posted on the City's website. In 2020, the City updated its website and created a fair housing programs webpage with information for residents. The City should consider participation in countywide online affordable housing resources, such as participation in the Alameda County Housing Portal website that helps publicize the availability of affordable housing units and the process for obtaining housing.

- Objective: Continue to provide and expand printed information on fair housing laws at City Hall and web-based information on the City's website.
- Timeframe: Ongoing
- Responsible Agency: Planning and Building Department.
- Geographic Targeting: Citywide.

## 7.B Fair Housing Referrals

The City presently refers discrimination complaints to the ECHO Housing, a Countywide non-profit agency. If mediation fails and enforcement is necessary, tenants may be referred to the State Department of Fair Employment and Housing or HUD, depending on the complaint.

• Objective: Continue the City's referral arrangement with ECHO Housing on fair housing issues and discrimination complaints.

- Timeframe: Ongoing
- Responsible Agency: Planning & Building Department, City Clerk.
- Geographic Targeting: Citywide.

# 7.C Housing Equity

The City will pursue grants to expand its publicity campaign to underserved and racially and ethnically diverse communities, including graphics and photographs and other representation to publicize the benefits of the City's affordable and fair housing programs to all Piedmont community members (See Program 1.C for ADU specific outreach).

- Objective: Increase awareness of the City's fair housing programs amongst underserved and racially and ethnically diverse members of the Piedmont community.
- Timeframe: December 2023: Identify target underserved and racially and ethnically diverse groups. December 2024: Distribute media for outreach.
- Responsible Agency: Planning & Building Department.
- <u>Geographic Targeting: Citywide.</u>

# 7.D Fair Housing Task Force

The City will create a Fair Housing Task Force to engage in outreach with lower-income and special needs households or their representatives (e.g., school district employees, Council or Commission representation, local non-profits, and/or local religious leaders). The Fair Housing Task Force will work together to determine and address fair housing issues in the City on a guarterly basis.

- Objective: Determine and address fair housing issues on a routine basis.
- Timeframe: June 2024: Identify Task Force members. December 2024: Host first meeting with Task Force and City staff to determine Task Force mission and priorities and determine meeting schedule for 2025- 2026.
- Responsible Agency: Planning & Building Department with Planning Commission and City Council.
- Geographic Targeting: Citywide.

# 7.E Fair Housing Mobility Program

Housing mobility means a greater range of housing options to improve one's housing, including housing unit size, location, access to opportunities, and amenities. To improve

housing mobility and new housing choices in areas throughout the City, the City will employ a suite of actions to be targeted in highest resource areas and single-family neighborhoods throughout the City, including targeting education, funding, program resources, and outreach with an overall goal of expanding housing mobility and opportunities affordable to extremely low, very low, low, and moderate income households. Actions and land use strategies to expand and diversify housing stock in Piedmont include:

- Adopt standards to facilitate implementation of SB 9 to expand the housing supply in single-family zones by allowing for lot splits and duplexes under the parameters of SB 9, as well as going beyond mandated minimums to promote and integrate missing middle housing (e.g. triplexes and quadplexes) and housing production in all Census Blocks in high resource single-family areas, targeting Zone A and Zone E, =by implementing zoning ordinance amendments to allow up to 4 units per lot in single-family zones. (See Program 1.J).
- With resources provided by an affordable housing fund create an affordable housing loan program to target identification and distribution of funds for new housing development, including construction of new ADUs, Junior ADUs, and/or other small housing units with occupancy restricted to very-low-income (31% to 50% AMI) and extremely-low-income (30% or less of AMI) residents for a minimum period of 15 years. (see Program 3.E)
- Conduct a public education and awareness program to advertise home sharing opportunities and hire a consultant to develop a home sharing matching program to support interested homeowners. As part of this the City will ensure the Zoning Code is not an impediment to home sharing options. (see Program 5.B)
- Expand the City's ADU program to proactively incentivize deed-restricted ADUs and JADUs, including creation of 'pre-approved' ADU plans and development incentives for ADUs available to lower-income households for a period of no less than 10 years. (See Program 3.F)
- Amend the zoning code to allow affordable multi-family housing development in Zone A as part of religious institutions. (See Program 1.D)
- Require ADUs as part of new single-family development. (See Program 1.E)
- Implement place-based improvements, prioritizing improvements which open up new housing development opportunities to protected classes, including persons with disabilities and lower-income households. (See Program 4.W)
- Objective: Implement a suite of housing mobility and incentive programs to increase the availability of a variety of housing types throughout Piedmont, with a combined quantified objective of 137 new units.

- <u>Timeframe: See respective programs (1.D, 1.E, 1.J, 3.E, 3.F, 4.W, 5.B) for program timelines. Annually review progress and effectiveness as part of Annual Progress Report (APR). By 2027, revise or add additional programs (e.g. land use intensification, SB 10 related implementation, program to permit two or more ADUs per lot, and other alternative land use strategies to promote missing middle housing) if not making adequate progress toward total unit target and distribution of new housing units.</u>
- Responsible Agency: Planning & Building Department.
- Geographic Targeting: Zone A and Zone E and all districts, citywide.

# **IV.B** Quantified Objectives

Table IV-1 presents the City's quantified objectives for construction, preservation, and rehabilitation for the 2023 – 2031 planning period that will be achieved through the policies and programs described above.

Program Type/Affordability	Extremely Low <sup>1</sup>	Very Low	Low	Moderate	Above Moderate	Total <sup>2</sup>
New Construction	65	98	134	171	236	704
1.B Market-rate ADUs	-	20	46	46	16	128
1.D Religious Affiliated Housing	-	-	-	70	-	70
1.E Inclusionary ADUs	-	-	-	10	-	10
1.F Zoning B Changes	-	-	-	-	-	-
1.G Zone C Changes	-	-	-	-	15	15
1.H Zone D Changes	20	20	43	-	108	191
1.J Implementation SB 9	-	-	-	20	20	40
1.L Specific Plan	20	20	20	-	72	132
1.M Mobile and Manufactured Homes	-	-	-	-	5	5
3.D ADU Missed Opportunities	-	-	-	10	-	10
3.E Affordable Housing Fund	2	10	5	-	-	17
3.F Incentives Affordable ADUs	5	5	5	5	-	20
4.M Objective Design Standards	10	15	15	10	-	50
5.H Single-Room Occupancy	5	5	-	-	-	10
5.K Supportive Housing	3	3	-	-	-	6
Rehabilitation	-	-	4	4	-	8
2.A CDBG Rehabilitation			4	4		8
Conservation/Preservation	-	-	-	17	-	17
3.B Legalize Unpermitted ADUs	-	-	-	17	-	17
Total	65	98	138	192	236	729

Table IV-1: Quantified Objectives

Notos

<sup>1</sup> The City estimates 50% of the Very Low households would qualify as extremely low-income.

<sup>2</sup> The quantified objectives are separate from the housing capacity identified in the City's site inventory, Appendix B.

# Appendix A: Demographics and Housing Needs Assessment

# Contents

Appendix A	A: Housing Needs Assessment	A-1
Section A.1	Introduction and Summary	A-2
A.1.1	Introduction	A-2
A.1.2	Summary	A-2
Section A.2	Population Characteristics	A-4
A.2.1	Population	A-4
A.2.2	Age	A-5
A.2.3	Race/Ethnicity	A-7
A.2.4	Employment	A-8
Section A.3	Household Characteristics	A-15
A.3.1	Household Size	A-15
A.3.2	Overcrowding	A-15
A.3.3	Household Income	A-19
A.3.4	Special Housing Needs	A-22
A.3.5	Displacement	A-41
Section A.4	Housing Stock Characteristics	A-42
A.4.1	Housing Type and Vacancy	A-42
A.4.2	Housing Tenure	A-45
A.4.3	Housing Units Permitted	A-48
A.4.4	Housing Age and Condition	A-49
Section A.5	Housing Costs and Affordability	A-51
A.5.1	Ownership Costs	A-51
A.5.2	Rental Costs	A-52
A.5.3	Overpayment	A-59
A.5.4	At-Risk Housing Assessment	A-68

# Section A.1 Introduction and Summary

# A.1.1 Introduction

This Appendix forms the foundation for understanding Piedmont's housing needs. It analyzes a range of demographic, economic, and housing-related variables to determine the extent and context of the City's housing-related need. Information gathered through this section provides a basis from which to build housing goals, policies, and programs to address those needs.



This needs assessment includes an analysis of the City's population, special needs groups, employment, housing stock, and housing affordability.



The main source of data used to form the majority of this section is HCD pre-certified local housing data provided by ABAG, which relies primarily on the American Community Survey (ACS) 2015-2019, California Department of Finance (DoF), and HUD's Comprehensive Housing Affordability Strategy ("CHAS") data.

# A.1.2 Summary

Housing needs are determined by a city's population and its existing housing stock and provide context for developing housing policy, such as which types of housing and its affordability levels are most needed in the community. The following summarizes key data from this housing needs assessment.

• Piedmont has a higher income population than Alameda County (county). Piedmont's 2019 median household income was \$224,659, 126 percent higher than the county (\$99,406). However, nearly 6 percent of households in Piedmont are extremely low-

income, and approximately 16.1 percent of Piedmont households are low-income households (earn less than 80 percent of Area Median Income (AMI))

- Home prices are higher in Piedmont than in the county. Households must earn \$251,200 (over 200 percent of AMI) to be able to afford to buy an average priced home in the city. A household must have an annual income of \$123,650 (120 percent of AMI) to be able to afford market rent in Piedmont.
- Approximately 21.29 percent of Piedmont homeowners and 21.08 percent of renters are cost burdened, meaning they spend 30 percent or more of gross income on housing costs, Additionally, 12.5 percent of renters spend 50 percent or more of their income on housing, compared to about 8.4 percent of homeowners. Piedmont has a lower proportion of costburdened households compared to the county (37 percent).
- Renter householders are more likely to be living in overcrowded conditions than owneroccupied households. However, in Piedmont there is no reported overcrowding by renters.
- Piedmont's population is 71 percent White, 18 percent Asian, 6 percent two or more races, 4.15 percent Hispanic/Latino, and 1.4 percent African American. People of Color comprise a lower proportion of Piedmont's population compared to the Bay Area. Hispanic or Latino identified residents experience the highest rates of poverty in Piedmont.
- Piedmont's median age is 47.4, nearly ten years higher than the county (38 years). Seniors (65 years and above) make up approximately 21.5 percent of the population. Out of the total senior population, approximately 33 percent are cost burdened. Seniors are designated a special needs population under housing element law. Seniors can face higher levels of housing insecurity because they are more likely to be on a fixed income while requiring higher levels of care.
- Piedmont's other special housing needs populations include persons with a disability that may require accessible housing (7.1 percent of residents) and female-headed households who are often at greater risk of housing insecurity (5.6 percent of households).
- Piedmont has 371 large households (five or more people), which are generally served by three-bedroom or larger units. Piedmont's housing mix of three-bedroom or larger units (3,374 units) can sufficiently accommodate the number of larger families.
- A variety of housing types is important to meet the needs of all members of the community. Over 93 percent of Piedmont's housing stock is single-family (attached and detached). Single-family attached homes have experienced the most growth over the last decade.
- The rate of housing production is relatively slow, with only 55 units permitted in the past 10 years. The largest proportion of Piedmont's housing units was built in 1939 or earlier. This represents an aging housing stock.

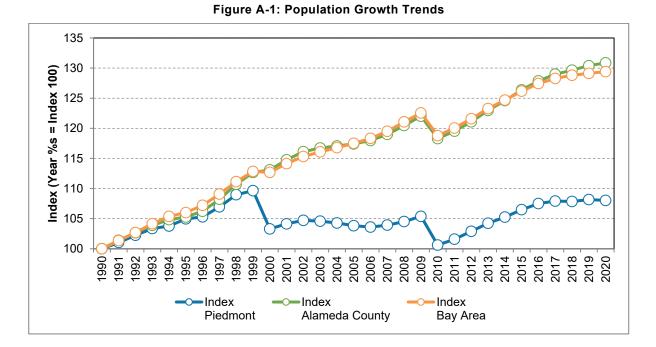
# Section A.2 Population Characteristics

# A.2.1 Population

The Bay Area (Region) is the fifth-largest metropolitan area in the nation and has seen a steady increase in population since 1990, except for a dip during the Great Recession that began in 2007. Many cities in the Region have experienced significant growth in jobs, wages and population. While these trends have led to a corresponding increase in demand for housing across the Region, the regional production of housing has largely not kept pace with job and population growth. In 2020, the population of Piedmont was estimated to be 11,453 (see Table A-1). From 1990 to 2000, the population increased by 3.3 percent, while it decreased by 2.6 percent during the first decade of the 2000s. In the most recent decade (2010 to 2020), the population increased by 7.4 percent. The population of Piedmont makes up 0.7 percent of Alameda County.

Since 2000, Piedmont's population has increased by 4.6 percent, which is below the 14 percent increase experienced by the Region as a whole during the same period. In Piedmont, roughly 7.5 percent of its population moved during the past year, a number 5.9 percentage points smaller than the regional rate of 13.4 percent. This statistic shows the stability of the Piedmont community and the limited supply of homes that normally become available as homeowners move or downsize. (See Figure A-1).

	1990	1995	2000	2005	2010	2015	2020		
Geography									
Piedmont	10,602	11,129	10,952	11,088	10,667	11,291	11,453		
Alameda County	1,276,702	1,344,157	1,443,939	1,498,963	1,510,271	1,613,528	1,670,834		
Bay Area	6,020,147	6,381,961	6,784,348	7,073,912	7,150,739	7,595,694	7,790,537		
Source: ABAG 2021 Pre-certified Housing Needs Data (California Department of Finance, E-5 series)									



Note: The data shown on the graph represents population for the jurisdiction, county, and Region indexed to the population in the first year shown. The data points represent the relative population growth in each of these geographies relative to their populations in that year. For some jurisdictions, a break may appear at the end of each decade (1999, 2009) as estimates are compared to census counts. DOF uses the decennial census to benchmark subsequent population estimates.

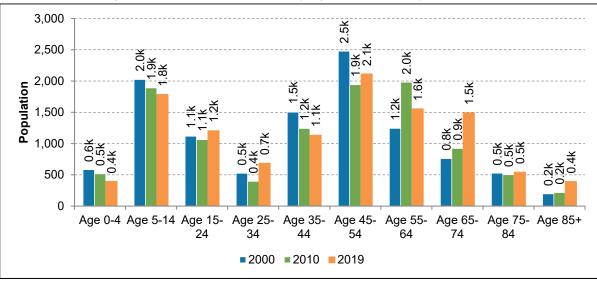
Source: ABAG 2021 Pre-certified Housing Needs Data (California Department of Finance, E-5 series)

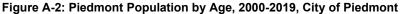
# A.2.2 Age

The distribution of age groups in a city influences the types of housing the community may need in the near future. An increase in the older population may mean there is a developing need for more senior housing options, while higher numbers of children and young families can point to the need for more family housing options and related services. Trends indicate an increased desire to age-in-place or downsize in order to stay within their communities, which can mean more multifamily and accessible units are also needed.

In Piedmont, the median age in 2000 was 42.4; by 2019 this figure had increased to around 47 years. In 2019, the median age in Alameda County was around 38 years old. The population of seniors (65 years and above) living in Piedmont increased by 72.5 percent since 2010 and makes up an estimated 21.5 percent of the total population. Conversely, the population of those under 14 in Piedmont has decreased since 2010.

Looking at the senior and youth population by race can add an additional layer of understanding, as families and seniors of color are even more likely to experience challenges finding affordable housing. People of Color (all non-white racial groups) make up 19.0 percent of seniors and 30.8 percent of youth under 18 years of age (see Figure A-3).

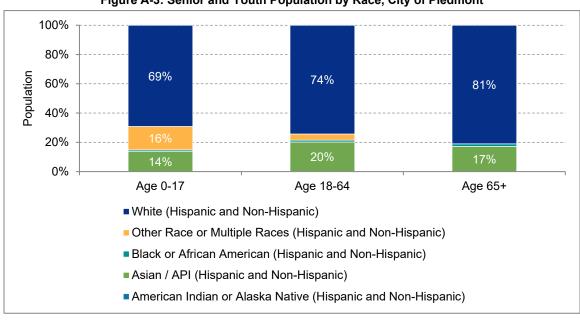


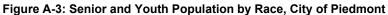




Universe: Total population

Source: ABAG 2021 Pre-certified Housing Needs Data ((U.S. Census Bureau, Census 2000 SF1, Table P12; U.S. Census Bureau, Census 2010 SF1, Table P12; U.S. Census Bureau, American Community Survey 5-Year Data (2015-2019), Table B01001)





#### Notes:

Universe: Total population

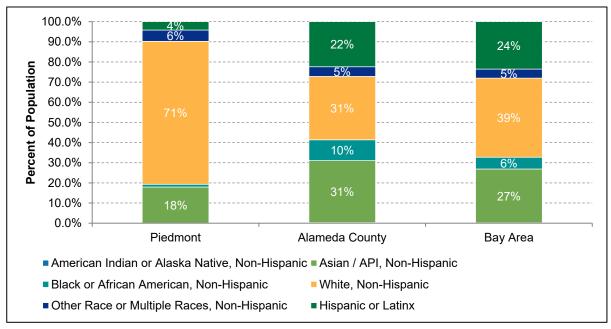
In the sources for this table, the Census Bureau does not disaggregate racial groups by Hispanic/Latino ethnicity, and an overlapping category of Hispanic / non-Hispanic groups has not been shown to avoid double counting in the stacked bar chart.

Source: ABAG 2021 Pre-certified Housing Needs Data (U.S. Census Bureau, American Community Survey 5-Year Data (2015-2019), Table B01001(A-G))

# A.2.3 Race/Ethnicity

Understanding the racial and ethnic makeup of a city and Region is important for designing and implementing effective housing policies and programs. These patterns are shaped by both market factors and government actions, such as exclusionary zoning, discriminatory lending practices and displacement that has occurred over time and continues to impact communities of color today.

Piedmont has a higher share of residents identifying as White, Non-Hispanic than the county and region, and a smaller share of residents identifying as American Indian or Alaska Native, Asian/Asian Pacific Islander, Non-Hispanic, Black or African American, and Hispanic or Latino than compared to the county and region. (See Figure A-4)



#### Figure A-4: Population by Race and Ethnicity, 2019, City of Piedmont

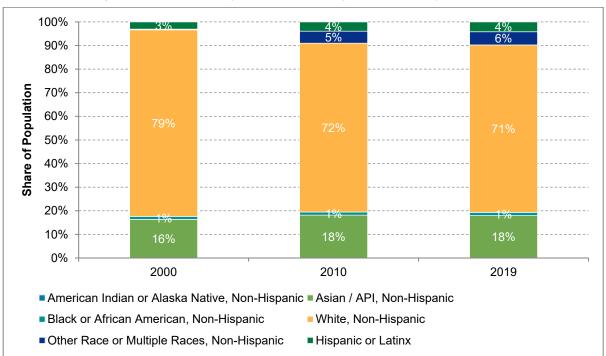
#### Notes:

Data for 2019 represents 2015-2019 ACS estimates.

The Census Bureau defines Hispanic/Latino ethnicity separate from racial categories. For the purposes of this graph, the "Hispanic or Latino" racial/ethnic group represents those who identify as having Hispanic/Latino ethnicity and may also be members of any racial group. All other racial categories on this graph represent those who identify with that racial category and do not identify with Hispanic/Latino ethnicity.

Source: ABAG 2021 Pre-certified Housing Needs Data (U.S. Census Bureau, Census 2000, Table P004; U.S. Census Bureau, American Community Survey 5-Year Data (2015-2019), Table B03002)

Since 2000, the percentage of residents in Piedmont identifying as White has decreased – and at the same time the percentage of residents of all other races and ethnicities has increased by 8.1 percentage points (see Figure A-5), with the total population of all other races and ethnicities at 3,292 in 2019. In absolute terms, the Other Race or Multiple Races, Non-Hispanic population increased the most while the Non-Hispanic White population decreased the most.





Data for 2019 represents 2015-2019 ACS estimates.

The Census Bureau defines Hispanic/Latino ethnicity separate from racial categories. For the purposes of this graph, the "Hispanic or Latino" racial/ethnic group represents those who identify as having Hispanic/Latino ethnicity and may also be members of any racial group. All other racial categories on this graph represent those who identify with that racial category and do not identify with Hispanic/Latino ethnicity.

The values above do not add up to 100% as they are rounded to the nearest one-tenth.

Source: ABAG 2021 Pre-certified Housing Needs Data (U.S. Census Bureau, Census 2000, Table P004; U.S. Census Bureau, American Community Survey 5-Year Data (2015-2019), Table B03002)

## A.2.4 Employment

A city houses employed residents who either work in the community where they live or work elsewhere in the region. Conversely, a city may have job sites that employ residents from the same city, but more often employ workers commuting from outside of it. Smaller cities typically will have more employed residents than jobs there and export workers, while larger cities tend to have a surplus of jobs and import workers. To some extent the regional transportation system is set up for this flow of workers to the region's core job centers. At the same time, as the housing affordability crisis has illustrated, local imbalances may be severe, where local jobs and worker populations are out of sync at a sub-regional scale. This imbalance burdens employees who must travel greater distances between their home and place of employment, which also strains the transportation system and has grave environmental implications.

One measure of this is the relationship between workers and jobs. A city with a surplus of workers (meaning more workers than jobs available) "exports" workers to other parts of the region, while a city with a surplus of jobs (meaning more jobs than can be filled with local workers) must conversely "import" them. There are 5,350 employed residents, and 3,622 jobs<sup>1</sup> in Piedmont - the ratio of jobs to resident workers is 0.68; Piedmont is a net exporter of workers. Overall, 3.4 percent of people employed in Piedmont also live in the city (Longitudinal Employer-Household Dynamics On the Map).

Between 2002 and 2018, the number of jobs in Piedmont decreased by 2.6 percent. However, there was a notable rebound in jobs in Piedmont between 2015 and 2018 (see Figure A-6).

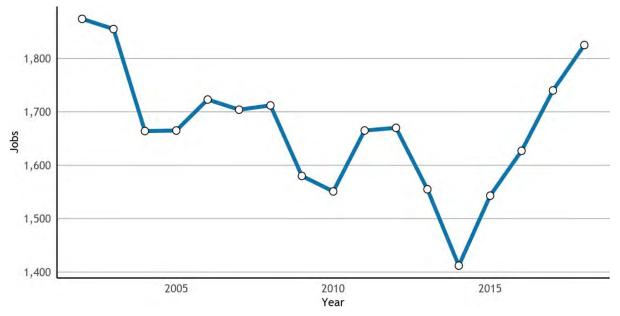


Figure A-6: Jobs in the City of Piedmont

### Notes:

Universe: Jobs from unemployment insurance-covered employment (private, state and local government) plus United States Office of Personnel Management-sourced Federal employment

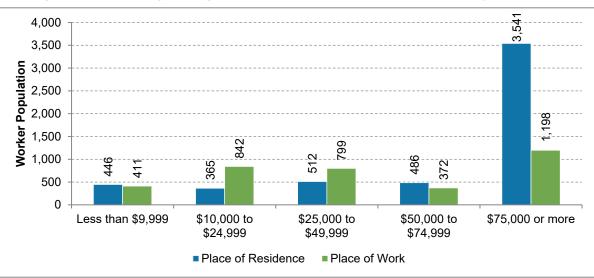
The data is tabulated by place of work, regardless of where a worker lives. The source data is provided at the census block level. These are crosswalked to jurisdictions and summarized.

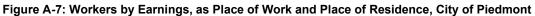
Source: ABAG 2021 Pre-certified Housing Needs Data (U.S. Census Bureau, Longitudinal Employer-Household Dynamics, Workplace Area Characteristics (WAC) files, 2002-2018)

<sup>&</sup>lt;sup>1</sup> Employed residents in a jurisdiction is counted by place of residence (they may work elsewhere) while jobs in a jurisdiction are counted by place of work (they may live elsewhere). The jobs may differ from those reported in Figure A-6 as the source for the time series is from administrative data, while the cross-sectional data is from a survey.

Figure A-7 shows the balance when comparing jobs to workers, broken down by different wage groups, offering additional insight into local dynamics. A community may offer employment opportunities for relatively low- income workers but have relatively few housing options for those workers. Conversely, it may house residents who are low wage workers but offer few employment opportunities for them. Such relationships may cast extra light on potentially unmet demand for housing in particular price categories. A relative surplus of jobs relative to residents in a given wage category suggests the need to import those workers, while conversely, surpluses of workers in a wage group relative to jobs means the community will export those workers to other jurisdictions. Such flows are not inherently bad, though over time, sub-regional imbalances may appear.

Piedmont has more low-wage jobs (1,253) than low- wage residents (811), where low-wage refers to jobs paying less than \$25,000. At the other end of the wage spectrum, the city has more high-wage residents than high-wage jobs (where high-wage refers to jobs paying more than \$75,000) (see Figure A-7)<sup>2</sup>. The number of workers by wage category was supplied by ABAG and was sourced from the 2019 American Community Survey.





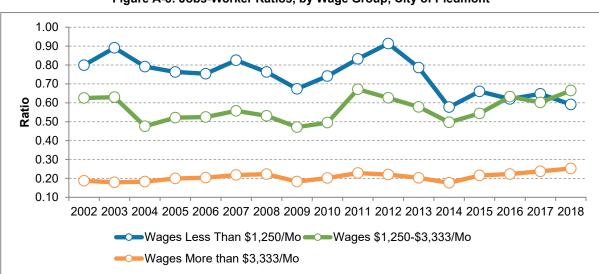
Notes:

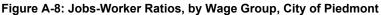
Universe: workers 16 years and over with earnings

Source: ABAG 2021 Pre-certified Housing Needs Data (U.S. Census Bureau, American Community Survey 5-Year Data 2015-2019, B08119, B08519)

<sup>&</sup>lt;sup>2</sup> The source table is top-coded at \$75,000, precluding more fine grained analysis at the higher end of the wage spectrum.

Figure A-8 shows the balance of Piedmont's resident workers to the jobs located there for different wage groups as a ratio instead - a value of 1 means that a city has the same number of jobs in a wage group as it has resident workers - in principle, a balance. Values close to 0 indicate a jurisdiction will need to export workers for jobs in a given wage group. At the regional scale, this ratio is 1.04 jobs for each worker, implying a modest import of workers from outside the Region (see Figure A-8).





#### Notes:

Universe: Jobs in a jurisdiction from unemployment insurance-covered employment (private, state and local government) plus United States Office of Personnel Management-sourced Federal employment

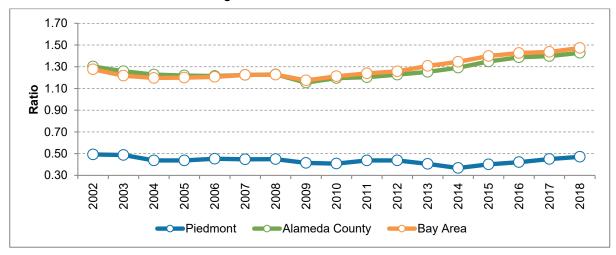
The ratio compares job counts by wage group from two tabulations of LEHD data: Counts by place of work relative to counts by place of residence. See text for details.

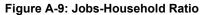
Source: ABAG 2021 Pre-certified Housing Needs Data (U.S. Census Bureau, Longitudinal Employer-Household Dynamics, Workplace Area Characteristics (WAC) files (Jobs); Residence Area Characteristics (RAC) files (Employed Residents), 2010-2018)

Such balances between jobs and workers may directly influence the housing demand in a community. When there is high demand for housing relative to supply at different income levels, workers will compete for a limited supply. As already shown, many Piedmont workers may be unable to afford to live where they work, particularly when housing growth has been in higher income markets. This dynamic not only means many workers will need to prepare for long commutes and time spent on the road, but in the aggregate, it contributes to traffic congestion and time lost for all road users.

If there are more jobs than employed residents, it means a city is relatively jobs-rich, typically also with a high jobs-to-household ratio (over 1.0). The jobs-household ratio in Piedmont has remained fairly constant over time, from 0.49 in 2002 to 0.47 jobs per household in 2018 (see Figure A-9).

Piedmont's ratio is significantly lower than both Alameda County (1.43) and the Region (1.47), suggesting the city has a lower ratio of jobs to housing units relative to the rest of the Bay Area and that while the county and Region are job rich, Piedmont houses more workers than it has jobs to support.





#### Notes:

Universe: Jobs in a jurisdiction from unemployment insurance-covered employment (private, state and local government) plus United States Office of Personnel Management-sourced Federal employment; households in a jurisdiction

The data is tabulated by place of work, regardless of where a worker lives. The source data is provided at the census block level. These are crosswalked to jurisdictions and summarized. The ratio compares place of work wage and salary jobs with households, or occupied housing units. A similar measure is the ratio of jobs to housing units. However, this jobs-household ratio serves to compare the number of jobs in a jurisdiction to the number of housing units that are actually occupied.

Source: ABAG 2021 Pre-certified Housing Needs Data (U.S. Census Bureau, Longitudinal Employer-Household Dynamics, Workplace Area Characteristics (WAC) files (Jobs), 2002-2018; California Department of Finance, E-5 (Households))

In terms of sectoral composition, the largest industry in which Piedmont residents work is Financial & Professional Services, and the largest sector in which Alameda residents work is Health & Educational Services (see Figure A-10). For the Bay Area as a whole, the Health & Educational Services industry employs the most workers.

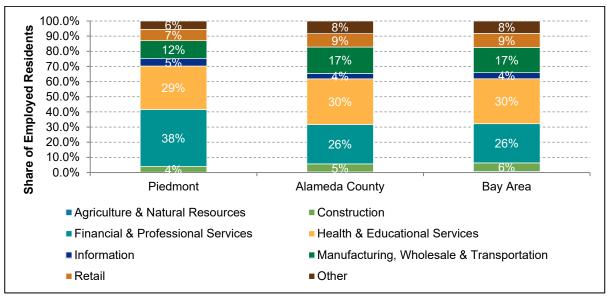


Figure A-10: Resident Employment by Industry

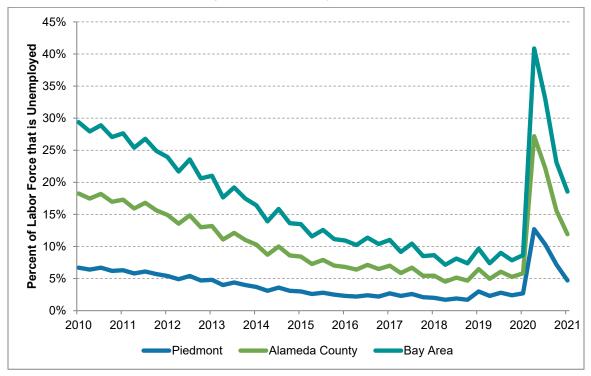
Universe: Civilian employed population age 16 years and over

The data displayed shows the industries in which jurisdiction residents work, regardless of the location where those residents are employed (whether within the jurisdiction or not).

Source: ABAG 2021 Pre-certified Housing Needs Data (U.S. Census Bureau, American Community Survey 5-Year Data (2015-2019), Table C24030)

In Piedmont, there was a two percent decrease in the unemployment rate between January 2010 and January 2021. Jurisdictions throughout the Region experienced a sharp rise in unemployment in 2020 due to impacts related to the COVID-19 pandemic, with a general improvement and recovery in the later months of 2020.

#### Figure A-11: Unemployment Rate



Notes:

Universe: Civilian employed population age 16 years and over

Unemployment rates for the jurisdiction level is derived from larger-geography estimates.

Source: ABAG 2021 Pre-certified Housing Needs Data (California Employment Development Department, Local Area Unemployment Statistics (LAUS), Sub-county areas monthly updates, 2010-2021)

# Section A.3 Household Characteristics

## A.3.1 Household Size

In Piedmont, the largest share of households (32 percent) consists of a household with two people, while the lowest share of households (10 percent) consists of five-or-more persons (renters and owners combined). Three-person households make up 17 percent of the occupied housing stock and four-person households make up 26 percent (see Table A-2). According to the California Department of Finance, Piedmont had an average household size of 2.89 in 2021. For additional information on household size, see Section A.3.2 (Overcrowding) and A.3.4 (Special Housing Needs).

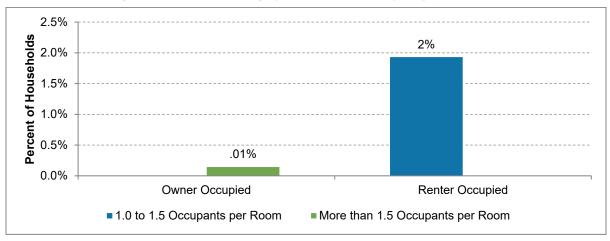
	Owner Occupied	% Owner Occupied	Renter Occupied	% Renter Occupied
1-person household	516	15.3%	111	23.9%
2-person household	1,110	32.9%	101	21.7%
3-person household	593	17.6%	57	12.3%
4-person household	802	23.8%	177	38.1%
5-or-more person household	352	10.4%	19	4.1%
Total occupied housing units	3,373	100.00%	465	100.00%
Source: ABAG 2021 Pre-certified F Community Survey 5-Year Data (2	0		nsus Bureau, .	American

### Table A-2: Household Size, City of Piedmont

## A.3.2 Overcrowding

Overcrowding occurs when the number of people living in a household is greater than the home was designed to hold. There are several different standards for defining overcrowding, but this report uses the Census Bureau definition, which is more than one occupant per room (not including bathrooms or kitchens). Additionally, the Census Bureau considers units with more than 1.5 occupants per room to be severely overcrowded.

Overcrowding is often related to the cost of housing and can occur when demand in a city or Region is high. In many cities, overcrowding is seen more amongst those that are renting, with multiple households sharing a unit to make it possible to stay in their communities. In Piedmont, 0.0 percent of households that rent are severely overcrowded (more than 1.5 occupants per room), compared to 0.1 percent of households that own (see Figure A-12). In Piedmont, 1.9 percent of renters experience moderate overcrowding (1 to 1.5 occupants per room), compared to 0.0 percent for those own.



### Figure A-12: Overcrowding by Tenure and Severity, City of Piedmont

Notes:

Universe: Occupied housing units

The Census Bureau defines an overcrowded unit as one occupied by 1.01 persons or more per room (excluding bathrooms and kitchens), and units with more than 1.5 persons per room are considered severely overcrowded.

Source: ABAG 2021 Pre-certified Housing Needs Data (U.S. Department of Housing and Urban Development (HUD), Comprehensive Housing Affordability Strategy (CHAS) ACS tabulation, 2013-2017 release)

Overall, Piedmont has a lower rate of overcrowding than the rest of the region. Only a small fraction of Piedmont residents face overcrowded conditions, compared to eight percent of Alameda County residents and seven percent of Bay Area residents.

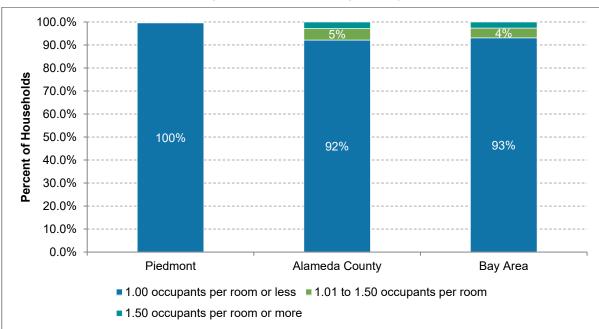
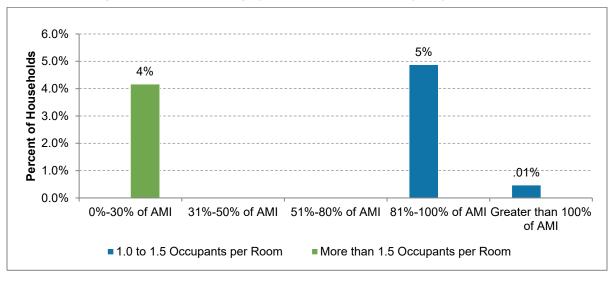


Figure A-13: Overcrowding Severity

The Census Bureau defines an overcrowded unit as one occupied by 1.01 persons or more per room (excluding bathrooms and kitchens), and units with more than 1.5 persons per room are considered severely overcrowded.

Source: ABAG 2021 Pre-certified Housing Needs Data (U.S. Department of Housing and Urban Development (HUD), Comprehensive Housing Affordability Strategy (CHAS) ACS tabulation, 2013-2017 release)

Overcrowding often disproportionately impacts low-income households. 4.2 percent of very lowincome households (below 50 percent AMI) experience severe overcrowding, while 0.5 percent of households earning above 100 percent of the AMI experience this level of overcrowding (see Figure A-14).



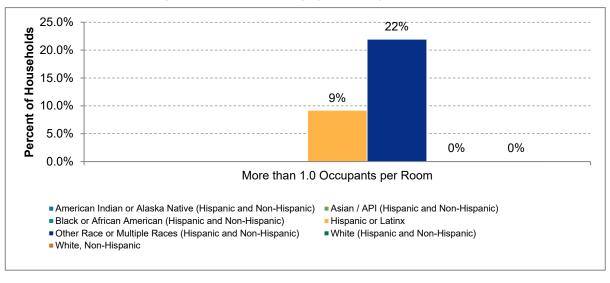


Universe: Occupied housing units

The Census Bureau defines an overcrowded unit as one occupied by 1.01 persons or more per room (excluding bathrooms and kitchens), and units with more than 1.5 persons per room are considered severely overcrowded. Income groups are based on HUD calculations for Area Median Income (AMI). The AMI levels in this chart are based on the HUD metro area where this jurisdiction is located.

Source: ABAG 2021 Pre-certified Housing Needs Data (U.S. Department of Housing and Urban Development (HUD), Comprehensive Housing Affordability Strategy (CHAS) ACS tabulation, 2013-2017 release)

Communities of color are more likely to experience overcrowding and are more likely to experience poverty, financial instability, and housing insecurity. People of Color tend to experience overcrowding at higher rates than White residents. In Piedmont, the racial group with the largest overcrowding rate is "Other Race or Multiple Races (Hispanic and Non-Hispanic)" (see Figure A-15).



### Figure A-15: Overcrowding by Race, City of Piedmont

#### Notes:

#### Universe: Occupied housing units

The Census Bureau defines an overcrowded unit as one occupied by 1.01 persons or more per room (excluding bathrooms and kitchens), and units with more than 1.5 persons per room are considered severely overcrowded. For this table, the Census Bureau does not disaggregate racial groups by Hispanic/Latino ethnicity. However, data for the white racial group is also reported for white householders who are not Hispanic/Latino. Since residents who identify as white and Hispanic/Latino may have very different experiences within the housing market and the economy from those who identify as white and non-Hispanic/Latino, data for multiple white sub-groups are reported here.

The racial/ethnic groups reported in this table are not all mutually exclusive. Therefore, the data should not be summed as the sum exceeds the total number of occupied housing units for this jurisdiction. However, all groups labelled "Hispanic and Non-Hispanic" are mutually exclusive, and the sum of the data for these groups is equivalent to the total number of occupied housing units.

Source: ABAG 2021 Pre-certified Housing Needs Data (U.S. Census Bureau, American Community Survey 5-Year Data (2015-2019), Table B25014)

## A.3.3 Household Income

Household income is a critical component of housing affordability. Income impacts the decision to rent versus own, the size of unit, and the location of housing. Overall, household income in Piedmont is higher than that of Alameda County. Piedmont's median household income in 2019 was \$224,659, which is 126 percent higher than the county's median income of \$99,406. The mean income in Piedmont (\$311,922) is 138.6 percent higher than in Alameda County (\$130,710).

	Piedmont	Alameda County		
Median Income	\$224,659	\$99,406		
Mean Income \$311,922 \$130,710				
Source: ACS 5-year estimates (2019), S1901				

The RHNA includes specific income categories defined by their respective proportion of the county area median income (AMI). Table A-4 defines these income categories.

	% of AMI		
Extremely Low	0-30%		
Very Low	30-50%		
Low	50-80%		
Moderate	80-120%		
Above Moderate >120%			
Source: Department of Housing and Community Development, 2021			

Table A-4: Income Categories as a Percentage of AMI, City of Piedmont

Table A-5 shows the 2021 income limits for these income categories in Alameda County. The above moderate category includes all households earning above the upper limit of the moderate-income category.

Number of Persons in Household:		1	2	3	4	5	6	7	8
	Extremely Low	28,800	32,900	37,000	41,100	44,400	47,700	51,000	54,300
Alameda	Very Low Income	47,950	54,800	61,650	68,500	74,000	79,500	84,950	90,450
County Area Median Income:	Low Income	76,750	87,700	98,650	109,600	118,400	127,150	135,950	144,700
\$125,600	Median Income	87,900	100,500	113,050	125,600	135,650	145,700	155,750	165,800
	Moderate Income	105,500	120,550	135,650	150,700	162,750	174,800	186,850	198,900
Source: Department of Housing and Community Development, 2021									

Table A-5: Alameda County 2021 Annual Income Limits by Household Size

Despite the economic and job growth experienced throughout the Region since 1990, the income gap has continued to widen. California is one of the most economically unequal states in the nation, and the Bay Area has the highest income inequality between high- and low-income households in the State.

In Piedmont, 81.1 percent of households make more than 100 percent of AMI, compared to six percent making less than 30 percent of AMI, which is considered extremely low-income (see Figure A-16). Regionally, more than half of all households make more than 100 percent AMI, while 15 percent make less than 30 percent AMI. Of Piedmont's total households, 13.6 percent are lower income (earning 80 percent of AMI or less), while around 38.5 percent of households in the county and Bay Area are lower income. Many households with multiple wage earners – including food service workers, full-time students, teachers, farmworkers, and healthcare professionals – can fall into lower AMI categories due to relatively stagnant wages in many industries. Examples of occupations in Alameda County where the median wage is less than 80% AMI include, Elementary School Teachers, Middle School Teachers, Child, Family, and School Social Workers and other occupations typically employed by PUSD, the city's largest employer.

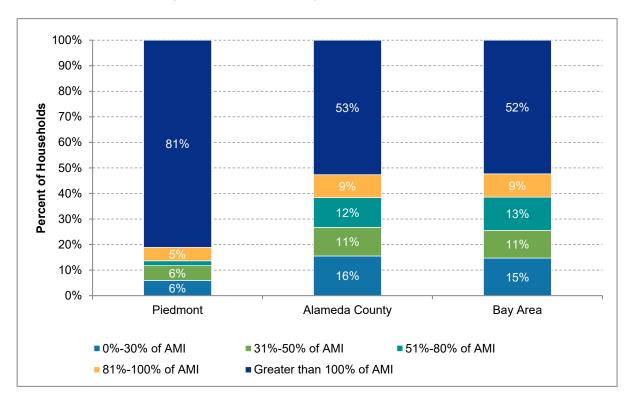


Figure A-16: Households by Household Income Level

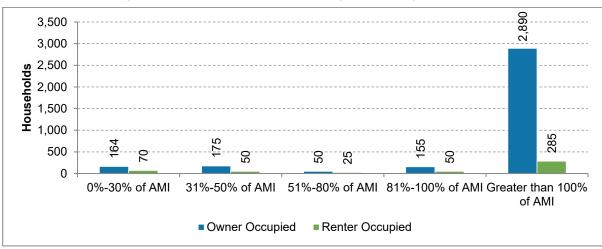
Universe: Occupied housing units

Income groups are based on HUD calculations for Area Median Income (AMI). HUD calculates the AMI for different metropolitan areas, and the nine county Bay Area includes the following metropolitan areas: Napa Metro Area (Napa County), Oakland-Fremont Metro Area (Alameda and Contra Costa Counties), San Francisco Metro Area (Marin, San Francisco, and San Mateo Counties), San Jose-Sunnyvale-Santa Clara Metro Area (Santa Clara County), Santa Rosa Metro Area (Sonoma County), and Vallejo-Fairfield Metro Area (Solano County). The AMI levels in this chart are based on the HUD metro area where this jurisdiction is located. The data that is reported for the Bay Area is not based on a regional AMI but instead refers to the regional total of households in an income group relative to the AMI for the county where that household is located.

Source: ABAG 2021 Pre-certified Housing Needs Data (U.S. Department of Housing and Urban Development (HUD), Comprehensive Housing Affordability Strategy (CHAS) ACS tabulation, 2013-2017 release)

Throughout the region, there are disparities between the incomes of homeowners and renters. Typically, the number of low-income renters greatly outpaces the amount of housing available that is affordable for these households.

In Piedmont, the largest portion of both renters and owners falls in the "Greater than 100 percent of AMI" income group (see Figure A-17). There are no income groups in Piedmont with more renters than owners meaning Piedmont has a higher number of homeowners than renters.





Universe: Occupied housing units

Income groups are based on HUD calculations for Area Median Income (AMI). HUD calculates the AMI for different metropolitan areas, and the nine county Bay Area includes the following metropolitan areas: Napa Metro Area (Napa County), Oakland-Fremont Metro Area (Alameda and Contra Costa Counties), San Francisco Metro Area (Marin, San Francisco, and San Mateo Counties), San Jose-Sunnyvale-Santa Clara Metro Area (Santa Clara County), Santa Rosa Metro Area (Sonoma County), and Vallejo-Fairfield Metro Area (Solano County).

Source: ABAG 2021 Pre-certified Housing Needs Data (U.S. Department of Housing and Urban Development (HUD), Comprehensive Housing Affordability Strategy (CHAS) ACS tabulation, 2013-2017 release)

## A.3.4 Special Housing Needs

## **Large Families**

Large households (five or more persons) often have different housing needs than smaller households. If a city's housing stock does not include units with enough bedrooms, large households could end up living in overcrowded conditions and/or overpaying for housing. Of all households in Piedmont, 9.6 percent or 371 households, are considered large households.

As noted in Table A-2, above, a majority (94.9 percent) of large households in Piedmont live in owner-occupied housing. About 10 percent of households in Piedmont are large, five or more person households, which is similar to the household composition of the county and Region (11 percent large households). In 2017, no large households in Piedmont were classified as very low-income, earning less than 50 percent of AMI (see Figure A-19). Furthermore, only 0.1 percent of owner-occupied households are overcrowded (see Section A.3.2 – Overcrowding), indicating overpayment and overcrowding are not an issue for large households in Piedmont.

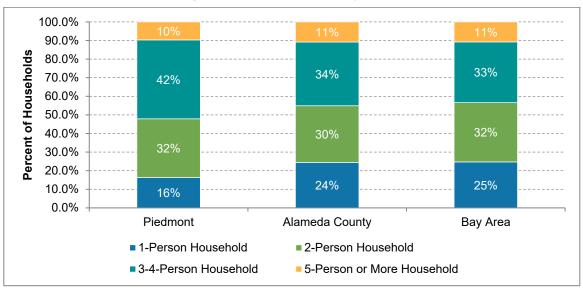
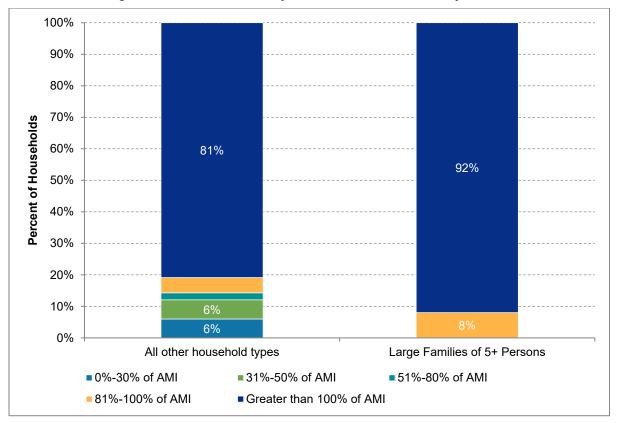


Figure A-18: Household Size by Tenure

Universe: Occupied housing units

Source: ABAG 2021 Pre-certified Housing Needs Data (U.S. Census Bureau, American Community Survey 5-Year Data (2015-2019), Table B25009)





The unit sizes available in a community affect the households that can access that community. Large families are generally served by housing units with three or more bedrooms, of which there are 3,374 units, or 88 percent of all units in Piedmont (see Table A-6). Among these large units with three or more bedrooms, 8.9 percent are renter-occupied, and 91.1 percent are owner-occupied (see Figure A-20). Compared to the number of large households, the housing mix of Piedmont is considered adequate to accommodate larger household sizes. However, the limited supply of rental housing for large families is a constraint which can be partially addressed by the City's programs to increase housing opportunities in Zones A, B, C, and D, and target housing production.

Number of Bedrooms	Owner Occupied	Renter Occupied		
0 Bedrooms	11	0		
1 Bedrooms	53	30		
2 Bedrooms	236	134		
3-4 Bedrooms	2,589	239		
5 Or More Bedrooms	484	62		
Totals	3,373	465		
Source: Department of Housing and Community Development, 2021				

Table A-6: Housing Units by Number of Bedrooms, City of Piedmont

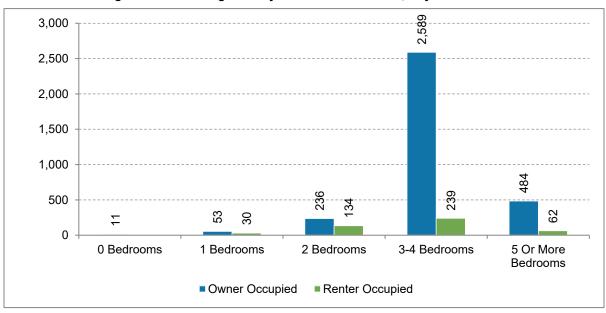


Figure A-20: Housing Units by Number of Bedrooms, City of Piedmont

Notes:

Universe: Housing units

Source: ABAG 2021 Pre-certified Housing Needs Data (U.S. Census Bureau, American Community Survey 5-Year Data (2015-2019), Table B25042)

## **Senior Households**

Senior households often experience a combination of factors that can make accessing or keeping housing affordable a challenge. They frequently live on fixed incomes and are more likely to have disabilities, chronic health conditions, and/or reduced mobility.

Seniors who rent may be at even greater risk for housing challenges than those who own, due to housing cost differences between these groups. In Piedmont, 34 percent of senior renters are extremely low-income (earning 0-30 percent of the AMI), compared to only 5 percent of senior owners. A majority of seniors, both renters and owners, earn more than 100 percent of the AMI (see Figure A-21). However, extremely low- and very low-income seniors (both renters and owners) are more likely to be cost burdened compared to higher earning seniors, with 90 percent of seniors in these income categories overpaying for housing. See Table A-7.

Income Level	0%-30% of Income Used for Housing	30%-50% of Income Used for Housing	50%+ of Income Used for Housing
0%-30% of AMI	10	0	100
31%-50% of AMI	10	35	60
51%-80% of AMI	25	40	0
81%-100% of AMI	45	55	25
Greater than 100% of AMI	855	145	4
Totals	945	275	189
Source: ABAG 2021 Pre-	-certified Housing Needs Data	1	

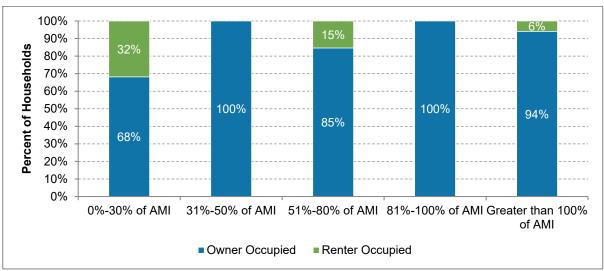


Figure A-21: Senior Households by Income and Tenure, City of Piedmont

#### Universe: Senior households

For the purposes of this graph, senior households are those with a householder who is aged 62 or older. Income groups are based on HUD calculations for Area Median Income (AMI). HUD calculates the AMI for different metropolitan areas, and the nine county Bay Area includes the following metropolitan areas: Napa Metro Area (Napa County), Oakland-Fremont Metro Area (Alameda and Contra Costa Counties), San Francisco Metro Area (Marin, San Francisco, and San Mateo Counties), San Jose- Sunnyvale-Santa Clara Metro Area (Santa Clara County), Santa Rosa Metro Area (Sonoma County), and Vallejo-Fairfield Metro Area (Solano County).

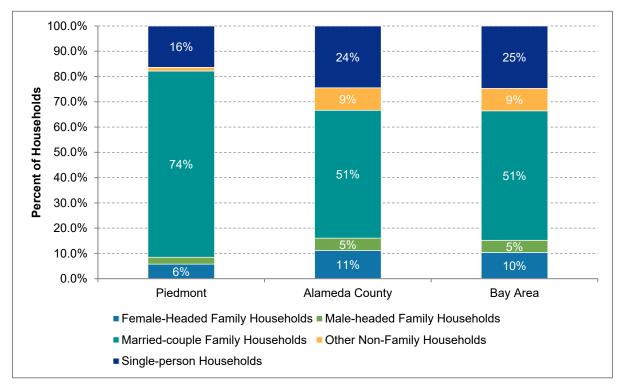
Source: ABAG 2021 Pre-certified Housing Needs Data (U.S. Department of Housing and Urban Development (HUD), Comprehensive Housing Affordability Strategy (CHAS) ACS tabulation, 2013-2017 release)

There are no senior living facilities in Piedmont. Given the cost burden experienced most acutely by senior renters, the City has proposed several Housing Element programs which aim to address the needs of renters and senior households and increase the amount of housing which can better serve them. These include:

- Program 2.B (Availability of Small Homes)
- Program 3.F (Incentives for Rent-Restricted ADUs)
- Program 4.Q (Parking Reductions for Persons with Disabilities, Seniors, and Other Housing Types)
- Program 5.A (Shared Housing Publicity and Media Initiative)
- Program 5.B (Shared Housing Matching Services)
- Program 5.H (Housing for Extremely Low-Income Individuals and Households)

## Female-headed Households

Households headed by one person are often at greater risk of housing insecurity, particularly female-headed households, who may be supporting children or a family with only one income. In Piedmont, the largest proportion of households is "Married-couple Family Households" at 73.7 percent of total, followed by "Single person (no children) Households" at 16 percent, while Female-Headed Family Households make up only 5.8 percent of all households (see Figure A-22).



### Figure A-22: Household Type

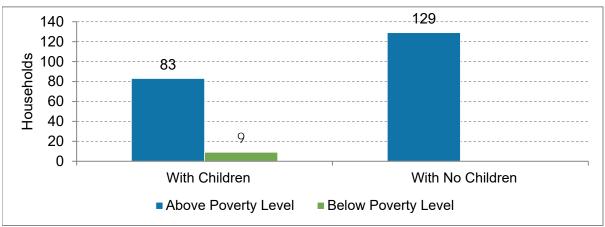
## Notes:

For data from the Census Bureau, a "family household" is a household where two or more people are related by birth, marriage, or adoption. "Non-family households" are households of one person living alone, as well as households where none of the people are related to each other.

Source: ABAG 2021 Pre-certified Housing Needs Data (U.S. Census Bureau, American Community Survey 5-Year Data (2015-2019), Table B11001)

Female-headed households with children may face particular housing challenges, with pervasive gender inequality resulting in lower wages for women. Moreover, the added cost and need for childcare can make finding a home that is affordable more challenging.

Of the 212 female-headed households in Piedmont, 92 have children and 9.8 percent of these families fall below the federal poverty line. No female-headed households without children live in poverty (see Figure A-23).





The Census Bureau uses a federally defined poverty threshold that remains constant throughout the country and does not correspond to Area Median Income.

Source: ABAG 2021 Pre-certified Housing Needs Data (U.S. Census Bureau, American Community Survey 5-Year Data (2015-2019), Table B17012)

There are no housing facilities in Piedmont which serve single parent households specifically, however, to address this population the City targets housing production, increasing housing affordability, and allowing more ADUs with more than one bedroom. To assist the handful of female-headed households with children that are living below the poverty level in Piedmont, the following Housing Element programs are proposed:

- Program 5.I (Housing for Extremely Low-Income Families)
- Program 1.B: Market-Rate Accessory Dwelling Units
- Program 1.E: Require ADUs for New Single-Family Residence Construction
- Program 1.M: Manufactured and Mobile Home
- Program 3.B: Increase Number of Legal Accessory Dwelling Units
- Program 3.C: Monitoring Accessory Dwelling Unit Missed Opportunities
- Program 3.D: Monitoring Additional ADU Development Opportunities
- Program 3.E: Affordable Housing Fund
- Program 3.F: Incentives for Rent-Restricted ADUs
- Program 3.H: Monitor ADU Occupancy/Affordability

## **Persons with Disabilities**

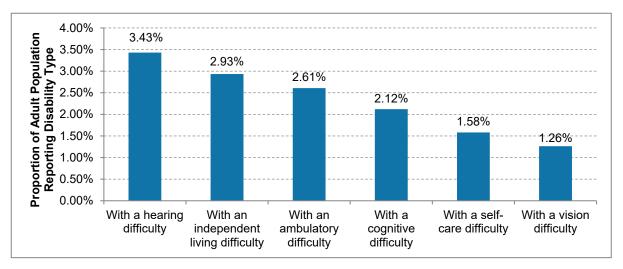
Persons with disabilities face additional housing challenges. Encompassing a broad group of individuals living with a variety of physical, cognitive and sensory impairments, many people with

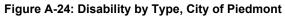
disabilities live on fixed incomes and are in need of specialized care, yet often rely on family members for assistance due to the high cost of care.

When it comes to housing, people with disabilities are not only in need of affordable housing but accessibly designed housing, which offers greater mobility and opportunity for independence.

Unfortunately, the need typically outweighs what is available, particularly in a housing market with such high demand. People with disabilities are at a high risk for housing insecurity, homelessness, and institutionalization, particularly when they lose caregivers (such as parents or family members) due to aging. Figure A-24 shows the rates at which different disabilities are present among residents of Piedmont. Overall, 808 persons, or 7.1 percent of people in Piedmont, have a disability of any kind.

State law also requires Housing Elements to examine the housing needs of people with developmental disabilities. Developmental disabilities are defined as severe, chronic, and attributed to a mental or physical impairment that begins before a person turns 18 years old. This can include Down's Syndrome, autism, epilepsy, cerebral palsy, and mild to severe mental retardation. Some people with developmental disabilities are unable to work, rely on Supplemental Security Income, and live with family members. In addition to their specific housing needs, they are at increased risk of housing insecurity after an aging parent or family member is no longer able to care for them.





### Notes:

Universe: Civilian noninstitutionalized population 18 years and over

These disabilities are counted separately and are not mutually exclusive, as an individual may report more than one disability. These counts should not be summed. The Census Bureau provides the following definitions for these disability types: Hearing difficulty: deaf or has serious difficulty hearing. Vision difficulty: blind or has serious difficulty seeing even with glasses. Cognitive difficulty: has serious difficulty concentrating, remembering, or making decisions. Ambulatory difficulty: has serious difficulty walking or climbing stairs. Self-care difficulty: has difficulty

dressing or bathing. Independent living difficulty: has difficulty doing errands alone such as visiting a doctor's office or shopping.

Source: ABAG 2021 Pre-certified Housing Needs Data (U.S. Census Bureau, American Community Survey 5-Year Data (2015-2019), Table B18102, Table B18103, Table B18104, Table B18105, Table B18106, Table B18107)

In Piedmont, of the 43 people with a developmental disability, children under the age of 18, make up 51.2 percent, while adults account for 48.8 percent (see Table A-8). The most common living arrangement for individuals with developmental disabilities in Piedmont is the home of a parent, family member, or guardian (see Table A-9).

### Table A-8: Population with Developmental Disabilities by Age, City of Piedmont

Age Group	Number of People with a Developmental Disability		
Age Under 18	22		
Age 18+	21		

Notes:

Universe: Population with developmental disabilities

The California Department of Developmental Services is responsible for overseeing the coordination and delivery of services to more than 330,000 Californians with developmental disabilities including cerebral palsy, intellectual disability, Down syndrome, autism, epilepsy, and related conditions. The California Department of Developmental Services provides ZIP code level counts. To get jurisdiction-level estimates, ZIP code counts were crosswalked to jurisdictions using census block population counts from Census 2010 SF1 to determine the share of a ZIP code to assign to a given jurisdiction.

Source: ABAG 2021 Pre-certified Housing Needs Data (California Department of Developmental Services, Consumer Count by California ZIP Code and Age Group (2020))

### Table A-9: Population with Developmental Disabilities by Residence, City of Piedmont

Residence Type	Number of People with a Developmental Disability
Home of Parent/Family/Guardian	34
Independent/Supported Living	4
Community Care Facility	3
Other	2
Foster/Family Home	1
Intermediate Care Facility	0
Notes:	·
· · · ·	esponsible for overseeing the coordination and delivery of services to ilities including cerebral palsy, intellectual disability, Down syndrome,

more than 330,000 Californians with developmental disabilities including cerebral palsy, intellectual disability, Down syndrome, autism, epilepsy, and related conditions. The California Department of Developmental Services provides ZIP code level counts. To get jurisdiction-level estimates, ZIP code counts were crosswalked to jurisdictions using census block population counts from [Census 2010 SF1 to determine the share of a ZIP code to assign to a given jurisdiction.

Source: ABAG 2021 Pre-certified Housing Needs Data (California Department of Developmental Services, Consumer Count by California ZIP Code and Residence Type (2020))

There are no care facilities for persons with disabilities in Piedmont. Because persons with disabilities may experience additional challenges finding appropriate housing and related care, persons with disabilities are the target of several Housing Element programs, including:

- Program 4.N (Allow Transitional and Supportive Housing By-Right in Zones that Allow Residential Uses)
- Program 4.P (Residential Care Facilities)
- Program 4.Q (Parking Reductions for Persons with Disabilities, Seniors, and Other Housing Types)
- Program 5.D (Accommodations for Disabled Persons)
- Program 5.J (Developmentally Disabled Residents)
- Program 5.L (Definition of Family)

## **Residents Living Below the Poverty Level**

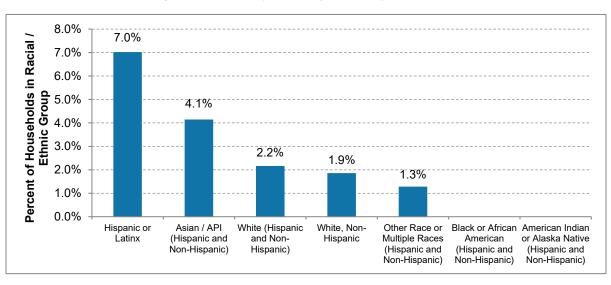
The federal poverty level is an estimate of the minimum annual income a household would need to pay for essentials, such as food, housing, clothes, and transportation. This level considers the number of people in a household, their income, and the State in which they live. In Piedmont, 2.4 percent of the total population (275 people) experience poverty, a significant number, but less than half the rate of poverty compared to Alameda County residents (9.9 percent).

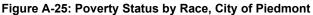
### Table A-10: Poverty Status

	Piedmont	Alameda County	
% of Population Below Poverty Level	2.4%	9.9%	
Source: ACS 5-year estimates (2019), S1701			

As mentioned above, female-headed households with children experience poverty at a disproportionate rate than those without children or the overall population, with 9.8 percent of female-headed households with children living below the federal poverty level in Piedmont.

People of Color are more likely to experience poverty and financial instability as a result of federal and local housing policies that have historically excluded them from the same opportunities extended to White residents. These economic disparities also leave communities of color at higher risk for housing insecurity, displacement, or homelessness. In Piedmont, Hispanic or Latino residents experience the highest rates of poverty, followed by Asian/Asian Pacific Islander (Hispanic and Non-Hispanic) (see Figure A-25).





Universe: Population for whom poverty status is determined

The Census Bureau uses a federally defined poverty threshold that remains constant throughout the country and does not correspond to Area Median Income. For this table, the Census Bureau does not disaggregate racial groups by Hispanic/Latino ethnicity. However, data for the white racial group is also reported for white householders who are not Hispanic/Latino. Since residents who identify as white and Hispanic/Latino may have very different experiences within the housing market and the economy from those who identify as white and non-Hispanic/Latino, data for multiple white sub-groups are reported here. The racial/ethnic groups reported in this table are not all mutually exclusive. Therefore, the data should not be summed as the sum exceeds the population for whom poverty status is determined for this jurisdiction. However, all groups labelled "Hispanic and Non-Hispanic" are mutually exclusive, and the sum of the data for these groups is equivalent to the population for whom poverty status is determined.

Source: ABAG 2021 Pre-certified Housing Needs Data (U.S. Census Bureau, American Community Survey 5-Year Data (2015-2019), Table B17001(A-I))

Given the disproportionate housing cost burden experienced by lower-income households in Piedmont, the following Housing Element programs are designed to support them:

- Program 2.B (Availability of Small Homes)
- Program 3.A (Affordable Accessory Dwelling Unit Public Information Campaign)
- Program 3.E (Affordable Housing Fund)
- Program 3.F (Incentives for Rent-Restricted ADUs)
- Program 3.G (Inclusionary Housing)
- Program 4.L (Allow Parking Reductions for Multi-Family, Mixed-Use, and Affordable Projects)
- Program 4.S (Prioritize Sewer Hookups for Residential Development for Lower-Income Housing)
- Program 5.A (Shared Housing Publicity and Media Initiative)
- Program 5.B (Shared Housing Matching Services)

- Program 5.C (Assistance to Nonprofit Developers)
- Program 5.H (Housing for Extremely Low-Income Individuals and Households)
- Program 5.I (Housing for Extremely Low-Income Families)
- Program 5.K (Transitional and Supportive Housing for Extremely Low-Income Residents)

## Farmworkers

Across the State, housing for farmworkers has been recognized as an important and unique concern. Agriculture remains an important economic engine as well as a sector that employed many low wage workers. Farmworkers generally receive wages that are considerably lower than other jobs and may have temporary and changing housing needs. Finding decent and affordable housing can be challenging, particularly in the current housing market. Over the past two decades, there has been a shift to a more permanent workforce for many farms, which has shifted the bulk of the housing need from seasonal housing for migrant workers to permanently affordable housing for low wage working families. Because of the nature of housing is no longer solely a rural issue. Farmworker populations have declined while at the same time trends for farmworkers have resulted in longer commutes (75 miles on average per the USDA) for this population.

As a result, there is not an explicit need for housing for farmworkers and their families. Other housing types promoted in the Housing Element, such as housing for low-income households and multi-family housing, can also serve farmworkers.

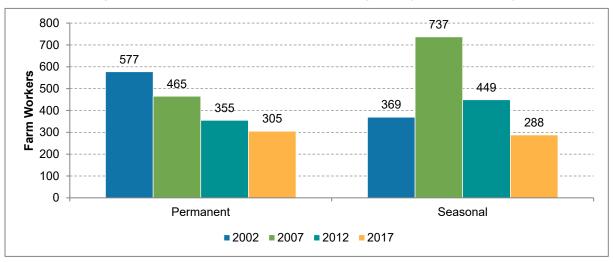
In Piedmont, there were no reported students of migrant workers in the 2019-20 school year. The trend for the Region for the past few years has been an overall decline of 2.4 percent in the number of migrant worker students since the 2016-17 school year. The change at the county level is a 9.6 percent decrease in the number of migrant worker students since the 2016-17 school year (see Table A-11).

According to the U.S. Department of Agriculture Census of Farmworkers, the number of permanent farm workers in Alameda County has decreased since 2002, totaling 305 in 2017. The number of seasonal farm workers has also decreased, totaling 288 in 2017 (see Figure A-26).

Academic Year	Piedmont	Alameda County	Bay Area
2016-17	0	874	4,630
2017-18	0	1,037	4,607
2018-19	0	785	4,075
2019-20	0	790	3,976
Notes: Universe: Total number of undup schools	licated primary and short-term en	rollments within the academic year (July	1 to June 30), public

 Table A-11: Migrant Worker Student Population

schools The data used for this table was obtained at the school site level, matched to a file containing school locations, geocoded and Source: ABAG 2021 Pre-certified Housing Needs Data (California Department of Education, California Longitudinal Pupil Achievement Data System (CALPADS), Cumulative Enrollment Data (Academic Years 2016-2017, 2017-2018, 2018-2019, 2019-2020))





Notes:

Universe: Hired farm workers (including direct hires and agricultural service workers who are often hired through labor contractors)

Farm workers are considered seasonal if they work on a farm less than 150 days in a year, while farm workers who work on a farm more than 150 days are considered to be permanent workers for that farm.

Source: ABAG 2021 Pre-certified Housing Needs Data (U.S. Department of Agriculture, Census of Farmworkers (2002, 2007, 2012, 2017), Table 7: Hired Farm Labor)

## **People Experiencing Homelessness**

Homelessness remains an urgent challenge in many communities across California, reflecting a range of social, economic, and psychological factors. The Bay Area has some of the highest housing costs in the world, and an increasing number of low-income residents experiencing housing insecurity have found themselves unhoused as a result, either temporarily or long-term. Addressing the specific housing needs for the unhoused population remains a priority throughout the Region, particularly since homelessness is disproportionately experienced by People of Color, people with disabilities, those struggling with addiction, and those dealing with traumatic life circumstances.

The Alameda County Point-in-Time (PIT) Count is a census and survey that identifies the sheltered and unsheltered homeless population. While the PIT Count is normally conducted every two years, the 2021 count was delayed to 2022 due to the COVID-19 pandemic. The 2022 PIT Count was conducted on February 22, 2022. Between 2019 and 2022, Alameda County saw a 22 percent increase in overall homelessness, growing from 8,022 individuals in 2019 to 9,747 individuals in 2022, and a 53 percent increase in the unhoused population, (see Table A-12).

-			-
	2019	2022	Percent Change
Shelter Status	·		
Sheltered	6,312	7,135	+13%
Unsheltered	1,710	2,612	+53%
Total	8,022	9,747	+22%
Subpopulation	1		
Persons in Families with Children	524	844	+61%
Unaccompanied Children and Transition-Age Youth	731	832	+14%
Chronically Homeless	2,236	2,728	+22%
Veterans	692	550	-21%
Adults with Serious Mental Illness	2,590	2,348	-9%
Adults with HIV/AIDS	207	98	-53%

Table A-12: Homelessness by Shelter Status and Subpopulation, Alameda County

PIT Count provides a count of sheltered and unsheltered homeless persons on a single night during. Source: 2022 Alameda County Homeless Count and Survey Comprehensive Report

The PIT count also includes a breakdown of the homeless population by jurisdiction. No unsheltered individuals were recorded as living in Piedmont in 2017 or 2019. In 2022, 42 unsheltered homeless individuals were recorded in the City, representing less than one percent of unsheltered individuals in Alameda County. Broken down by location, four (10 percent) were living in a tent, nine (21 percent) in a car/van, 14 (33 percent) in an RV, and 15 (36 percent) on the street/outside.

As noted above, People of Color are more likely to experience poverty and financial instability as a result of federal and local housing policies that have historically excluded them from the same opportunities extended to white residents. Consequently, People of Color are often disproportionately impacted by homelessness, particularly Black residents of the Bay Area.

In Alameda County, Black or African American (Hispanic and Non-Hispanic) residents represent the largest proportion of residents experiencing homelessness and account for 47.3 percent of the homeless population, while only making up 10.6 percent of the overall population (see Figure A-27).

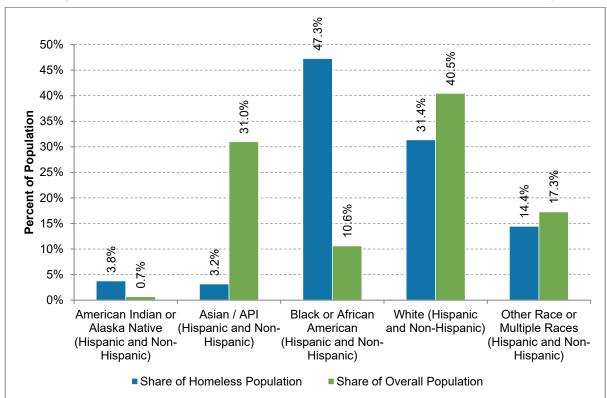


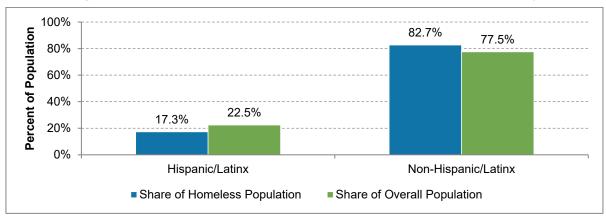
Figure A-27: Racial Group Share of General and Homeless Populations, Alameda County

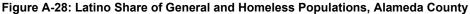
Universe: Population experiencing homelessness

This data is based on Point-in-Time (PIT) information provided to HUD by CoCs in the application for CoC Homeless Assistance Programs. The PIT Count provides a count of sheltered and unsheltered homeless persons on a single night during the last ten days in January. Each Bay Area county is its own CoC, and so the data for this table is provided at the county-level. Per HCD's requirements, jurisdictions will need to supplement this county-level data with local estimates of people experiencing homelessness. HUD does not disaggregate racial demographic data by Hispanic/Latino ethnicity for people experiencing homelessness. Instead, HUD reports data on Hispanic/Latino ethnicity for people experiencing homelessness in a separate table. Accordingly, the racial group data listed here includes both Hispanic/Latino and non-Hispanic/Latino individuals.

Source: ABAG 2021 Pre-certified Housing Needs Data (U.S. Department of Housing and Urban Development (HUD), Continuum of Care (CoC) Homeless Populations and Subpopulations Reports (2019); U.S. Census Bureau, American Community Survey 5-Year Data (2015-2019), Table B01001(A-I))

In Alameda County, Latino residents represent 17.3 percent of the population experiencing homelessness, while Latino residents comprise 22.5 percent of the general population (see Figure A-28).



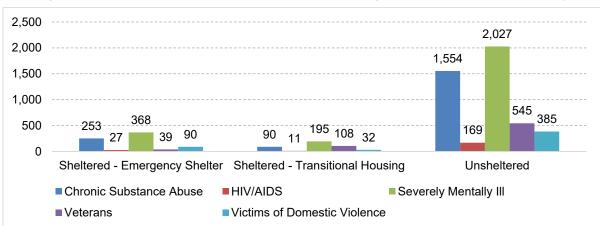


Universe: Population experiencing homelessness

This data is based on Point-in-Time (PIT) information provided to HUD by CoCs in the application for CoC Homeless Assistance Programs. The PIT Count provides a count of sheltered and unsheltered homeless persons on a single night during the last ten days in January. Each Bay Area county is its own CoC, and so the data for this table is provided at the county-level. Per HCD's requirements, jurisdictions will need to supplement this county-level data with local estimates of people experiencing homelessness. The data from HUD on Hispanic/Latino ethnicity for individuals experiencing homelessness does not specify racial group identity. Accordingly, individuals in either ethnic group identity category (Hispanic/Latino or non-Hispanic/Latino) could be of any racial background.

Source: ABAG 2021 Pre-certified Housing Needs Data (U.S. Department of Housing and Urban Development (HUD), Continuum of Care (CoC) Homeless Populations and Subpopulations Reports (2019); U.S. Census Bureau, American Community Survey 5-Year Data (2015-2019), Table B01001(A-I))

Many of those experiencing homelessness are dealing with severe health and safety issues – including mental illness, substance abuse, and domestic violence – that are potentially life threatening and require additional assistance. In Alameda County, homeless individuals are commonly challenged by severe mental illness, with 2,590 reporting this condition (see Figure A-29). Of those, 78.3 percent are unsheltered, further adding to the challenge of supporting these individuals as it may be difficult to provide regular care or access to vital services.





#### Universe: Population experiencing homelessness

This data is based on Point-in-Time (PIT) information provided to HUD by CoCs in the application for CoC Homeless Assistance Programs. The PIT Count provides a count of sheltered and unsheltered homeless persons on a single night during the last ten days in January. Each Bay Area County is its own CoC, and so the data for this table is provided at the county-level. Per HCD's requirements, jurisdictions will need to supplement this county-level data with local estimates of people experiencing homelessness. These challenges/characteristics are counted separately and are not mutually exclusive, as an individual may report more than one challenge/characteristic. These counts should not be summed.

Source: ABAG 2021 Pre-certified Housing Needs Data (U.S. Department of Housing and Urban Development (HUD), Continuum of Care (CoC) Homeless Populations and Subpopulations Reports (2019))

In Piedmont, there were no reported students experiencing homeless in the 2019-20 school year. By comparison, Alameda County has seen a 18.7 percent decrease in the population of students experiencing homelessness since the 2016-17 school year, and the Bay Area population of students experiencing homelessness decreased by 8.5 percent. During the 2019-2020 school year, there were still 13,718 students experiencing homelessness throughout the Region, adding undue burdens on learning and thriving, with the potential for longer term negative effects.

Academic Year	Piedmont	Alameda County	Bay Area
2016-17	0	3,531	14,990
2017-18	0	3,309	15,142
2018-19	0	3,182	15,427
2019-20	0	2,870	13,718

### Table A-13: Students in Local Public Schools Experiencing Homelessness

Notes:

Universe: Total number of unduplicated primary and short-term enrollments within the academic year (July 1 to June 30), public schools

The California Department of Education considers students to be homeless if they are unsheltered, living in temporary shelters for people experiencing homelessness, living in hotels/motels, or temporarily doubled up and sharing the housing of other persons due to the loss of housing or economic hardship. The data used for this table was obtained at the school site level, matched to a file containing school locations, geocoded and assigned to jurisdiction, and finally summarized by geography.

Source: ABAG 2021 Pre-certified Housing Needs Data (California Department of Education, California Longitudinal Pupil Achievement Data System (CALPADS), Cumulative Enrollment Data (Academic Years 2016-2017, 2017-2018, 2018-2019, 2019-2020))

## **Emergency Shelters/Transitional Housing**

At this time, there are currently no emergency shelters or shelters for domestic violence victims located in Piedmont. Appendix C (Housing Constraints) describes how the City regulates emergency shelters and transitional and supportive housing.

## **Resources for People Experiencing Homelessness**

The Alameda County Continuum of Care (CoC), whose lead agency is EveryOne Home, is a network of private and public sector homeless service providers, designed to promote communitywide planning and the strategic use of resources to address homelessness. EveryOne Home manages the county's coordinated entry service to ensure equitable access to services for persons experiencing homelessness. The CoC seeks to improve access to and effect utilization of mainstream programs by people who are experiencing or are at-risk of becoming homeless. These services include emergency shelters, transitional and permanent housing, homeless prevention rental assistance, and general wraparound supportive services. Additionally, the CoC seeks to improve and expand the collection of data across the county, develops performance measurements, and allows for each community to tailor its program to the particular strengths and challenges within that community.

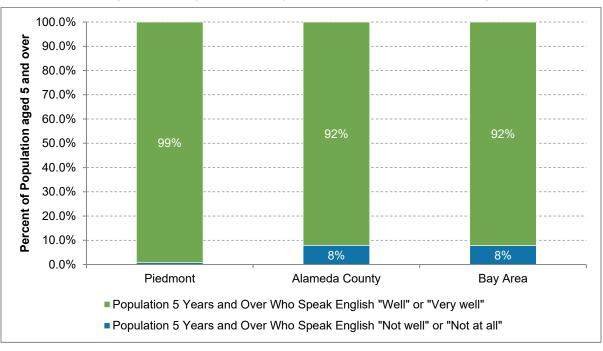
To address the growing need for housing and services to support homeless individuals in Piedmont, the following Housing Element programs are proposed:

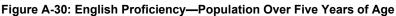
- Program 4.N (Allow Transitional and Supportive Housing by Right in Zones that Allow Residential Uses)
- Program 4.O (Allow Low Barrier Navigation Centers by Right in Zones that Allow Residential Uses)
- Program 4.T (Establish Standards for Emergency Shelters)
- Program 4.V (Emergency Shelters as an Accessory Use)
- Program 5.E (Housing Support for Families in Crisis)
- Program 5.F (EveryOne Home)
- Program 5.H (Housing for Extremely Low-Income Individuals and Households)
- Program 5.I (Housing for Extremely Low-Income Families)
- Program 5.K (Transitional and Supportive Housing for Extremely Low-Income Residents)

## **Non-English Speakers**

California adopted a bilingual state constitution in 1849<sup>3</sup> and has long been an immigration gateway to the United States, which means that many languages are spoken throughout the Bay Area. Since learning a new language is universally challenging, it is not uncommon for residents who have immigrated to the United States to have limited English proficiency. This limit can lead to additional disparities if there is a disruption in housing, such as an eviction, because residents might not be aware of their rights or they might be wary to engage due to immigration status concerns.

In Piedmont, 0.8 percent of residents 5 years and older identify as speaking English not well or not at all, which is below the proportion for Alameda County. Throughout the Region the proportion of residents 5 years and older with limited English proficiency is 8 percent.





Notes:

Universe: Population 5 years and over

Source: ABAG 2021 Pre-certified Housing Needs Data (U.S. Census Bureau, American Community Survey 5-Year Data (2015-2019), Table B16005)

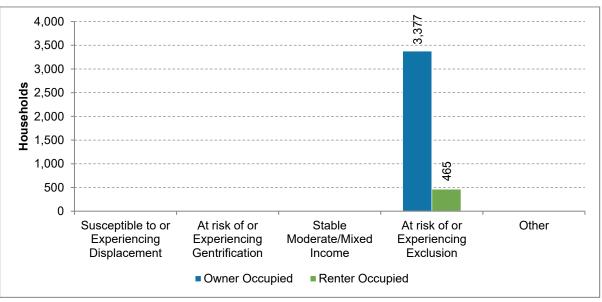
<sup>&</sup>lt;sup>3</sup> The provision for bilingual publication of laws, decrees and regulations was removed in the subsequent California Constitution of 1878

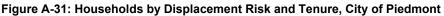
## A.3.5 Displacement

Because of increasing housing prices, displacement is a major concern in the Bay Area. Displacement, also called "gentrification", has the most severe impacts on low- and moderate-income residents. When individuals or families are forced to leave their homes and communities, they also lose their support network.

The University of California, Berkeley has mapped all neighborhoods in the Bay Area, identifying their risk for displacement. They find that in Piedmont, no households live in neighborhoods that are susceptible to or experiencing displacement and none live in neighborhoods at risk of or undergoing gentrification.

Equally important, some neighborhoods in the Bay Area do not have housing appropriate for a broad section of the workforce. UC Berkeley estimates that 100.0 percent of households in Piedmont live in neighborhoods where low-income households are likely to be excluded due to prohibitive housing costs.





### Notes:

Universe: Households

Displacement data is available at the census tract level. Staff aggregated tracts up to jurisdiction level using census 2010 population weights, assigning a tract to jurisdiction in proportion to block level population weights. Total household count may differ slightly from counts in other tables sourced from jurisdiction level sources. Categories are combined as follows for simplicity: At risk of or Experiencing Exclusion: At Risk of Becoming Exclusive; Becoming Exclusive; Stable/Advanced Exclusive At risk of or Experiencing Gentrification: At Risk of Gentrification; Early/Ongoing Gentrification; Advanced Gentrification Stable Moderate/Mixed Income: Stable Moderate/Mixed Income Susceptible to or Experiencing Displacement: Low- Income/Susceptible to Displacement; Ongoing Displacement Other: High Student Population; Unavailable or Unreliable Data.

Source: ABAG 2021 Pre-certified Housing Needs Data (Urban Displacement Project for classification, American Community Survey 5-Year Data (2015-2019), Table B25003 for tenure)

# Section A.4 Housing Stock Characteristics

## A.4.1 Housing Type and Vacancy

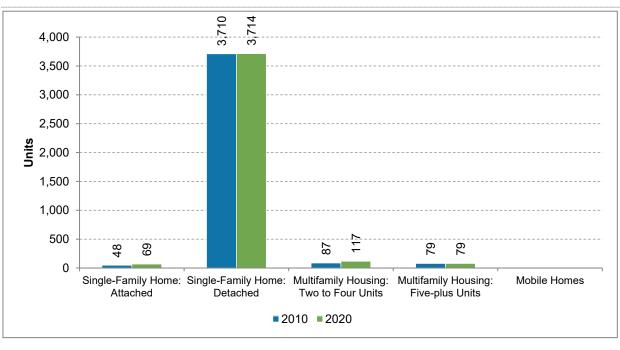
In recent years, most housing produced in the Region and across the State consisted of singlefamily homes and larger multi-unit buildings. However, some households are increasingly interested in "missing middle housing" – including duplexes, triplexes, townhomes, cottage clusters and accessory dwelling units (ADUs). These housing types may open up more options across incomes and tenure, from young households seeking homeownership options to seniors looking to downsize and age-in-place.

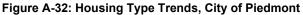
The housing stock of Piedmont in 2020 was made up of 93.3 percent single-family detached homes, 1.7 percent single family attached homes, 2.9 percent multifamily homes with 2 to 4 units, 2.0 percent multifamily homes with 5 or more units, and no mobile homes.

	2010	2020	Change (in Units)	% Change
Single-Family Home: Attached	48	69	21	43.8%
Single-Family Home: Detached	3,710	3,714	4	0.1%
Multifamily Housing: Two to Four Units	87	117	30	34.5%
Multifamily Housing: Five- plus Units	79	79	00	0.0%
Mobile Homes	0	0	0	N/A
Total	3,924	3,979	55	1.4%

### Table A-14: Housing Type Trends, City of Piedmont

In Piedmont, the housing type that experienced the most growth between 2010 and 2020 was Multifamily Housing: Two to Four Units (see Figure A-32). The City of Piedmont counts ADU production as multi-family (2-4 units) or single family attached when reporting new construction to the Department of Finance (DoF). This likely accounts for the higher-than-expected estimates of multi-family and single-family attached construction since 2010. There may be other errors present in the DoF data. The City of Piedmont has reported there have been 7 single family attached and no multi-family housing units constructed since 2010.



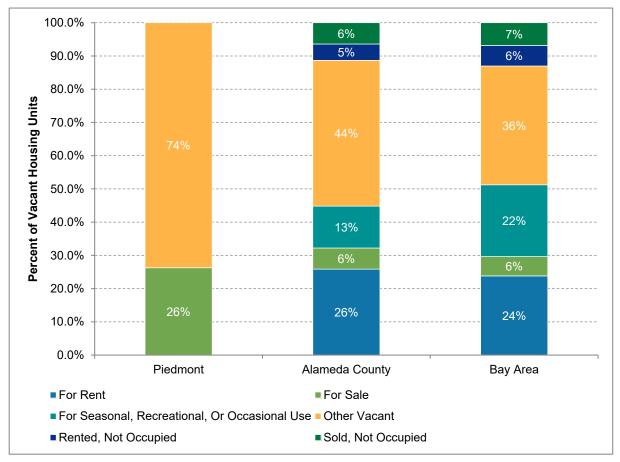


Notes:

Universe: Housing units

Source: ABAG 2021 Pre-certified Housing Needs Data (California Department of Finance, E-5 series)

Vacant units make up 2.6 percent of the overall housing stock in Piedmont, compared to 5 percent in the county and 6 percent in the region. This is based on an average from 2015 to 2019. Of the 99 vacant units, there are no vacant units to rent, 26 available to buy, and 73, or 76 percent, are classified as 'other vacant'. This is considerably different than County and regional trends, which illustrate a variety of vacancy types. (see Figure A-33).<sup>4</sup>





Notes:

Universe: Vacant housing units

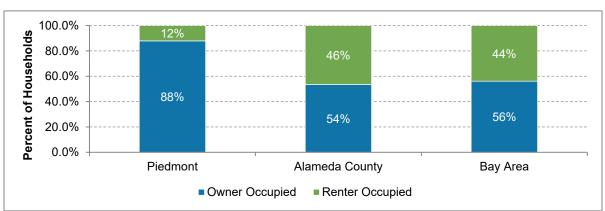
Source: ABAG 2021 Pre-certified Housing Needs Data (U.S. Census Bureau, American Community Survey 5-Year Data (2015-2019), Table B25004)

<sup>&</sup>lt;sup>4</sup> The vacancy rates by tenure is for a smaller universe than the total vacancy rate first reported, which in principle includes the full stock (2.5 percent). The vacancy by tenure counts are rates relative to the rental stock (occupied and vacant) and ownership stock (occupied and vacant) - but exclude a significant number of vacancy categories, including the numerically significant "other vacant".

Throughout the Bay Area, vacancies make up 6 percent of the total housing units, with homes listed for rent; units used for recreational or occasional use, and units not otherwise classified (other vacant) making up the majority of vacancies. The Census Bureau classifies a unit as vacant if no one is occupying it when census interviewers are conducting the American Community Survey or Decennial Census. Vacant units classified as "for recreational or occasional use" are those that are held for short-term periods of use throughout the year. Accordingly, vacation rentals and short-term rentals like AirBnB are likely to fall in this category. The Census Bureau classifies units as "other vacant" if they are vacant due to foreclosure, personal/family reasons, legal proceedings, repairs/renovations, abandonment, preparation for being rented or sold, or vacant for an extended absence for reasons such as a work assignment, military duty, or incarceration. In a Region with a thriving economy and housing market like the Bay Area, units being renovated/repaired and prepared for rental or sale are likely to represent a large portion of the "other vacant" category. Additionally, the need for seismic retrofitting in older housing stock could also influence the proportion of "other vacant" units in some jurisdictions. The largest share of vacancies in Piedmont is due to "other vacant" reasons, similar to that of Alameda County and the Bay Area.

# A.4.2 Housing Tenure

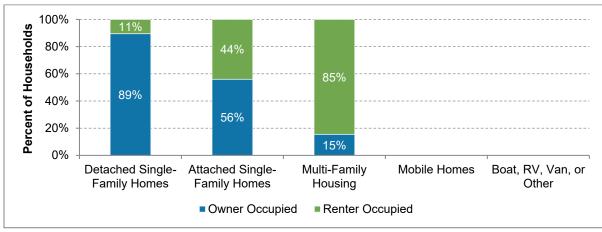
The number of residents who own their homes compared to those who rent their homes can help identify the degree of potential housing insecurity or instability, meaning the number of persons or households that may lose access to housing for a variety of reasons, including overpayment, overcrowding, or lack of housing options. Generally, renters may be displaced more quickly if rental prices increase. In Piedmont there are a total of 3,838 housing units, and fewer residents rent than own their homes (12.1 percent versus 87.9 percent) (see Figure A-34). By comparison, 46.5 percent of households in Alameda County are renters, while 44 percent of Bay Area households rent their homes.

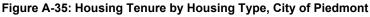




Source: ABAG 2021 Pre-certified Housing Needs Data (U.S. Census Bureau, American Community Survey 5-Year Data (2015-2019), Table B25003

In many cities, homeownership rates for households in single-family homes are substantially higher than the rates for households in multi-family housing. In Piedmont, 89.5 percent of households in detached single-family homes are homeowners, while 15.5 percent of households in multi-family housing are homeowners (see Figure A-35). Therefore, most multi-family units in Piedmont are rented.





### Notes:

Source: ABAG 2021 Pre-certified Housing Needs Data (U.S. Census Bureau, American Community Survey 5-Year Data (2015-2019), Table B25032)

Homeownership rates often vary considerably across race/ethnicity in the Bay Area and throughout the country. These disparities not only reflect differences in income and wealth but also stem from federal, state, and local policies that limited access to homeownership for Communities of Color while facilitating homebuying for White residents. While many of these policies, such as redlining, have been formally disbanded, the impacts of race-based policy are still evident across Bay Area communities.

In Piedmont, 47.8 percent (22 of 46 total households) of Black households owned their homes, while homeownership rates were 94.2 percent for Asian households (539 of 572 total), 90.8 percent for Latino households (89 of 98 total), and 87.4 percent for White households (2,780 of 3,179 total). Notably, recent changes to state law require local jurisdictions to examine these dynamics and other fair housing issues when updating their Housing Elements.

Universe: Occupied housing units

Racial/Ethnic Group	Owner Occupied	% of Total Owner Occupied	Renter Occupied	% of Total Renter Occupied	Total <i>#</i> of Households
American Indian or Alaska Native (Hispanic and Non- Hispanic)	0	0.0%	0	0.0%	0
Asian / API (Hispanic and Non-Hispanic)	539	8.8%	33	3.8%	572
Black or African American (Hispanic and Non-Hispanic)	22	0.4%	24	2.7%	46
Hispanic or Latino	89	1.4%	9	1.0%	98
Other Race or Multiple Races (Hispanic and Non-Hispanic)	32	0.5%	9	1.0%	41
White (Hispanic and Non- Hispanic)	2,780	45.2%	399	45.7%	3,179
White, Non-Hispanic	2,691	45.7%	399	45.7%	3,090
Total	6,153	100.0%	3,979	100.00%	10,132

Table A-15: Housing Tenure by Race of Householder, City of Piedmont

Universe: Occupied housing units

For this table, the Census Bureau does not disaggregate racial groups by Hispanic/Latino ethnicity. However, data for the white racial group is also reported for white householders who are not Hispanic/Latino. Since residents who identify as white and Hispanic/Latino may have very different experiences within the housing market and the economy from those who identify as white and non-Hispanic/Latino, data for multiple white sub-groups are reported here. The racial/ethnic groups reported in this table are not all mutually exclusive. Therefore, the data should not be summed as the sum exceeds the total number of occupied housing units for this jurisdiction. However, all groups labelled "Hispanic and Non-Hispanic" are mutually exclusive, and the sum of the data for these groups is equivalent to the total number of occupied housing units.

Source: ABAG 2021 Pre-certified Housing Needs Data (U.S. Census Bureau, American Community Survey 5-Year Data (2015-2019), Table B25003(A-I))

The age of residents who rent or own their home can also signal the housing challenges a community is experiencing. Younger households tend to rent and may struggle to buy a first home in the Bay Area due to high housing costs. At the same time, senior homeowners seeking to downsize may have limited options to move or downsize in an expensive housing market.

In Piedmont, 27.0 percent of householders between the ages of 25 and 44 and 3.7 percent of householders over 65 years of age are renters. The age group with the most renters is the 35-44 group with 29 percent renters (see Figure A-36).

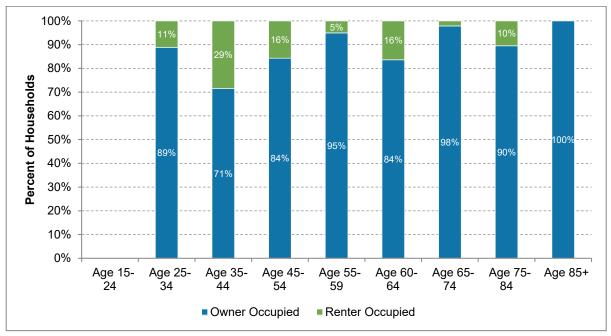


Figure A-36: Housing Tenure by Age, City of Piedmont

Notes:

Universe: Occupied housing units

Source: ABAG 2021 Pre-certified Housing Needs Data (U.S. Census Bureau, American Community Survey 5-Year Data (2015-2019), Table B25007)

# A.4.3 Housing Units Permitted

Between 2015 and 2019, 37 housing units were issued permits in Piedmont. Of these housing units permitted, 40.5 percent were for above moderate-income housing, 24.3 percent were for moderate-income housing, and 35.1 percent were for low- or very low-income housing. (see Table A-16). Because almost half (44 percent) of its 6th Cycle RHNA is allocated for lower-income housing, the City's housing plan (Section IV) contains additional programs and policies to increase the representation of very low, low, and moderate-income units permitted.

### Table A-16: Housing Permitting, City of Piedmont

Income Group	Number of Units
Above Moderate-Income Permits	15
Moderate Income Permits	9
Low Income Permits	8
Very Low-Income Permits	5

Notes:

Universe: Housing permits issued between 2015 and 2019

HCD uses the following definitions for the four income categories: Very Low Income: units affordable to households making less than 50% of the Area Median Income for the county in which the jurisdiction is located. Low Income: units affordable to households making between 50% and 80% of the Area Median Income for the county in which the jurisdiction is located. Moderate Income: units affordable to households making between 50% and 80% of the Area Median Income for the county in which the jurisdiction is located. Moderate Income: units affordable to households making between 80% and 120% of the Area Median Income for the county in which the jurisdiction is located.

is located. Above Moderate Income: units affordable to households making above 120% of the Area Median Income for the county in which the jurisdiction is located.

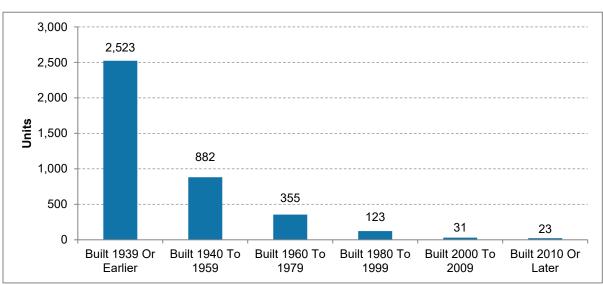
Sources: ABAG 2021 Pre-certified Housing Needs Data (California Department of Housing and Community Development (HCD), 5th Cycle Annual Progress Report Permit Summary (2020))

### A.4.4 Housing Age and Condition

The age of housing stock is a key indicator of the community's overall housing condition. As homes get older, there is a greater need for maintenance, repair, and/or replacement of key infrastructure systems. If not properly addressed, an aging housing stock can represent poorer living standards, incur more expensive repair costs and, under certain conditions, lower overall property values.

Production has not kept up with housing demand for several decades in the Bay Area, as the total number of units built and available has not yet come close to meeting the population and job growth experienced throughout the Region.

In Piedmont, the largest proportion of the housing stock was built in 1939 or earlier, with 2,523 units constructed during this period, which is approximately 64.1 percent of housing units (see Figure A-37). The housing stock in Alameda County is newer, with the largest portion of units built between 1960 and 1979. Of Alameda County housing stock, 39.2 percent was built before 1960 while 86.5 percent of Piedmont's housing stock was built before 1960. Only 23 units, or 0.6 percent of the current housing stock, was built after 2010. In Alameda County, 3.2 percent of housing units were built in 2010 or later.





Notes:

Universe: Housing units

Source: ABAG 2021 Pre-certified Housing Needs Data (U.S. Census Bureau, American Community Survey 5-Year Data (2015-2019), Table B25034)

### **Substandard Housing**

Housing costs in the Region are among the highest in the country, which could result in households, particularly renters, needing to live in substandard conditions in order to afford housing. Generally, there is limited data on the extent of substandard housing issues in a community. However, the Census Bureau gathers data to gain a sense of some of the substandard conditions that may be present, including lack of kitchen facilities or lack of plumbing. In Piedmont, no residents reported lacking a kitchen or a lack of plumbing.

The City noted there are very few code enforcement complaints regarding housing conditions. The City estimates one complaint per year, and no complaints are localized in any one part of the City. City staff are aware of several homes with substandard conditions and are working to help the property owners bring their homes into minimum habitability requirements. Staff typically encounter 1 or 2 homes a year and notify owners of grant opportunities and other programs.

# Section A.5 Housing Costs and Affordability

### A.5.1 Ownership Costs

Home prices reflect a complex mix of supply and demand factors, including an area's demographic profile, labor market, prevailing wages and job outlook, coupled with land and construction costs. In the Bay Area, the costs of housing have long been among the highest in the nation. The typical home value in Piedmont was estimated at \$2,369,680 by December of 2020, per data from Zillow. The largest proportion of homes were valued at \$2M+ (see Figure A-40). By comparison, the typical home value is \$951,380 in Alameda County and \$1,077,230 in the Bay Area (see Figure A-38).

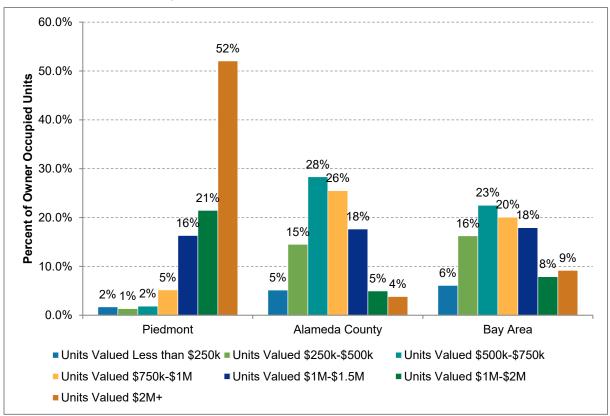


Figure A-38: Home Values of Owner-Occupied Units

#### Notes:

Universe: Owner-occupied housing units

Zillow describes the ZHVI as a smoothed, seasonally adjusted measure of the typical home value and market changes across a given Region and housing type. The ZHVI reflects the typical value for homes in the 35th to 65th percentile range. The ZHVI includes all owner-occupied housing units, including both single-family homes and condominiums. More information on the ZHVI is available from Zillow. The regional estimate is a household-weighted average of county-level ZHVI files, where household counts are yearly estimates from DOF's E-5 series

Source: ABAG 2021 Pre-certified Housing Needs Data (Zillow, Zillow Home Value Index (ZHVI))

The region's home values have increased steadily since 2000, besides a decrease during the Great Recession. The rise in home prices has been especially steep since 2012, with the median home value in the Bay Area nearly doubling during this time. Since 2001, the typical home value has increased 668.2 percent in Piedmont from \$308,470 to \$2,369,680. (see Figure A-39).

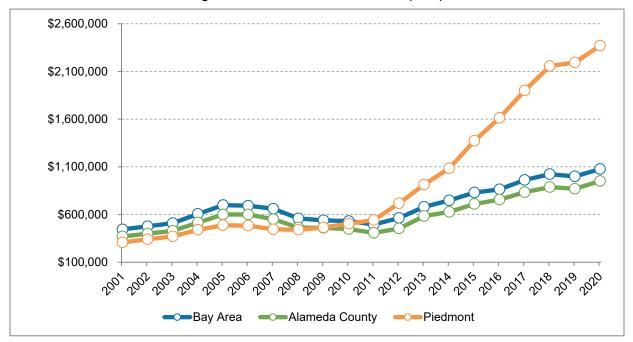


Figure A-39: Zillow Home Value Index (ZHVI)

Notes:

Universe: Owner-occupied units

Source: ABAG 2021 Pre-certified Housing Needs Data (U.S. Census Bureau, American Community Survey 5-Year Data (2015-2019), Table B25075)

A review of all homes sold from March 2022 to February 2023, found in Table A-17, reveals that exclusively single-family homes were bought during that time. The median home had 4 bedrooms, 2.5 bathrooms, and 2533 square feet. The median purchase price was \$2,583,750 for a price per square foot of \$1,034.40<sup>5</sup>.

<sup>&</sup>lt;sup>5</sup> Federal Funds interest rates increased from 3% to 4.75 percent between September 21, 2022 and February 1, 2023. The effects of this change are only beginning to impact the financial and real estate markets.

Sold Date	Property Type	Price	Beds	Baths	Square Feet	\$/Square Foot
February-28-2023	Single Family Residential	\$2,610,000	3	2	2040	\$1,279.41
February-21-2023	Single Family Residential	\$1,948,000	3	1.5	2045	\$952.57
February-14-2023	Single Family Residential	\$2,700,000	5	3	3002	\$899.40
February-6-2023	Single Family Residential	\$2,500,000	4	2.5	3774	\$662.43
February-1-2023	Single Family Residential	\$4,925,000	5	4.5	3940	\$1,250.00
January-5-2023	Single Family Residential	\$1,400,000	4	3	2477	\$565.20
December-9-2022	Single Family Residential	\$3,275,000	4	3.5	4466	\$733.32
December-2-2022	Single Family Residential	\$1,900,000	4	3	2648	\$717.52
December-1-2022	Single Family Residential	\$2,250,000	5	3	2917	\$771.34
December-1-2022	Single Family Residential	\$622,000	3	2	1591	\$390.95
November-30-2022	Single Family Residential	\$3,285,000	4	4.5	4015	\$818.18
November-30-2022	Single Family Residential	\$2,700,000	4	3.5	2749	\$982.18
November-23-2022	Single Family Residential	\$1,725,000	3	1	1642	\$1,050.55
November-17-2022	Single Family Residential	\$2,100,000	4	3.5	2395	\$876.83
November-14-2022	Single Family Residential	\$2,750,000	2	2	2127	\$1,292.90
November-14-2022	Single Family Residential	\$7,250,000	6	5	6750	\$1,074.07
November-14-2022	Single Family Residential	\$3,450,000	4	2.5	2634	\$1,309.79
November-8-2022	Single Family Residential	\$1,500,000	3	1	1563	\$959.69
November-4-2022	Single Family Residential	\$2,850,000	4	3.5	3758	\$758.38
November-2-2022	Single Family Residential	\$3,100,000	3	3.5	2765	\$1,121.16
October-31-2022	Single Family Residential	\$2,050,000	3	2.5	2400	\$854.17
October-28-2022	Single Family Residential	\$2,890,000	5	3	2813	\$1,027.37
October-26-2022	Single Family Residential	\$2,530,000	3	2.5	2643	\$957.25
October-24-2022	Single Family Residential	\$4,200,000	5	4	4590	\$915.03
October-19-2022	Single Family Residential	\$2,605,000	4	2.5	2605	\$1,000.00
October-18-2022	Single Family Residential	\$2,925,000	4	3	2809	\$1,041.30
October-18-2022	Single Family Residential	\$2,950,000	3	3.5	3074	\$959.66
October-12-2022	Single Family Residential	\$2,400,000	3	3	2080	\$1,153.85
October-10-2022	Single Family Residential	\$3,500,000	3	2.5	2995	\$1,168.61
October-7-2022	Single Family Residential	\$9,250,000	5	5	7162	\$1,291.54
October-6-2022	Single Family Residential	\$1,225,000	3	2	1556	\$787.28
September-30-2022	Single Family Residential	\$1,550,000	3	2	1104	\$1,403.99
September-28-2022	Single Family Residential	\$2,425,000	3	2.5	2225	\$1,089.89
September-27-2022	Single Family Residential	\$2,319,000	3	2.5	1952	\$1,188.01
September-26-2022	Single Family Residential	\$1,295,000	2	1	1364	\$949.41
September-23-2022	Single Family Residential	\$3,425,000	4	3	3765	\$909.69
September-20-2022	Single Family Residential	\$5,020,000	3	4.5	4583	\$1,095.35
September-19-2022	Single Family Residential	\$1,555,000	3	1.5	1296	\$1,199.85
September-16-2022	Single Family Residential	\$2,200,000	4	2.5	2184	\$1,007.33

Table A-17: Houses Sold in Piedmont March 2022-February 2023

Sold Date	Property Type	Price	Beds	Baths	Square Feet	\$/Square Foot
September-16-2022	Single Family Residential	\$2,583,750	3	2.5	2945	\$877.33
September-14-2022	Single Family Residential	\$1,920,000	3	2	1912	\$1,004.18
September-12-2022	Single Family Residential	\$3,260,000	4	3.5	3290	\$990.88
September-6-2022	Single Family Residential	\$1,600,000	3	2	1504	\$1,063.83
September-6-2022	Single Family Residential	\$3,260,000	4	2.5	3760	\$867.02
September-6-2022	Single Family Residential	\$2,900,000	5	2.5	3177	\$912.81
August-25-2022	Single Family Residential	\$5,825,000	6	5.5	5585	\$1,042.97
August-24-2022	Single Family Residential	\$2,795,000	5	5	3491	\$800.63
August-19-2022	Single Family Residential	\$2,100,000	3	2	1696	\$1,238.21
August-15-2022	Single Family Residential	\$1,400,000	3	1	1369	\$1,022.64
August-15-2022	Single Family Residential	\$5,600,000	6	4.5	7652	\$731.83
August-12-2022	Single Family Residential	\$2,526,000	3	3	2408	\$1,049.00
August-10-2022	Single Family Residential	\$3,188,020	3	2.5	2428	\$1,313.02
August-3-2022	Single Family Residential	\$7,000,000	7	5.5	5343	\$1,310.13
August-1-2022	Single Family Residential	\$1,205,000	2	1	1438	\$837.97
July-28-2022	Single Family Residential	\$3,925,000	4	3.5	3070	\$1,278.50
July-27-2022	Single Family Residential	\$1,850,000	3	2	1656	\$1,117.15
July-25-2022	Single Family Residential	\$4,082,500	5	4	4793	\$851.76
July-21-2022	Single Family Residential	\$4,000,000	5	3	2979	\$1,342.73
July-15-2022	Single Family Residential	\$1,800,000	3	1.5	1753	\$1,026.81
July-15-2022	Single Family Residential	\$2,050,000	3	1.5	1836	\$1,116.56
July-12-2022	Single Family Residential	\$1,900,000	3	2.5	2028	\$936.88
July-6-2022	Single Family Residential	\$5,500,000	6	4.5	5272	\$1,043.25
July-5-2022	Single Family Residential	\$3,025,000	4	3	2573	\$1,175.67
July-5-2022	Single Family Residential	\$1,740,000	3	1.5	2062	\$843.84
July-1-2022	Single Family Residential	\$1,400,000	3	1	1620	\$864.20
July-1-2022	Single Family Residential	\$2,435,000	3	2.5	1740	\$1,399.43
June-29-2022	Single Family Residential	\$2,225,000	3	3	2151	\$1,034.40
June-28-2022	Single Family Residential	\$2,550,000	3	3	2533	\$1,006.71
June-23-2022	Single Family Residential	\$2,125,000	3	2.5	2328	\$912.80
June-23-2022	Single Family Residential	\$4,000,000	5	3.5	4936	\$810.37
June-14-2022	Single Family Residential	\$1,800,000	3	2	1467	\$1,226.99
June-13-2022	Single Family Residential	\$3,828,000	4	3	2254	\$1,698.31
June-13-2022	Single Family Residential	\$2,030,000	3	2.5	2263	\$897.04
June-13-2022	Single Family Residential	\$2,805,000	4	2.5	2102	\$1,334.44
June-7-2022	Single Family Residential	\$4,250,000	5	3.5	3338	\$1,273.22
June-7-2022	Single Family Residential	\$1,900,000	5	2.5	3059	\$621.12
June-6-2022	Single Family Residential	\$4,400,000	4	3	3123	\$1,408.90
June-3-2022	Single Family Residential	\$4,510,000	4	5	3834	\$1,176.32

Table A-17: Houses Sold in Piedmont March 2022-February 2023

Sold Date	Property Type	Price	Beds	Baths	Square Feet	\$/Square Foot
June-3-2022	Single Family Residential	\$5,300,000	5	4	4885	\$1,084.95
June-3-2022	Single Family Residential	\$4,200,000	5	3.5	3645	\$1,152.26
June-2-2022	Single Family Residential	\$1,650,000	5	2	2162	\$763.18
June-1-2022	Single Family Residential	\$4,400,000	5	5	4552	\$966.61
May-27-2022	Single Family Residential	\$5,900,000	5	3.5	3970	\$1,486.15
May-27-2022	Single Family Residential	\$1,950,000	2	1.5	1280	\$1,523.44
May-27-2022	Single Family Residential	\$2,350,000	3	3	2123	\$1,106.92
May-26-2022	Single Family Residential	\$2,111,000	4	2	2425	\$870.52
May-25-2022	Single Family Residential	\$2,500,000	3	2	2119	\$1,179.80
May-24-2022	Single Family Residential	\$2,995,000	4	2.5	3384	\$885.05
May-20-2022	Single Family Residential	\$2,800,000	3	2.5	2235	\$1,252.80
May-20-2022	Single Family Residential	\$2,300,000	5	2.5	2482	\$926.67
May-17-2022	Single Family Residential	\$12,000,000	6	8	9928	\$1,208.70
May-17-2022	Single Family Residential	\$4,225,000	5	3.5	3647	\$1,158.49
May-13-2022	Single Family Residential	\$2,425,000	3	2	2065	\$1,174.33
May-11-2022	Single Family Residential	\$2,100,000	4	2	2670	\$786.52
May-9-2022	Single Family Residential	\$5,612,500	5	4.5	4203	\$1,335.36
May-8-2022	Single Family Residential	\$3,300,000	3	2.5	2494	\$1,323.18
May-6-2022	Single Family Residential	\$1,800,000	3	3	1655	\$1,087.61
May-5-2022	Single Family Residential	\$3,225,000	3	2	1809	\$1,782.75
April-26-2022	Single Family Residential	\$5,200,000	5	6.5	5887	\$883.30
April-26-2022	Single Family Residential	\$2,350,000	4	2	1915	\$1,227.15
April-25-2022	Single Family Residential	\$1,570,000	3	2	1300	\$1,207.69
April-25-2022	Single Family Residential	\$3,330,000	4	3.5	3671	\$907.11
April-20-2022	Single Family Residential	\$2,350,000	4	2.5	2347	\$1,001.28
April-14-2022	Single Family Residential	\$2,200,000	3	2	1271	\$1,730.92
April-13-2022	Single Family Residential	\$3,200,000	5	4	3230	\$990.71
April-12-2022	Single Family Residential	\$2,570,000	3	3.5	2694	\$953.97
April-7-2022	Single Family Residential	\$4,100,000	5	4.5	4175	\$982.04
March-31-2022	Single Family Residential	\$2,900,000	4	3	1829	\$1,585.57
March-30-2022	Single Family Residential	\$1,800,000	3	1	1640	\$1,097.56
March-28-2022	Single Family Residential	\$3,200,000	3	3	2755	\$1,161.52
March-25-2022	Single Family Residential	\$1,650,000	3	2	2824	\$584.28
March-23-2022	Single Family Residential	\$2,520,000	5	4	3968	\$635.08
March-23-2022	Single Family Residential	\$3,900,000	4	2.5	3237	\$1,204.82
March-18-2022	Single Family Residential	\$1,310,000	4	2	1850	\$708.11
March-18-2022	Single Family Residential	\$3,300,000	4	2.5	2771	\$1,190.91
March-14-2022	Single Family Residential	\$3,750,000	4	3	2460	\$1,524.39
March-4-2022	Single Family Residential	\$2,425,000	3	2	2322	\$1,044.36

Table A-17: Houses Sold in Piedmont March 2022-February 2023	

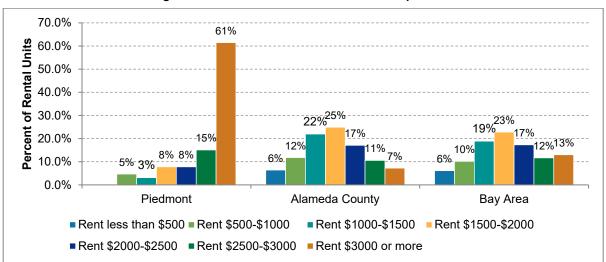
Sold Date	Property Type	Price	Beds	Baths	Square Feet	\$/Square Foot
March-3-2022	Single Family Residential	\$1,780,000	3	2.5	1742	\$1,021.81
March-2-2022	Single Family Residential	\$1,958,888	4	2	2424	\$808.12
Median Home	e Sold in Past Year	\$2,583,750	4	2.5	2533	\$1,034.40
Average Hom	Average Home Sold in Past Year		4	3	2902	\$1,054.04
Notes: Vacant Land and Multifamily properties (entire properties with more than 1 unit) are excluded						
Source: Redfin						

Table A-17: Houses Sold in Piedmont March 2022-February 2023

# A.5.2 Rental Costs

Similar to home values, rents have also increased dramatically across the Bay Area in recent years. Many renters have been priced out, evicted, or displaced, particularly communities of color. Residents finding themselves in one of these situations may have had to choose between commuting long distances to their jobs and schools or moving out of the region, and sometimes, out of the State.

It is more expensive to rent a home in Piedmont than it is in Alameda County and the Bay Area. Based on U.S. Census data, which often lags market valuations, 61.5 percent of rental units in Piedmont rented for more \$3,000 or more per month, and 15.1 percent of units rent at \$2,500-\$3,000 per month (see Figure A-40). Outside the City, a majority of units are available at rents between \$1,500-\$2,000 per month.



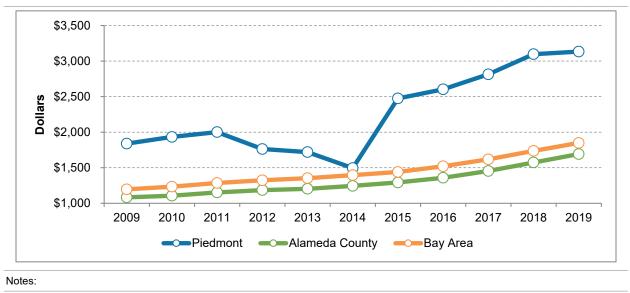


Notes:

Universe: Renter-occupied housing units paying cash rent

Source: ABAG 2021 Pre-certified Housing Needs Data (U.S. Census Bureau, American Community Survey 5-Year Data (2015-2019), Table B25056)

Since 2009, according to U.S. Census data, the median rent has increased by 70.4 percent in Piedmont, from \$1,490 to \$3,130 per month (see Figure A-41). In Alameda County, the median rent has increased 36.0 percent, from \$1,240 to \$1,690. The median rent in the Region has increased significantly during this time from \$1,200 to \$1,850, just over 54.0 percent increase. Piedmont's rent increase outpaced both the county and the Bay Area.





Universe: Renter-occupied housing units paying cash rent

For unincorporated areas, median is calculated using distribution in B25056.

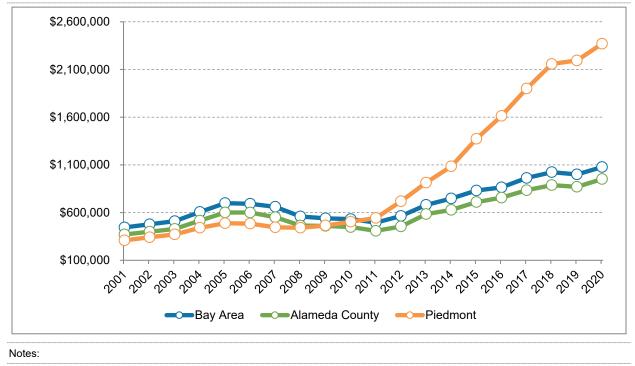
Source: ABAG 2021 Pre-certified Housing Needs Data (U.S. Census Bureau, American Community Survey 5-Year Data releases, starting with 2005-2009 through 2015-2019, B25058, B25056 (for unincorporated areas). County and regional counts are weighted averages of jurisdiction median using B25003 rental unit counts from the relevant year)

A study of the City's current rent price finds that Piedmont currently offers no apartment complex units for rent. This leaves ADUs and single-family homes as the only option for renters in the City. Furthermore, studios and 2-bedroom homes are unavailable, therefore only 1 bedroom ADUs and single family homes with 3 or more bedrooms are the available choices. Table A-18 displays information on the rentals that were available on Zillow.com in March 2023.

Unit Type	Square Feet		Monthly Rent	Pi	rice Per Square Foot
1 Bedroom					
ADU	475	\$	1,495	\$	3.15
ADU	880	\$	2,995	\$	3.40
ADU	500	\$	2,150	\$	4.30
1 Bedroom Median	500	\$	2,150	\$	3.40
1 Bedroom Average	618	\$	2,213	\$	3.62
2 Bedroom					
N/A	N/A		N/A		N/A
3 Bedroom					
Single Family	1,815	\$	5,500	\$	3.03
Single Family	2,373	\$	7,900	\$	3.33
Single Family	1,408	\$	5,800	\$	4.12
Single Family	1,381	\$	5,800	\$	4.20
Single Family	4,015	\$	8,500	\$	2.12
Single Family	2,186	\$	5,800	\$	2.65
Single Family	2,000	\$	6,800	\$	3.40
3 Bedroom Median	2,000	\$	5,800	\$	3.33
3 Bedroom Average	2,168	\$	6,586	\$	3.26
4 Bedroom		T			
Single Family	3,630	\$	11,200	\$	3.09
Single Family	3,257	\$	8,900	\$	2.73
Single Family	3,202	\$	7,250	\$	2.26
Single Family	1,864	\$	6,500	\$	3.49
Single Family	3,350	\$	9,500	\$	2.84
Single Family	2,832	\$	6,995	\$	2.47
4 Bedroom Median	3,230	\$	8,075	\$	2.78
4 Bedroom Average	3,023	\$	8,391	\$	2.81
5 Bedroom		1			
Single Family	4,034	\$	9,500	\$	2.35
Single Family	5,042	\$	12,000	\$	2.38
Single Family	2,828	\$	12,000	\$	4.24
5 Bedroom Median	4,034	\$	12,000	\$	2.38
5 Bedroom Average	3,968	\$	11,167	\$	2.99
Notes: Properties found using Zillow.co location and active rentals as type.	m between February 22	and March	1, 2023. Search p	paramete	ers were Piedmont, CA as
Source: Zillow.com					

### Table A-18: Rentals Available in Piedmont





### Universe: Owner-occupied units

Source: ABAG 2021 Pre-certified Housing Needs Data (U.S. Census Bureau, American Community Survey 5-Year Data (2015-2019), Table B25075)

# A.5.3 Overpayment

According to HCD, households spending more than 30 percent of their income on housing, including utilities, are generally considered to be overpaying or "cost burdened." Those who spend more than 50 percent of their income on housing costs are considered "severely cost-burdened." Low-income residents are the most impacted by high housing costs and experience the highest rates of cost burden. When a household is overpaying for housing costs, the household has less income for other necessities such as health care, food, transportation, and clothing. Spending such large portions of their income on housing puts low-income households at higher risk of displacement, eviction, or homelessness. In the event of unexpected circumstances, such as loss of employment and health problems, lower-income households with a burdensome housing cost are more likely to become homeless or be forced to double-up with other households, which can lead to overcrowded conditions.

Piedmont has a lower proportion of cost-burdened households compared to Alameda County and the Bay Area. Of Piedmont's households, approximately 12 percent are cost-burdened, and 9 percent are severely cost-burdened. In the County, the proportions are 20 percent and 17 percent, respectively (see Figure A-42).

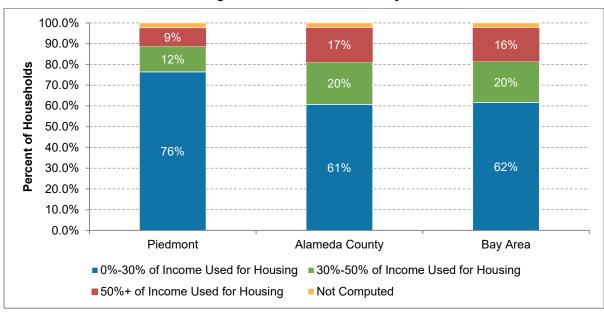
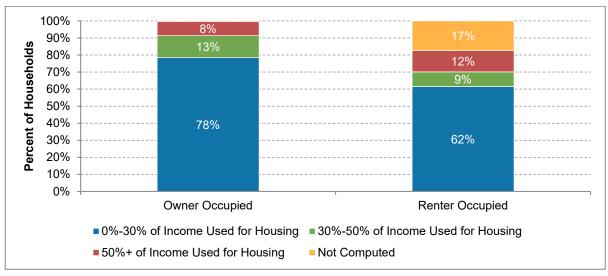


Figure A-42: Cost Burden Severity

Cost burden is the ratio of housing costs to household income. For renters, housing cost is gross rent (contract rent plus utilities). For owners, housing cost is "select monthly owner costs", which includes mortgage payment, utilities, association fees, insurance, and real estate taxes. HUD defines cost-burdened households as those whose monthly housing costs exceed 30% of monthly income, while severely cost-burdened households are those whose monthly housing costs exceed 50% of monthly income.

Source: ABAG 2021 Pre-certified Housing Needs Data (U.S. Census Bureau, American Community Survey 5-Year Data (2015-2019), Table B25070, B25091)

Renters are often more cost-burdened than owners. While the housing market has resulted in home prices increasing dramatically, homeowners often have mortgages with fixed rates, whereas renters are more likely to be impacted by market increases. When looking at the cost burden across tenure in Piedmont, 8.6 percent of renters spend 30.0 percent to 50.0 percent of their income on housing compared to 12.9 percent of those that own (see Figure A-43). Additionally, 12.5 percent of renters spend 50.0 percent or more of their income on housing, while 8.4 percent of owners are severely cost-burdened. In total, 21.3 percent of homeowners and 21.1 percent of renters experience some level of cost burden.



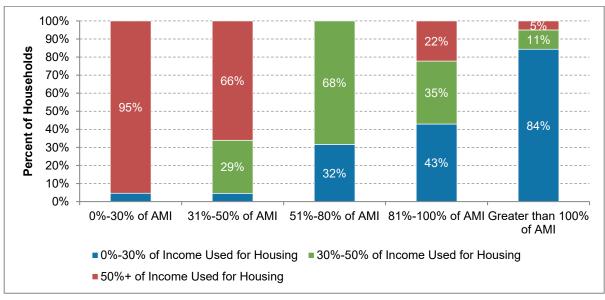


Universe: Occupied housing units

Cost burden is the ratio of housing costs to household income. For renters, housing cost is gross rent (contract rent plus utilities). For owners, housing cost is "select monthly owner costs", which includes mortgage payment, utilities, association fees, insurance, and real estate taxes. HUD defines cost-burdened households as those whose monthly housing costs exceed 30% of monthly income, while severely cost-burdened households are those whose monthly housing costs exceed 50% of monthly income.

Source: ABAG 2021 Pre-certified Housing Needs Data (U.S. Census Bureau, American Community Survey 5-Year Data (2015-2019), Table B25070, B25091)

In Piedmont, 14.2 percent of households spend 50 percent or more of their income on housing, while 13.5 percent spend 30 percent to 50 percent. However, these rates vary greatly across income categories (see Figure A-44). As expected, lower-income households are more likely to be housing cost-burdened than higher-income households. For example, 95.3 percent of Piedmont households making less than 30 percent of AMI spend the majority of their income on housing. Over 68 percent of moderate-income households are cost-burdened. For Piedmont residents making more than 100 percent of AMI, just five percent are severely cost-burdened, and 84.3 percent of those making more than 100 percent of AMI spend less than 30 percent of their income of their income on housing.





Universe: Occupied housing units

Cost burden is the ratio of housing costs to household income. For renters, housing cost is gross rent (contract rent plus utilities). For owners, housing cost is "select monthly owner costs", which includes mortgage payment, utilities, association fees, insurance, and real estate taxes. HUD defines cost-burdened households as those whose monthly housing costs exceed 30% of monthly income, while severely cost-burdened households are those whose monthly housing costs exceed 50% of monthly income. Income groups are based on HUD calculations for Area Median Income (AMI). HUD calculates the AMI for different metropolitan areas, and the nine county Bay Area includes the following metropolitan areas: Napa Metro Area (Napa County), Oakland-Fremont Metro Area (Alameda and Contra Costa Counties), San Francisco Metro Area (Marin, San Francisco, and San Mateo Counties), San Jose-Sunnyvale-Santa Clara Metro Area (Solano County). The AMI levels in this chart are based on the HUD metro area where this jurisdiction is located.

Source: ABAG 2021 Pre-certified Housing Needs Data (U.S. Department of Housing and Urban Development (HUD), Comprehensive Housing Affordability Strategy (CHAS) ACS tabulation, 2013-2017 release)

To estimate the number of lower-income households overpaying for housing by tenure, HUD CHAS data from 2015-2019 (in-lieu of data from 2013-2017) are summarized in Table A-19. When examining cost burden by income level *and* tenure, several noteworthy characteristics become apparent:

- Though a majority of extremely low-income (0-30 percent AMI) households are housing cost burdened, the burden is most pronounced for homeowners within this income range.
- All very low-income (31-50 percent of AMI) renter occupied households are cost burdened
- Households earning 100 percent AMI or greater are less likely to be cost burdened than compared to other income groups; however there are many Piedmont households at this income level who are dealing with cost burden. Owners in this income category are more likely to be cost burdened than renters.
- Throughout the Region, there are disparities between the incomes of homeowners and renters. Typically, the number of low-income renters greatly outpaces the amount of available affordable options. In Piedmont, however, the largest proportion of homeowners

and renters alike fall in the "Greater than 100 percent of AMI" group. Renters are not significantly more likely than owners to be cost burdened, except in the 80-100 percent AMI category, indicating a need for more moderately priced market-rate rental units available to households not eligible for subsidy or income assistance. The Housing Element includes several programs which target housing production, including multi-family and lower and moderate income housing development including: Program 1.F: (Increase Allowances for Housing in Zone B)

- Program 1.J: (SB 9 Facilitation Amendments)
- Program 5.H (Housing for Extremely Low-Income Individuals and Households)
- Program 5.I (Housing for Extremely Low-Income Families)
- Program 1.M: Manufactured and Mobile Home
- Program 3.B: Increase Number of Legal Accessory Dwelling Units
- Program 3.D: Monitoring Additional ADU Development Opportunities
- Program 3.E: Affordable Housing Fund
- Program 3.F: Incentives for Rent-Restricted ADUs

Income Category	Category Owner Renter			ouseholds as a % of e Level	
	Housenoids	louseholds Households		Renter	
0-30% AMI				·	
Total Households	165	20			
Cost Burden >30%	150	15	91%	75%	
Cost Burden >50%	115	15			
31-50% AMI					
Total Households	70	45		100%	
Cost Burden >30%	55	45	79%		
Cost Burden >50%	55	20			
51-80% AMI					
Total Households	110	4			
Cost Burden >30%	55	0	50%	0%	
Cost Burden >50%	10	0			
81-100% AMI		•			
Total Households	165	40			
Cost Burden >30%	50	29	30%	73%	
Cost Burden >50%	25	4			
>100% AMI					

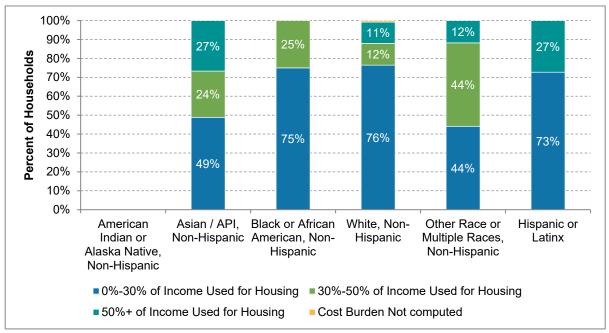
### Table A-19: Cost Burden Severity by Tenure and Income Level, City of Piedmont

Income Category	Owner Households	Renter Households	Cost Burdened Ho	useholds as a % of e Level		
	nousenoias	nousenoias	Owner	Renter		
Total Households	2,865	350				
Cost Burden >30%	370	4	13%	1%		
Cost Burden >50%	60	0				
Source: U.S. Department of Housing and Urban Development (HUD), Comprehensive Housing Affordability Strategy (CHAS) ACS tabulation, 2015-2019 release						

Table A-19: Cost Burden Severity by Tenure and Income Level, City of Piedmont

People of Color are more likely to experience poverty and financial instability as a result of federal and local housing policies that have historically excluded them from the same opportunities extended to White residents. As a result, they often pay a greater percentage of their income on housing, and in turn, are at a greater risk of housing insecurity.

Other Race or Multiple Races, Non-Hispanic residents are the most cost burdened with 44.1 percent spending 30.0 percent to 50.0 percent of their income on housing, and Hispanic or Latino residents are the most severely cost burdened with 27.3 percent spending more than 50.0 percent of their income on housing (see Figure A-45).



### Figure A-45: Cost Burden by Race, City of Piedmont

Notes:

Universe: Occupied housing units

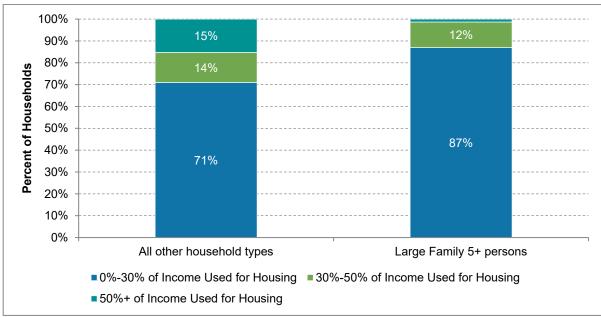
Cost burden is the ratio of housing costs to household income. For renters, housing cost is gross rent (contract rent plus utilities). For owners, housing cost is "select monthly owner costs", which includes mortgage payment, utilities, association fees, insurance, and real estate taxes. HUD defines cost-burdened households as those whose monthly housing costs exceed 30% of monthly income, while severely cost-burdened households are those whose monthly housing costs exceed 50% of monthly income. For the

purposes of this graph, the "Hispanic or Latino" racial/ethnic group represents those who identify as having Hispanic/Latino ethnicity and may also be members of any racial group. All other racial categories on this graph represent those who identify with that racial category and do not identify with Hispanic/Latino ethnicity.

Source: ABAG 2021 Pre-certified Housing Needs Data (U.S. Department of Housing and Urban Development (HUD), Comprehensive Housing Affordability Strategy (CHAS) ACS tabulation, 2013-2017 release)

Large family households often have special housing needs due to a lack of adequately sized affordable housing available. The higher costs required for homes with multiple bedrooms can result in larger families experiencing a disproportionate cost burden than the rest of the population and can increase the risk of housing insecurity.

Larger families in Piedmont, however, are not more likely to be cost burdened than all other household types. In Piedmont, 11.7 percent of large family households experience a cost burden of 30.0 percent to 50.0 percent, while 1.3 percent of households spend more than half of their income on housing. Approximately 13.7 percent of all other households have a cost burden of 30.0 percent to 50.0 percent, with 15.3 percent of households spending more than 50.0 percent of their income on housing (see Figure A-46).





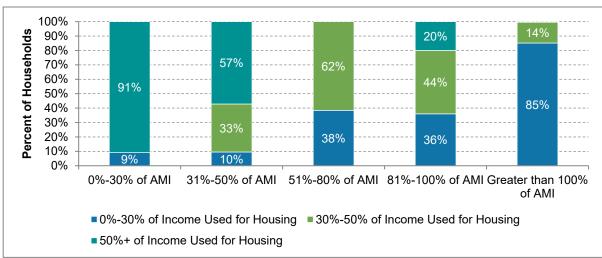
### Notes:

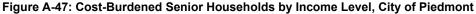
Universe: Occupied housing units

Cost burden is the ratio of housing costs to household income. For renters, housing cost is gross rent (contract rent plus utilities). For owners, housing cost is "select monthly owner costs", which includes mortgage payment, utilities, association fees, insurance, and real estate taxes. HUD defines cost-burdened households as those whose monthly housing costs exceed 30% of monthly income, while severely cost-burdened households are those whose monthly housing costs exceed 50% of monthly income.

Source: ABAG 2021 Pre-certified Housing Needs Data (U.S. Department of Housing and Urban Development (HUD), Comprehensive Housing Affordability Strategy (CHAS) ACS tabulation, 2013-2017 release)

When cost-burdened seniors are no longer able to make house payments or pay rents, displacement from their homes can occur, putting further stress on the local rental market or forcing residents out of the community they call home. Understanding how seniors might be costburdened is of particular importance due to their special housing needs, particularly for lowincome seniors. Almost nine percent of seniors making less than 30.0 percent of AMI are spending the majority of their income on housing. For seniors making more than 100.0 percent of AMI, 85.2 percent are not cost-burdened and spend less than 30.0 percent of their income on housing (see Figure A-47). In total, nearly one-third of seniors are cost burdened.





### Notes:

Universe: Senior households

For the purposes of this graph, senior households are those with a householder who is aged 62 or older. Cost burden is the ratio of housing costs to household income. For renters, housing cost is gross rent (contract rent plus utilities). For owners, housing cost is "select monthly owner costs", which includes mortgage payment, utilities, association fees, insurance, and real estate taxes. HUD defines cost-burdened households as those whose monthly housing costs exceed 30% of monthly income, while severely cost-burdened households are those whose monthly housing costs exceed 50% of monthly income. Income groups are based on HUD calculations for Area Median Income (AMI). HUD calculates the AMI for different metropolitan areas, and the nine county Bay Area includes the following metropolitan areas: Napa Metro Area (Napa County), Oakland-Fremont Metro Area (Alameda and Contra Costa Counties), San Francisco Metro Area (Marin, San Francisco, and San Mateo Counties), San Jose- Sunnyvale-Santa Clara Metro Area (Sonana County), Santa Rosa Metro Area (Sonoma County), and Vallejo-Fairfield Metro Area (Solano County). The AMI levels in this chart are based on the HUD metro area where this jurisdiction is located.

Source: ABAG 2021 Pre-certified Housing Needs Data (U.S. Department of Housing and Urban Development (HUD), Comprehensive Housing Affordability Strategy (CHAS) ACS tabulation, 2013-2017 release)

### Housing Costs Compared to Ability to Pay

The ability to pay for housing is a function of housing cost and other essential living expenses in relation to household income. Since above-moderate income households do not generally have problems in locating affordable units, affordable units are frequently defined as those reasonably priced for households that are low- to moderate-income.

Table A-20 shows the 2021 income limits and compares these income limits to affordable (no more than 30 percent of gross income) rent and purchase prices. The median gross rent (\$3,133) in Piedmont is generally affordable for 3 person households earning 120 percent or more of the Alameda County median income (\$99,406). The median purchase price of a home in Piedmont (\$2,369,680) is not affordable for even high-earning households. Households must earn at more than 200 percent of AMI, to be able to afford to buy an average priced home in the city.

		Number of Persons in Household						
	1	2	3	4				
Extremely Low (0-30% AMI)								
Annual Income Limit	\$28,800	\$32,900	\$37,000	\$41,100				
Monthly Income	\$2,400	\$2,742	\$3,083	\$3,425				
Max. Monthly Gross Rent <sup>1</sup>	\$720	\$823	\$925	\$1,028				
Max. Purchase Price 5% down <sup>2</sup>	\$125,250	\$145,000	\$165,000	\$185,000				
Max. Purchase Price 20% down <sup>3</sup>	\$164,000	\$190,000	\$215,750	\$241,750				
Very Low (31-50% AMI)								
Annual Income Limit	\$47,950	\$54,800	\$61,650	\$68,500				
Monthly Income	\$3,996	\$4,567	\$5,138	\$5,708				
Max. Monthly Gross Rent <sup>1</sup>	\$1,199	\$1,370	\$1,541	\$1,713				
Max. Purchase Price 5% down <sup>2</sup>	\$217,750	\$250,750	\$283,750	\$317,000				
Max. Purchase Price 20% down <sup>3</sup>	\$285,000	\$328,250	\$371,500	\$414,500				
Low (51-80% AMI)								
Annual Income Limit	\$76,750	\$87,700	\$98,650	\$109,600				
Monthly Income	\$6,396	\$7,308	\$8,221	\$9,133				
Max. Monthly Gross Rent <sup>1</sup>	\$1,919	\$2,193	\$2,466	\$2,740				
Max. Purchase Price 5% down <sup>2</sup>	\$356,500	\$409,500	\$462,250	\$515,000				
Max. Purchase Price 20% down <sup>3</sup>	\$467,000	\$536,000	\$605,000	\$674,000				
Median (100% AMI)		·						
Annual Income Limit	\$87,900	\$100,500	\$113,050	\$125,600				
Monthly Income	\$7,325	\$8,375	\$9,421	\$10,467				
Max. Monthly Gross Rent <sup>1</sup>	\$2,198	\$2,513	\$2,826	\$3,140				
Max. Purchase Price 5% down <sup>2</sup>	\$388,000	\$449,000	\$476,951	\$508,420				
Max. Purchase Price 20% down <sup>3</sup>	\$506,000	\$566,430	\$630,000	\$704,800				
Moderate (80-120% AMI)		·						
Annual Income Limit	\$105,500	\$120,550	\$135,650	\$150,700				
Monthly Income	\$8,792	\$10,046	\$11,304	\$12,558				
Max. Monthly Gross Rent <sup>1</sup>	\$2,638	\$3,014	\$3,391	\$3,768				
Max. Purchase Price 5% down <sup>2</sup>	\$495,500	\$568,000	\$640,500	\$713,250				

Table A-20: 2021 Alameda County Ability to Pay for Housing and Fair Market Rent and Purchase Prices

		Number of Perso	ons in Househol	d
	1	2	3	4
Max. Purchase Price 20% down <sup>3</sup>	\$648,250	\$743,250	\$838,500	\$934,750
120-150% AMI				
Annual Income Limit	\$131,850	\$150,750	\$169,575	\$188,400
Monthly Income	\$10,988	\$12,563	\$14,131	\$15,700
Max. Monthly Gross Rent <sup>1</sup>	\$3,296	\$3,769	\$4,239	\$4,710
Max. Purchase Price 5% down <sup>2</sup>	\$559,400	\$646,200	\$732,400	\$818,700
Max. Purchase Price 20% down <sup>3</sup>	\$754,000	\$871,300	\$987,500	\$1,104,000
150-180% AMI				
Annual Income Limit	\$158,220	\$180,900	\$203,490	\$226,080
Monthly Income	\$13,185	\$15,075	\$16,958	\$18,840
Max. Monthly Gross Rent <sup>1</sup>	\$3,956	\$4,523	\$5,087	\$5,652
Max. Purchase Price 5% down <sup>2</sup>	\$682,600	\$786,900	\$890,600	\$994,500
Max. Purchase Price 20% down <sup>3</sup>	\$917,400	\$1,057,600	\$1,197,000	\$1,336,900
180-200% AMI				
Annual Income Limit	\$175,800	\$201,000	\$226,100	\$251,200
Monthly Income	\$14,650	\$16,750	\$18,842	\$20,933
Max. Monthly Gross Rent <sup>1</sup>	\$4,395	\$5,025	\$5,653	\$6,280
Max. Purchase Price 5% down <sup>2</sup>	\$763,300	\$879,300	\$994,700	\$1,110,100
Max. Purchase Price 20% down <sup>3</sup>	\$1,026,000	\$1,181,700	\$1,336,910	\$1,492,000
Notes: <sup>1</sup> 30% of income devoted to maximum monthly i <sup>2</sup> Assumes 95% loan (i.e., 5% down payment) @ <sup>3</sup> Assumes 80% loan (i.e., 20% down payment)	2.875% annual interest	rate and 30-year ter	m	9
Source: Zillow Mortgage Calculator				

Table A-20: 2021 Alameda County Ability to Pay for Housing and Fair Market Rent and Purchase Prices

#### A.5.4 **At-Risk Housing Assessment**

While there is an immense need to produce new affordable housing units, ensuring that the existing affordable housing stock remains affordable is equally important. Additionally, it is typically faster and less expensive to preserve currently affordable units that are at risk of converting to market-rate than it is to build new affordable housing.

The data in Table A-21 below comes from the California Housing Partnership's Preservation Database, the State's most comprehensive source of information on subsidized affordable housing at risk of losing its affordable status and converting to market-rate housing. However, this database does not include all deed-restricted affordable units in the State, so there may be atrisk assisted units in a jurisdiction that are not captured in this data table. There are no assisted units in Piedmont in the Preservation Database.

While there are no at-risk multi-family housing projects in Piedmont, the City does have nine affordable accessory dwelling units with rent restrictions expiring between 2025 and 2035.

Risk of Conversion	Piedmont	Alameda County	Bay Area
Low	0	23,040	110,177
Moderate	0	167	3,375
High	0	189	1,854
Very High	0	106	1,053
Total Assisted Units in Database	0	23,502	116,459

Table A-21: Assisted Units at Risk of Conversion, City of Piedmont

Universe: HUD, Low-Income Housing Tax Credit (LIHTC), USDA, and CalHFA projects. Subsidized or assisted developments that do not have one of the aforementioned financing sources may not be included.

While California Housing Partnership's Preservation Database is the State's most comprehensive source of information on subsidized affordable housing at risk of losing its affordable status and converting to market-rate housing, this database does not include all deed-restricted affordable units in the State. Consequently, there may be at-risk assisted units in a jurisdiction that are not captured in this data table. Housing Partnership uses the following categories for assisted housing developments in its database:

Very-High Risk: affordable homes that are at- risk of converting to market rate within the next year that do not have a known overlapping subsidy that would extend affordability and are not owned by a large/stable non-profit, mission-driven developer.

High Risk: affordable homes that are at-risk of converting to market rate in the next 1-5 years that do not have a known overlapping subsidy that would extend affordability and are not owned by a large/stable non-profit, mission-driven developer.

Moderate Risk: affordable homes that are at-risk of converting to market rate in the next 5-10 years that do not have a known overlapping subsidy that would extend affordability and are not owned by a large/stable non-profit, mission-driven developer.

Low Risk: affordable homes that are at- risk of converting to market rate in 10+ years and/or are owned by a large/stable non-profit, mission-driven developer.

Source: ABAG 2021 Pre-certified Housing Needs Data (California Housing Partnership, Preservation Database (2020))

Notes:

# Appendix B: Housing Capacity Analysis and Methodology

# Contents

Appendix E	B: Housing Capacity Analysis and Methodology	B-1			
Section B.1	on B.1 Introduction				
B.1.1	Overview and Purpose	B-2			
B.1.2	Regional Housing Needs Allocation	B-2			
B.1.3	Data	B-3			
Section B.2	Future Residential Development Potential	B-3			
B.2.1	Accessory Dwelling Units	B-3			
B.2.2	Entitled and Proposed Developments	B-5			
B.2.3	Density and Capacity Assumptions	B-6			
B.2.4	Methodology	B-8			
B.2.5	Suitability of Nonvacant Sites	B-11			
Section B.3	Adequacy of Residential Sites in Meeting RHNA	B- <u>28</u> 23			
B.3.1	Specific Plan	B- <u>29</u> 24			
B.3.2	Housing Sites Map	B- <u>32</u> 27			
B.3.3	Housing Sites Table	B- <u>34</u> 29			

# Section B.1 Introduction

## B.1.1 Overview and Purpose

According to California Government Code §65580-65589, the Housing Element must include an inventory of adequate sites that are zoned and available within the planning period to meet the jurisdiction's fair share of regional housing needs across all income levels. The sites inventory, in addition to projected accessory dwelling units (ADUs) and entitled or in process development projects, assists in



determining if the jurisdiction has enough developable land to meet its Regional Housing Needs Allocation (RHNA), given its current regulatory framework and market conditions. This Appendix details the sites inventory and supporting analysis methodology and assumptions.

# B.1.2 Regional Housing Needs Allocation

Jurisdictions must provide sufficient land to accommodate enough housing for all economic segments of the community. Compliance is determined by the jurisdiction's ability to provide adequate development capacity through appropriate development regulations and land use policies. The number of new units that must be accommodated is established through each jurisdiction's share of the region's projected housing needs for the planning period. This share for each jurisdiction is called the Regional Housing Needs Allocation (RHNA).

The Association of Bay Area Governments (ABAG), a regional planning agency, is responsible for distributing the RHNA to each jurisdiction within its nine-county region. The RHNA is distributed by income category.

For the 2023-2031 Housing Element update, Piedmont is allocated a RHNA of 587 units as follows:

- Extremely Low and Very Low Income (income less than 50 percent of AMI): 163 units (28 percent)
- Low Income (income of 50 to 80 percent of AMI): 94 units (16 percent)
- Moderate Income (income of 80 to 120 percent of AMI): 92 units (16 percent)
- Above Moderate Income (income greater than 120 percent of AMI): 238 units (40 percent)

For this Housing Element planning period, January 31, 2023, through January 31, 2031, the City must ensure the availability of adequate residential sites to accommodate these units. This Appendix provides an overview of the methodology used to evaluate the adequacy of sites within Piedmont and identifies such sites for future residential development to fulfill the City's share of regional housing needs.

### B.1.3 Data

The sites inventory analysis used data provided by the City, such as GIS data and building permit/entitlement information. The following is an overview of the data used:

- City GIS data, including Base Zoning Districts, General Plan Land Use designation, Existing Use, Assessor Parcel Number (APN), parcel size, etc.
- Accessory Dwelling Unit (ADU) applications and permit approval history
- Entitled projects and projects in the entitlement phase
- Prior housing element site inventories
- Annual Progress Reports filed with HCD during the 5<sup>th</sup> Cycle
- Zoning Code allowed density and floor area ratio standards (FAR)

# Section B.2 Future Residential Development Potential

## B.2.1 Accessory Dwelling Units

State laws in effect since January 1, 2018, have significantly eased the development standards and streamlined the approval process for Accessory Dwelling Units (ADUs). As a result, the City of Piedmont has experienced an increasing trend in ADU building permit issuance and production in recent years. Table B-1 shows the number of building permits issued for ADUs in Piedmont from 2018 through 2022.

	U
Year	Permitted ADUs
2018	14
2019	10
2020	21
2021	22
2022	26
Total	93
Annual Average	18.6
Source: City of Piedmont, 2022	

Over a 5-year period from 2018 through 2022, the City of Piedmont issued an average of 18.6 ADU building permits per year. Therefore, the City is estimating 18.5 ADUs to be produced each year, or 148 ADUs during the eight-year planning period, given recent historical trends.

In 2020, the City of Piedmont adopted an ADU Ordinance consistent with State law. Since then, the City has utilized SB 2 Grant Program funding to analyze the State compliant ADU Ordinance in Division 17.38 of the City Zoning Code, develop potential incentives for deed restricted affordable ADU development (e.g<sub>77.1</sub> allowing an additional ADU entitlement, allowing height limit and number of story increases, allowing an increased floor-to-area ratio, expanding the allowable square footage of garage conversions, etc.) and generate pre-approved ADU plans, which can help streamline application and approval of ADUs and JADUs. The ADU analysis and incentives were released for public review in October 2021.

The Housing Element incorporates feasible recommendations from this report to continue to incentivize ADU production to help meet the City's RHNA (see Section IV and below). Furthermore, the City will monitor ADU production and affordability throughout the planning period and implement additional actions if target ADU numbers are not being met (Programs 3.C and 3.D below). Programs in the Housing Element to further incentivize ADU production include:

- Program 1.B: Market-Rate Accessory Dwelling Units
- Program 1.C: Public Engagement for Accessory Dwelling Units
- Program 1.E: Require ADUs for New Single-Family Residence Construction
- Program 1.M: Manufactured and Mobile Home
- Program 3.B: Increase Number of Legal Accessory Dwelling Units
- Program 3.C: Monitoring Accessory Dwelling Unit Missed Opportunities
- Program 3.D: Monitoring Additional ADU Development Opportunities
- Program 3.E: Affordable Housing Fund
- Program 3.F: Incentives for Rent-Restricted ADUs
- Program 3.H: Monitor ADU Occupancy/Affordability

The City projects that given the programs identified above, an additional 12 ADUs (on average 1.5 ADUs per year) will be produced throughout the eight-year planning cycle and that ADU programs in the Housing Element will center on principles of diversity, equity, and access for ADUs (See Appendix F). Therefore, the City projects 160 total ADUs (148 ADUs based on recent historical trends plus 12 ADUs given ADU-specific programs in the Housing Element) will be constructed during the 6<sup>th</sup> cycle.

ABAG conducted a regional ADU affordability analysis to provide local governments in the region with assumptions for ADU affordability that can be used to assign projected ADUs to income categories. The ADU affordability assumptions identified in the ABAG analysis were applied to ADUs projected over the planning period are listed in Table B-2.

Income Level	Percent	ADU Projections
Extremely Low/Very Low	30%	48
Low	30%	48
Moderate	30%	48
Above Moderate	10%	16
	Total	160
Source: ABAG, 2021		

### Table B-2: Affordability per ABAG ADU Survey

In addition to utilizing the affordability assumptions identified by ABAG referenced above, the City has committed to conducting its own local survey of both ADU affordability levels and ADU occupancy in order to better understand the characteristics of its current ADU stock (see Program 3.H), and adjust assumptions or incentives to support the City's reliance on ADUs in the planning period. In addition, through Program 1.S, upon receipt of the letter from HCD outlining any potential noncompliance issues related to ADUs, the City will revise its ADU ordinance for compliance with State ADU law. This will also serve to increase the number of ADU applications during the planning period.

# B.2.2 Entitled and Proposed Developments

Because the RHNA projection period for the 2023-2031 Housing Element begins on June 30, 2022, housing developments that have been approved, permitted, or received a certificate of occupancy since the beginning of the RHNA projected period or that have been proposed or received entitlement and are not expected to be issued a certificate of occupancy or final permit on or after July 1, 2022, can be credited toward the RHNA (assuming they will be completed before the end of the planning period (January 31, 2031)). Table B-3 lists those projects that meet those criteria and can be credited toward the 6<sup>th</sup> Cycle RHNA. Entitled and proposed developments would result in 1 net new unit.

			Units by Income Level				
APN	Address	Status	Low	Moderate	Above Moderate	Total Net New <sup>1</sup>	
50-4579-41	89 Maxwelton Rd	Permit issued			1	1	
Total					1	1	
<sup>1</sup> No projects are located on parcels with existing residential units where the existing residential units will be demolished. Approved ADU associated with this project at 89 Maxwelton Road is accounted for in the ADU projections section. <i>Source: City of Piedmont</i>							

Table B-3: Approved/Entitled Developments
---

# B.2.3 Density and Capacity Assumptions

Table B-4 identifies the maximum allowed and realistic densities used in the site inventory analysis, in dwelling units per acre (du/ac), for zones that allow residential uses. The densities assume the City completes Programs 1.F, to increase the maximum allowed density in Zone B to 60 dwelling units per acre, Program 1.H to increase the maximum allowed density in Zone D to 81 dwelling units per acre, and Program 1.D to modify Zone A to allow religious institution affiliated housing in Zone A at densities of 21 dwelling units per acre.

	Zone	Maximum du/ac	Realistic du/ac <sup>1</sup>	Notes		
А	Single Family Residential	1 unit per site	1 unit per site	-		
A	Religious Institution Affiliated Housing	21 du/ac*	17 du/ac	*Requires Zone Amendment to allow religious institution affiliated housing		
В	Public Facilities	60 du/ac*	48 du/ac	*Requires Zone Amendment to allow 60 du/ac		
С	Multi-Family Residential	60 du/ac*	48 du/ac	*Requires Zone Amendment to allow 60 du/ac		
D	Commercial/Mixed Use Residential	81 du/ac*	65 du/ac	*Requires Zone Amendment to allow 81 du/ac		
Е	Single Family Residential Estate	1 unit per site	1 unit per site	_		
<sup>1</sup> Realistic	Realistic du/ac is calculated by discounting 20 percent of Maximum Du/Ac. See narrative below for more information.					

Table	B-4:	Density	Assumptions
-------	------	---------	-------------

The most recent multi-family development in Piedmont is the completion of former Program 1.B from the 5<sup>th</sup> Cycle Housing Element. The City approved the Linda Avenue townhome project in 2015, with construction completed in 2018. The project was built on a 0.35-acre site and reached 100 percent of the maximum allowed capacity of 20 units an acre, with seven new units completed. Based on comparable developments that have occurred in and near Piedmont (see Tables B-5 and B-89), a developer preference to utilize the most development potential as possible on a given site given land costs, best practices, capacity estimates utilized in prior housing element cycles, and the experience of other jurisdictions in analyzing realistic capacity, the City conservatively assumes a 20 percent density reduction from maximum allowed density for multifamily and residential mixed-use development projects in Zone D to account for potential site constraints. The projects in Table B-5, in particular, demonstrate the viability and trend to develop housing on sites of all sizes, at a range of densities similar to those proposed for Piedmont (i.e., 60-81 du/ac), and with similar development regulations as proposed for Zone C and Zone D in the Housing Element (see programs 1.G and 1.H). There is also significant regional evidence pointing to projects achieving densities greater than 100 percent by utilization of State density bonus incentives (see Tables B-5 and B-9). Since the State does not allow cities to project unit

potential produced through density bonuses in the Housing Element, the City maintains a conservative approach to estimating realistic density and realistic capacity.

The sites inventory proposes 60 housing units on a portion of 18 acres of City-owned land along Moraga Avenue, portions of which are currently used for the City corporation yard and as a City park. Another 83 units of lower income housing are sited on two sites larger than  $\frac{1}{2}$  acre in Zone D on Grand Avenue. In addition, the proposed sites inventory includes above moderate-income, multi-family housing on sites less than <sup>1</sup>/<sub>2</sub> acre in Zone D on Grand Avenue. Although Zone B and D do allow 100 percent non-residential development, the City has control over development on city owned sites in Zone B and there is no history in the past 30 years of any redevelopment of privately owned sites into entirely non-residential projects. The two most recent redevelopment projects include a 1997 mixed-use development (ground floor commercial with residential unit above) in Zone D at 1235 Grand Avenue and the 2015 Linda Avenue townhome project described above, which converted a commercial use into an entirely residential project. There is no local evidence of 100 percent commercial redevelopment during the past three decades, therefore the City maintains a conservative assumption that multi-family projects would be developed at 80 percent of the maximum allowed density in Zone B and D. Additionally, the City must comply with no-net loss provisions, and if any sites do not develop with the number of units as anticipated in the Housing Element, the City will identify additional sites to ensure adequate capacity for remaining RHNA throughout the planning period. To further facilitate residential development the Housing Element includes Program 1.H to modify development standards in Zone D to increase development potential and waive the ground floor commercial requirement to incentivize housing and Program 4.U. to modify the findings for Conditional Use Permits to reduce constraints to residential development.

As indicated in Table B-5, the development of small parcels (e.g., less than a quarter of an acre, and in some cases, less than a tenth of an acre) in the Bay Area is commonplace. Given high land values and unmet demand, the size of smaller parcels does not present an impediment to the redevelopment of these parcels for housing. In addition, the City is proposing programs 4.J Small Lot Housing Study and 4.K Small Lot Affordable Housing Study to study and undertake measures to promote the development of smaller lots.

In addition, to substantiate its assumptions in Zone D (maximum 81 du/acre), realistic capacity projections (80 percent of maximum density), and the inclusion of small lots in the sites inventory, the City conducted analyses of housing developments with a similar profile throughout the Bay Area (see Table B-5).

For example, the 4395 and 4429 Piedmont Avenue projects in Oakland both have a maximum allowable density of 79 dwelling units per acre, comparable to the 81 dwelling units per acre maximum density proposed in Zone D through Program 1.H. While 350 24th Street in Oakland is developing at 77 percent of its maximum density, projects such as 711 Walker Avenue and 4395 Piedmont Avenue in Oakland, 270 E. Empire Street in Santa Clara, and 107 G Street in Santa Rafael are all developing at 100 percent of maximum allowable density, or more.

In addition to Table B-5, the projects in Table B-89 include several examples of projects developing on nonvacant land at over 200 percent the maximum allowable density. These examples, provided from this fine-grained, site-by-site analysis in surrounding areas, demonstrate strong residential demand for high-density, multi-family residential development in the East Bay, even on nonvacant sites, and support the conservative assumptions the City of Piedmont is making in the sites inventory.

Table B-5: Density and Capacity Project Examples							
Project	City	Site Size (ac)	Allowed Density (max du/ac)	Units	Achieved Density (du/ac)	Affordable Units?	Percent Achieved
350 24th St.	Oakland	0.04	97 (450 sf/unit)	3	75	Ν	77%
711 Walker Ave.	Oakland	0.21	54 (800 sf/unit)	14	66	Ν	122%
4429 Piedmont Ave.	Oakland	0.17	79 (550 sf/unit)	10	58	Ν	73%
4395 Piedmont Ave.	Oakland	0.30	79	26	89	Ν	113%
107 G St.	San Rafael	0.17	44	10	59	Ν	135%
270 E Empire St.	Santa Clara	1.70	56	96	56	Y	100%
1309 Mission Rd.	South San Francisco	0.48	50	20	42	Ν	83%

Although not required, in order to understand development opportunities for higher density and mixed-use scenarios, the City conducted site feasibility analyses in the Spring and Summer of 2021 and a massing model in October 2022. The results of the original analysis, published in October 2021, indicate the feasibility of affordable residential mixed-use development on lots 0.45 acres and 0.80 acres when utilizing the State Density Bonus, with resulting densities up to 83 dwelling units per acre. Additional analyses demonstrated the possibility of a 100 percent residential project on a 0.65-acre lot, resulting in 62 units (96 du/ac). To facilitate these densities, the City will complete Programs 1.D, 1.F, and 1.H (as noted above) to increase base density in Zone D to 81 dwelling units per acre and to modify the standards in Zone D to increase height to four stories of residential and reduce parking to minimum one parking space per unit.

# B.2.4 Methodology

To create Housing Element sites inventory in compliance with State law, the City of Piedmont developed a comprehensive, iterative methodology to screen parcels for near-term development. The methodology is comprised of several phases described below.

# Phase 1a: Vacant Sites that Allow Residential

The City identified all vacant parcels that allow residential (per Table B-4). Parcels were determined to be vacant based on City GIS data, which classified vacant parcels from a previous

vacant land inventory. Then, City staff reviewed each parcel by APN and address to confirm vacant status of all parcels.

# Phase 1b: Nonvacant Sites that Have Residential Development Potential (See Section B.2.5)

Since the City is generally nearly built out, the City also identified nonvacant sites to analyze in the sites inventory. Parcels that were considered during this phase included:

- Religious institutions and their parking lots (AB 1851)
- City-owned land (subject to replacement or relocation of facilities for city operations)
- Multiple sites under the same ownership
- Parking lots
- Public land (e.g. EBMUD reservoir)
- Underutilized commercial and mixed-use sites

# Phase 2: Screening

Parcels that passed through Phase 1 were then screened using the criteria below:

- 1. The parcel does not have a current entitlement
- 2. Current use is not a right-of-way, utility, gas station, or other public use with no near-term redevelopment potential (e.g. utility sites)
- 3. Site has street access, or can be accessible through an easement by the same property owner

### Phase 3: Categorization

Remaining eligible parcels were assessed to determine which income levels they can accommodate. Each parcel was determined to be able to accommodate a specific income category given its maximum allowable density standards (see Table B-6). The lower income category threshold is consistent with the default density for Piedmont pursuant to Government Code §65583.2.

Density Allowed by Zone	Income Level			
< 20 dwelling units/acre	Above Moderate			
≥ 20 dwelling units/acre, less than 0.5 acres or greater than 10 acres in size	Moderate/Above Moderate			
≥ 20 dwelling units/acre, >.05 acres and <10 acres in size	Lower			
Source: LWC, HCD				

### Table B-6: Income Levels by Density

Per HCD guidance, sites accommodating lower-income housing should be between 0.5 and 10 acres in size. All sites originally considered lower income based on density, but whose lot size is smaller than 0.5 or larger than 10 acres were categorized for moderate or above moderate-income housing. Furthermore, there are several sites in Zone A which are conservatively classified for moderate income housing because they do not meet the site size criteria for lower income. These sites could be developed for religious institution affiliated housing pursuing to AB 1851, and therefore could potentially include a greater depth of affordability than is assumed in the sites inventory.

### Phase 4: Site-by-Site Assessment

Despite the screening analysis, some potential sites had existing development or other conditions (e.g., ownership, existing uses that were not likely to discontinue during the planning period, etc.) that preclude them from the sites inventory. The analysis included multiple rounds of site-by-site assessments and refinement of sites and zoning recommendations to ensure adequate capacity. Analysis was based on additional information from direct observation or firsthand experience from City staff. For example, parcels that had development potential (i.e., no built structures, City-owned) but were used for recreation or were otherwise not preferred as housing sites were not included. Additionally, sites that had previously been excluded from the inventory were revisited subject to certain conditions, such as zoning amendments, coordinated replacement of city-facilities and operations to maintain service, or inclusion in a specific plan study. (For more information on a proposed specific plan study, see Section B.3.1. and Program 1.L)

As part of its site-by-site analysis, the City also commissioned two economic reports to analyze the feasibility of development of City-owned property at the Civic Center, along with modernizing civic uses. The first report, dated August 1, 2022, analyzed the feasibility of developing 40 low-income and 13 moderate-income units at the Civic Center and found that the Civic Center would need at least 0.5 acres and additional funding or regulatory incentives, such as a density of 100 units per acre (this density could include use of a density bonus), to develop these units. The report found Piedmont overall to be attractive to affordable housing developers because of its "highest resource" designation.

The second report analyzed the feasibility of developing 13 to 18 moderate-income or above moderate-income housing units at no more than 5 stories at 801 Magnolia Avenue in the City's Civic Center area. The report concluded that 13 to 18 units could fit at 801 Magnolia at densities that would not require higher than five stories, and that the coordinated development under a Civic Center Master Plan and provision of additional funding sources or other development incentives would be needed to increase feasibility. These efforts illustrate the City's thoroughness in its site evaluations and commitment to facilitating the development of housing.

The result of these economic studies, combined with public input received from April through November 2022 resulted in refinement to the sites inventory and inclusion of additional sites.

This site-by-site analysis included an evaluation of environmental and infrastructure constraints, which are described in Appendix C. All identified sites have access to infrastructure and utilities, with water and sewer capacity to support proposed development. The only exceptions are the few lots without current street frontage, which would require an access easement across an existing parcel and lateral sewer and water extensions from the nearest street, as noted in Table B-11. In addition, East Bay Municipal Utility District (EBMUD) provided notice that general water and sewer capacity exists for the potential housing development but that individual project sponsors will be responsible for the cost of any main extensions and will need to work with EBMUD to plan for water and sewer service infrastructure.

#### Phase 5: Parcels in Prior Housing Elements

Vacant parcels from both the 4<sup>th</sup> and 5<sup>th</sup> Cycles and non-vacant parcels from the 5<sup>th</sup> Cycle can be reused in this Housing Element (the 6<sup>th</sup> Cycle) to accommodate lower-income housing, but they must be rezoned to allow projects with at least 20 percent of the units affordable to lower income households to be permitted by-right. While the 5<sup>th</sup> Cycle listed 58 vacant sites in Zone A and Zone E, the City did not rely on any of these vacant sites to accommodate the 5<sup>th</sup> Cycle lower-income RHNA. In the 5<sup>th</sup> Cycle, the City relied on redevelopment of two commercial sites in Zone D, 29 Wildwood Avenue and 1201 Grand Avenue, for 6 lower income units. Neither 5<sup>th</sup> Cycle site is being reused in this 6<sup>th</sup> Cycle sites inventory. Therefore, all 6<sup>th</sup> Cycle sites are eligible for use without limitations or rezoning with the specifications above.

#### B.2.5 Suitability of Nonvacant Sites

Since residential land in Piedmont is generally nearly built out, the sites inventory includes nonvacant sites. Nonvacant sites are relied on to accommodate more than 50 percent of the City's lower income RHNA. Therefore, the City conducted an analysis to determine if substantial evidence exists to support the premise that housing can be accommodated on these sites and/or existing uses on these sites will be discontinued during the planning period (2023-2031). Nonvacant parcels primarily include relatively large properties (over 0.50 acres) irrespective of current use, underutilized sites with surface parking, and commercial buildings where the existing uses are of marginal economic viability, or the structures are at or near the end of their useful life. Screening for potential sites considered market conditions and recent development trends throughout the Bay Area and the State and utilized conservative assumptions in projecting units well below observed densities for residential and mixed-use projects.

Additionally, proposed Programs 1.D (Religious Affiliated Housing), 1.G (Facilitating Multi-family Development in Zone C), 1.H (Increase Allowances for Housing in Zone D), 4.L (Allow Parking Reductions for Multi-Family, Mixed-Use, and Affordable Projects) and 4.Q (Parking Reductions for Persons with Disabilities, Seniors, and Other Housing Types) will modify development standards and reduce or eliminate parking (or replacement parking) for special needs populations and for multi-family, mixed-use, and affordable projects. With implementation of these programs, parking standards are not an impediment to redevelopment of nonvacant sites to include housing,

especially for sites where zoning will be amended to allow for increased densities per the various programs identified in this Housing Element. Several sites are envisioned to incorporate existing parking lots and the existing buildings as part of the site redevelopment (for example sites with existing commercial development, like Ace Hardware and Mulberry's market, can be reconfigured to include modified parking, commercial uses, and housing). Additional sites have excess parking which can be repurposed into housing without the need to relocate or replace parking (for example, religious institution sites). Existing single-family sites in Zones C and D would be redeveloped as multi-family housing, and as noted above, changes to parking requirements would help facilitate intensification of use. The site capacity studies, described in Section B.2.3. analyzed redevelopment and provision of parking in line with the proposed parking reduction programs.

Table B-7 provides an overview of five nonvacant sites in Piedmont that can accommodate lower income housing. As indicated in Table B-9, all of the sites are proposed to allow 21 to 81 dwelling units per acre. The sites listed in Table B-7 have a wide variety of uses including City Corporation Yard, <u>office and commercial uses</u>, and a church. The uses on the <u>two-four</u> City-owned <u>siessites</u> are not impediments, as the City has control over the function and development of the property. The character and opportunity for redevelopment of the three privately owned sites is provided below:

# Ace Hardware located at 1221 Grand Ave, APN: 50-4557-15-1, Land Use Category: Mixed Use

This site is currently home to a single-story commercial building operating as an Ace Hardware, built prior to 1990, and consists of 0.65 acres of land. The parcel provides a large surface parking lot which takes up approximately half the site, with 26 parking spaces. Historical aerial imagery shows that the current structure predates 1980. The site is oriented towards Grand Avenue, one of the City's busiest thoroughfares. At a proposed density of 81 du/ac the site could potentially provide up to 53 housing units for the City- (while 42 units are projected in the sites inventory). The parcel has not demonstrated an increase in improvement value relative to total value in the past decade with an average annual improvement value increase of 0.76% per year over the past 10 years. There are no known impediments that would potentially prevent the future redevelopment of this parcel to include multi-family residential development.

- The age of the structure and large quantity of surface parking make it a candidate for redevelopment, particularly with the greater density and additional land use allowances as proposed in Program 1.H (Increase Allowances for Housing in Zone D), as well as Program 4.L (Allow Parking Reductions for Multi-Family, Mixed-Use, and Affordable Projects) and Program 4.Q (Parking Reductions for Persons with Disabilities, Seniors, and Other Housing Types) to reduce parking requirements for special needs populations and for multi-family, mixed-use, and affordable projects as proposed under the Housing Element. This site is also well served by public transit. The modification of standards and the reduction of parking requirements through the various zoning code amendment and

<u>parking reduction programs will ensure the</u> existing use <u>woulddoes</u> not <u>beact as</u> an impediment to redevelopment of the site. Additionally, the City has received a letter of property owner interest in developing the property for multi-family residential use during the <u>6th</u> cycle.

Moreover, to facilitate redevelopment of the Zone D sites along Grand Avenue, the City is pursuing a Priority Development Area (PDA) designation to secure State funding to incentivize and support affordable housing development in this area.

### Office building located at 1337 - 1375 Grand Ave, APN: 50-4558-15-2, Land Use Category: Mixed Use

This site consists of two single-story office buildings connected by a breezeway, built in 1989. The location houses several medical offices and a Sylvan Learning location. The parcel is oriented as a corner lot and includes two parking lots that comprise approximately half of the parcel area, along the City's busiest throughfare, one <u>corner of the buildings</u> facing Sunnyside Avenue and another with access from Linda Avenue. The parking lots provides provide approximately 30 parking spots with no landscaping on the property. The site consists of <u>0</u>.63 acres and at a proposed density of 81 du/ac could -accommodate up to 53 housing units- (while 41 units are projected in the sites inventory). The parcel has not demonstrated an increase in improvement value relative to total value in the past decade with an average annual improvement value increase of 1.46% per year over the past 10 years. Investments in the property have centered around maintenance and upkeep.

Based on aerial imagery, the current buildings date back to the early 1990s. The site is well-served by public transit. The age of the structure and large quantity of surface parking make it a candidate for redevelopment, particularly with the greater density-and, additional land use allowances-as, and parking reductions proposed under the in Program 1.H (Increase Allowances for Housing Element. These in Zone D), Program 4.L (Allow Parking Reductions for Multi-Family, Mixed-Use, and Affordable Projects), and Program 4.Q (Parking Reductions for Persons with Disabilities, Seniors, and Other Housing Types), which would reduce parking requirements for special needs populations and for multi-family, mixed-use, and affordable development proposals. The modification of standards and the reduction of parking requirements through the various zoning code amendment and parking reduction programs will ensure these existing uses woulddo not beact as an impediment to redevelopment of the site. Additionally, the City has received a letter of property owner interest in developing the property for multi-family residential use during the <u>6<sup>th</sup></u> cycle.

Moreover, to facilitate redevelopment of the Zone D sites along Grand Avenue, the City is pursuing a Priority Development Area (PDA) designation to secure State funding to incentivize and support affordable housing development in this area.

### Church and school located at 5201 Park Blvd, APN: 51-4820-11-18, Land Use Category: Residential - House of Worship

5201 Park <u>Blvd.Boulevard</u> currently houses two-story Zion Lutheran Church and a twostory <u>branch\_ofstructure</u>, <u>built in 1955</u>, that until recently housed the Renaissance International School, <u>builtwhich left the property</u> in <u>19552023</u>. Park Boulevard is an arterial roadway. The parcel has a large surface parking lot providing approximately 50 parking spaces and shares the lot with an adjacent parcel\_(Zion Lutheran Church owns both <u>parcels where the parking lot is located</u>). The parcel is surrounded by unused open space area and is across the street from an open space area. The parcel has 2.22 acres and at a proposed density of 21 du/ac a maximum of 47 units could potentially occupy this site-(while <u>37</u> units are projected for this site in the sites inventory). The parcel has not demonstrated an increase in improvement value relative to total value in the past decade with an average annual improvement value increase of 1.35% per year over the past 10 years.

The church school site has been included because of the opportunity for affordable housing reflected in AB 1851 and AB 2244. AB 1851 and AB 2244 facilitate the provision of affordable housing on religious institution property and prohibits cities from requiring the replacement of parking spaces lost due to the construction of housing units, eliminating up to 50 percent of the required number of spaces (Government Code §65913.6). The existing use would not be an impediment to redevelopment of the site. The City is also proposing Program 1.D (Religious Affiliated Housing), Program 4.L (Allow Parking Reductions for Multi-Family, Mixed-Use, and Affordable Projects), and Program 4.Q (Parking Reductions for Persons with Disabilities, Seniors, and Other Housing Types) to reduce parking requirements for special needs populations and for multi-family, mixed-use, and affordable development of the site, especially for development in zones that will be modified per the various zoning code amendment programs. Additionally, the City has received a letter of property owner interest in developing a large portion of the property for multi-family residential use during the 6<sup>th</sup> cycle.

Table B-7, below, provides data on the nonvacant sites included in the sites inventory designated for lower income units.

APN	Address		Site Size (ac)	Existing Use	Lower Income Unit Capacity <sup>1</sup>
051 482001118	5201 Park Blvd.	А	2.22	Church	37

#### Table B-7: Existing Uses on Lower Income Sites

APN	Address	Zone	Site Size (ac)	Existing Use	Lower Income Unit Capacity <sup>1</sup>
048A700200303 and 050 457906100, et al.	898 Red Rock Rd. and Red Rock/Moraga Ave.	В	8.99 and 1.49	Corporation Yard, Park, Corporation Yard Parking	60
050 455801502	1337 Grand Ave.	D	0.63	Commercial	41
050 455701501	1221 Grand Ave.	D	0.65	Commercial	42
				Total	180
<sup>1</sup> Assumes zoning amendm Source: City of Piedmon	ents consistent with Program t, LWC	ns 1.D, 1.	F, 1.H, and 1.L		

Table B-7: Existing Uses on Lower Income Sites

In addition to identifying non-vacant sites for accommodating lower income unit capacity, sites with existing improvements have been identified as sites suitable to accommodate housing for moderate and above-moderate income households during the planning period. These properties have not been the site of significant capital improvements over the last decades (See Table B-8) and in general contain improvements and uses that would not form an impediment to redevelopment during the planning period. In each case, the property has either not seen any meaningful capital investment or the owner has indicated that they would be open to redeveloping the property during the planning period.

# Wells Fargo 356 Highland Ave (Terrace), APNs: 50-4623-5, 50-4623-6-2 Land Use Category: Mixed Use

This address contains 2 parcels, the terrace which is on APN 50-4623-5 and the two-story primary building which is currently occupied by a bank and office spaces, built in 1972 or earlier, on APN 50-4623-6-2. The total acreage of the two parcels is <u>0</u>.32 acres and with a proposed density of 81 du/ac could potentially create up to 26 new units. The building and terrace occupy tangential parcels<sub>7</sub>, owned by the same entity. The parcels have not demonstrated an increase in improvement value relative to total value in the past decade with an average annual improvement value increase of 1.26% per year over the past 10 years. The According to City staff's local knowledge of the site, the bank has reduced staffing at its Civic Center location since the end of the COVID-19 pandemic. The decline in demand for storefront banking services in Piedmont is consistent with banks shuttering across California according to S&P Global Market Intelligence data. In 2021, California experienced a net loss of 269 individual bank locations statewide, the highest loss of any U.S. state.<sup>1</sup> During this time, Wells Fargo experienced the greatest net loss of banking locations of all bank institutions nationwide with 267 closures. The decrease in demand of

<sup>&</sup>lt;sup>1</sup> "US bank branch closures increase 38% to new record high in 2021," S&P Global Market Intelligence

<u>service, the</u> property has not undergone any significant capital improvements in the last decade, <u>this combined with and</u> the age of the improvements <u>would not cause, combined,</u> <u>show how</u> the existing uses <u>towould not</u> be an impediment towards future redevelopment.

### CitiBank & Mulberry's Market 333/335 Highland Ave, APNs: 50-4624-10, 50-4624-11 | Land Use Category: Mixed Use

This address contains two parcels. APN 50-4624-10 contains Citibank (333 Highland Ave) and Mulberry's Market (335 Highland Ave). APN 50-4624-11, both built inprior to 1972 or earlier, is. APN 50-4624-11 is a paved area which contains surface parking and a connection to the adjacent building's (Bank of America) parking lot and access to Vista Ave. The one-story CitiBank and Mulberry's Market one-story and has entrancehave entrances oriented towards the street and parking lot with nine parking spots in the commercial strip. The total acreage of the two parcels is 0.29 acres and with a proposed density of 81 du/ac a maximum of 24 new units could be built. Although the building located on APN 50-4624-10 shows an increase in improvement value over the past decade, recent transfers are due to changes in the trust and a restructuring of ownership, not a sale of the property. There has been a decrease in service and reduced hours of operation for CitiBank locations within Piedmont and in nearby Oakland, indicating a lack of market demand for the storefront banking use. Additionally, as discussed above, the net closures of California banks point towards an ongoing trend of diminishing uses of retail banking services in California. In 2021, Citigroup had a net loss of 34 CitiBank locations nationwide.

A review of the building permits showshows that investments made in recent years are general maintenance improvements, such as an HVAC replacement in 2022 (valued at \$45,000), rather than significant investments in property upgrades or expansion. Thus, the improvements The HVAC replacement is standard maintenance rather than an indicator of sustained investment and is not a significant capital improvement that would preclude interest in redevelopment of the site within the planning period (also see Table B-8 for information regarding percentage changes in annual value of nonvacant sites). In addition, the City has received a letter of property owner interest in developing the property for multi-family residential use during the 6<sup>th</sup> cycle. Thus, the improvements or existing use would not cause the existing uses to be an impediment towards future redevelopment.

### Bank of America 345 Highland Ave, APN: 50-4624-12, Land Use Category: Mixed Use

This single parcel contains 0.15 acres of land and is currently occupied by a Bank of America branch, built in 1972 or earlier, on the corner of Highland Avenue and Vista Avenue. The building is two-stories and is oriented on the street corner with a shared parking lot teshared with the small commercial strip to the north. The parcel contains approximately eight parking spaces. The parcel has not had an increase in improvement value relative to total assessed value in the past decade with an average annual

improvement value increase of .82% per year over the past 10 years. The property has not undergone any significant capital improvements in the last decade, this combined with the age of the improvements would not cause the existing uses to be an impediment towards future redevelopment0.82 percent per year over the past 10 years. As discussed above, the net closures of California banks point towards an ongoing trend of diminishing uses of retail banking services statewide. In 2021, Bank of America experienced the fifth greatest net loss of banking locations of all bank institutions nationwide with 166 closures. There has been decrease in service and reduced hours of operation at this Bank of America location and the one on Piedmont Avenue in Oakland, and Bank of America permanently closed a neighborhood retail storefront, located nearby on Fruitvale and MacArthur in Oakland within the last year.

The property has not undergone any significant capital improvements in the last decade. In addition, the City has received a letter of property owner interest in developing the property for multi-family residential use during the 6<sup>th</sup> cycle. This, combined with the age of the improvements, reduced parking requirements under Housing Element Programs 4.L and 4.Q, and a decrease in customer demand and hours of operation since the end of the COVID-19 pandemic similar to Wells Fargo and CitiBank indicates the existing uses would not be an impediment to future redevelopment.

### Dental office and Dance School located at 1333 Grand Ave, APN: 50-4557-2, Land Use Category: Mixed Use

This single parcel sits on <u>0</u>.14 acres of land and currently contains a two-story commercial building, built in 1961, with a dance studio on the first floor and a dental office on the second floor. The parcel is a corner lot and provides five parking spots at the rear of the building. At a proposed density of 81 du/ac the site could potentially create a maximum of 18 units in the City. The parcel has not demonstrated an increase in improvement value relative to total value in the past decade with an average annual improvement value increase of 1.23% per year over the past 10 years. Additionally, proposed Program 4.L (Allow Parking Reductions for Multi-Family, Mixed-Use, and Affordable Projects) and Program 4.Q (Parking Reductions for Persons with Disabilities, Seniors, and Other Housing Types) under the Housing Element programs to reduce parking requirements will remove parking as a possible impediment to development. These existing uses would not be an impediment to redevelopment of the site.

Moreover, to facilitate redevelopment of the Zone D sites along Grand Avenue, the City is pursuing a Priority Development Area (PDA) designation to secure State funding to incentivize and support affordable housing development in this area. (See Program 1.U).

### Medical office building located at 1331 Grand Ave, APN: 50-4557-4-1, Land Use Category: Mixed Use

The parcel located at 1331 Grand Ave currently contains a two-story medical office building, built circa 1991, on  $\underline{0}$ .14 acres with structured parking occupying the first floor.

The building faces Grand Avenue. At a proposed density of 81 du/ac the site could potentially create a maximum of 18 units in the City. The parcel has not demonstrated an increase in improvement value relative to total value in the past decade with an average annual improvement value increase of 1.31% per year over the past 10 years. Additionally, proposed Program 4.L (Allow Parking Reductions for Multi-Family, Mixed-Use, and Affordable Projects) and Program 4.Q (Parking Reductions for Persons with Disabilities, Seniors, and Other Housing Types) under the Housing Element to reduce parking requirements will remove parking as a possible impediment to development. These existing uses would not be an impediment to reducelopment of the site.

Moreover, to facilitate redevelopment of the Zone D sites along Grand Avenue, the City is pursuing a Priority Development Area (PDA) designation to secure State funding to incentivize and support affordable housing development in this area (See Program 1.U).

### Single-family home located at 1327 Grand Ave, APN: 50-4557-5, Land Use Category: Mixed Use

This parcel is a three-story single-family home, built in 1924, sitting on 0.11 acres of land with one parking space occupying part of the first floor. The home faces Grand Avenue and contains landscaping in the front and rear yards. The home was last sold in 2010 for \$915,000. At a proposed density of 81 du/ac the parcel could potentially provide a maximum of 9 units for the City. The parcel has not demonstrated an increase in improvement value relative to total value in the past decade with an average annual improvement value increase of 1.09% per year over the past 10 years. There are no known impediments that would potentially prevent the future redevelopment of this parcel to include multi-family residential development. Additionally, proposed Program 4.L (Allow Parking Reductions for Persons with Disabilities, Seniors, and Other Housing Types) under the Housing Element programs to reduce parking requirements will remove parking as a possible impediment to development.

Moreover, to facilitate redevelopment of the Zone D sites along Grand Avenue, the City is pursuing a Priority Development Area (PDA) designation to secure State funding to incentivize and support affordable housing development in this area (See Program 1.U).

### Single-family home located at 1321 Grand Ave, APN: 50-4557-6, Land Use Category: Mixed Use

This parcel is a three-story single-family home sitting on  $\underline{0}$ .11 acres of land with one parking space occupying part of the first floor and contains landscaping in the front yard. The building faces Grand Avenue. The structure was built in 1914. At a proposed density of 81 du/ac the parcel could accommodate 9 units for the City. The parcel has not demonstrated an increase in improvement value relative to total value in the past decade with an average annual improvement value increase of 0.42% per year over the past 10 years. There are no known impediments that would potentially prevent the future

redevelopment of this parcel to include multi-family residential development. <u>Additionally</u>, <u>proposed Program 4.L</u> (Allow Parking Reductions for Multi-Family, Mixed-Use, and <u>Affordable Projects</u>) and Program 4.Q (Parking Reductions for Persons with Disabilities, <u>Seniors</u>, and Other Housing Types) under the Housing Element to reduce parking requirements will remove parking as a possible impediment to development. The City has received a letter of property owner interest in developing the property for multi-family residential use during the 6<sup>th</sup> cycle.

Moreover, to facilitate redevelopment of the Zone D sites along Grand Avenue, the City is pursuing a Priority Development Area (PDA) designation to secure State funding to incentivize and support affordable housing development in this area (See Program 1.U).

# Single-family home located at 1311 Grand Ave, APN: 50-4557-7, Land Use Category: Mixed Use

This parcel is a three-story single-family home, built in 1914, sitting on 0.11 acres of land. The home does not have an off-street parking space and faces Grand Avenue and contains landscaping in the front yard. According to the Alameda County Assessor, the property has not sold since 1992. At a proposed density of 81 du/ac the parcel could accommodate 9 units for the City. The parcel has not demonstrated an increase in improvement value relative to total value in the past decade with an average annual improvement value increase of 0.33% per year over the past 10 years. There are no known impediments that would potentially prevent the future redevelopment of this parcel to include multi-family residential development. Additionally, proposed Program 4.L (Allow Parking Reductions for Persons with Disabilities, Seniors, and Other Housing Types) under the Housing Element to reduce parking requirements will remove parking as a possible impediment to development. The City has received a letter of property owner interest in developing the property for multi-family residential use during the 6<sup>th</sup> cycle.

Moreover, to facilitate redevelopment of the Zone D sites along Grand Avenue, the City is pursuing a Priority Development Area (PDA) designation to secure State funding to incentivize and support affordable housing development in this area (See Program 1.U).

#### 1243 Grand Ave, APN: 50-4557-8, Land Use Category: Mixed Use

This parcel is a two-story single-family home sited on 0.11 acres of land and provides one parking space on the parcel. The building faces Grand Avenue and contains landscaping in the front and rear yards. The home was built in 1923 and has not recorded any significant new improvements. At a proposed density of 81 du/ac the parcel could accommodate 9 units for the City. The home was last sold in 2022 for \$1,800,000. While the property has seen investment in improvements in the past several years, the current property owner has indicated to the City via email that they would be willing to consider a redevelopment offer should it arise. during the planning period. Additionally, proposed Program 4.L (Allow Parking Reductions for Multi-Family, Mixed-Use, and Affordable

Projects) and Program 4.Q (Parking Reductions for Persons with Disabilities, Seniors, and Other Housing Types) under the Housing Element programs to reduce parking requirements will remove parking as a possible impediment to development.

Moreover, to facilitate redevelopment of the Zone D sites along Grand Avenue, the City is pursuing a Priority Development Area (PDA) designation to secure State funding to incentivize and support affordable housing development in these areas (See Program 1.U).

### Single-family home located at 1239 Grand Ave, APN: 50-4557-9, Land Use Category: Mixed Use

This parcel is a two-story single-family home sitting on 0.11 acres of land and provides one parking space on the parcel. The building faces Grand Avenue and contains landscaping in the front and rear yards. The home was built in 1923 and has not recorded any significant new improvements. At a proposed density of 81 du/ac the parcel could accommodate 9 units for the City. The parcel has not demonstrated an increase in improvement value relative to total value in the past decade with an average annual improvement value increase of 0.42% per year over the past 10 years. There are no known impediments that would potentially prevent the future redevelopment of this parcel to include multi-family residential development. Additionally, proposed Program 4.L (Allow Parking Reductions for Multi-Family, Mixed-Use, and Affordable Projects) and Program 4.Q (Parking Reductions for Persons with Disabilities, Seniors, and Other Housing Types) under the Housing Element programs to reduce parking requirements will remove parking as a possible impediment to development. Lastly, the City has received a letter of property owner interest in developing the property for multi-family residential use during the 6<sup>th</sup> cycle.

Moreover, to facilitate redevelopment of the Zone D sites along Grand Avenue, the City is pursuing a Priority Development Area (PDA) designation to secure State funding to incentivize and support affordable housing development in this area (See Program 1.U).

### Mixed use building located at 1235 Grand Ave, APN: 50-4557-10, Land Use Category: Mixed Use

This parcel is a two-story structure, built in 1923, with a <u>vacant</u> retail store on the ground floor and <u>twoone</u> residential <u>unitsunit</u> on the second floor. The building sits on <u>0</u>.11 acres of land and <u>is</u> oriented towards Grand Avenue. The parcel <u>does not provide any parking</u> spacesprovides a 1-car garage for the housing unit. The parcel was last sold in 1996 for \$249,000. At a proposed density of 81 du/ac the parcel could potentially accommodate of 9 units. The parcel has not demonstrated an increase in improvement value relative to total value in the past decade with an average annual improvement value increase of 1.29% per year over the past 10 years. There are no known impediments that would potentially prevent the future redevelopment of this parcel to include multi-family residential development. Additionally, proposed Program 4.L (Allow Parking Reductions for Multi-Family, Mixed-Use, and Affordable Projects) and Program 4.Q (Parking

Reductions for Persons with Disabilities, Seniors, and Other Housing Types) under the Housing Element programs to reduce parking requirements will remove parking as a possible impediment to development. Lastly, the City has received a letter of property owner interest in developing the property for multi-family residential use during the 6<sup>th</sup> cycle. Moreover, to facilitate redevelopment of the Zone D sites along Grand Avenue, the City is pursuing a Priority Development Area (PDA) designation to secure State funding to incentivize and support affordable housing development in this area (See Program 1.U).

### Single-family home located at 1246 Grand Ave, APN: 51-4638-15-3, Land Use Category: Mixed Use

This parcel is a two-story single-family home, built in 1951, sitting on 0.11 acres of land facing Grand Avenue and adjacent to a gas station. The parcel contains one parking space with landscaping at the front of the home. The home was last sold in 2013 for \$675,000. At a proposed density of 81 du/ac the parcel could accommodate -9 units on this site. The parcel has not demonstrated an increase substantial increases in improvement value relative to total value in the past decade with an average annual improvement value increase of 0.94% per year over the past 10 years. There are no known impediments that would potentially prevent the future redevelopment of this parcel to include multi-family residential development. Additionally, proposed Program 4.L (Allow Parking Reductions for Multi-Family, Mixed-Use, and Affordable Projects) and Program 4.Q (Parking Reductions for Persons with Disabilities, Seniors, and Other Housing Types) under the Housing Element programs to reduce parking requirements will remove parking as a possible impediment to development.

Moreover, to facilitate redevelopment of the Zone D sites along Grand Avenue, the City is pursuing a Priority Development Area (PDA) designation to secure State funding to incentivize and support affordable housing development in this area (See Program 1.U).

#### Plymouth United Church of Christ (424 Monte Vista Ave. Oakland, CA 94611)

This address is home to Plymouth United Church of Christ, a single-story church in Oakland, built in 1959, with parcels that fall within Piedmont. In Piedmont, 5 parcels exist associated with this address. One parcel, (Olive Ave, APN: 50-927-4-3, Land Use Category: Residential - House of Worship) contains the church's parking lot and abuts Olive Avenue in Piedmont. The other four parcels are vacant land providing approximately 25 parking spots with <u>areas of</u> sparse vegetation and include the following:

- Olive Ave, APN: 50-927-5, Land Use Category: Residential House of Worship
- Olive Ave, APN: 50-927-6, Land Use Category: Residential House of Worship
- Olive Ave, APN: 50-927-7, Land Use Category: Residential House of Worship
- Oakland Ave, APN: 50-927-13, Land Use Category: Residential House of Worship

The total acreage from the 5 parcels totals  $\underline{0}$ .48 acres. With a proposed density of 21 du/ac, developing this land could accommodate 10 additional units in the City. The current building has not expanded in recent years and does not impede future development on

the surrounding sites. The City has received a letter of property owner interest in developing the property for multi-family residential use during the <u>cycle6<sup>th</sup></u> cycle. Additionally, proposed Program 1.D (Allow Religious Affiliated Housing), Program 4.L (Allow Parking Reductions for Multi-Family, Mixed-Use, and Affordable Projects) and Program 4.Q (Parking Reductions for Persons with Disabilities, Seniors, and Other Housing Types) under the Housing Element programs to reduce parking requirements will remove parking as a possible impediment to development.

# Piedmont Community Church and Linda Beach Cooperative Preschool located at 400 Highland Ave, APN: 50-4623-4, Land Use Category: Residential - House of Worship

400 Highland Ave houses Piedmont Community Church and Linda Beach Cooperative Preschool, built in 1921 with a later wing and other additions built prior to 1990. Both buildings are two-stories and wrap-around an open space courtyard. The back of the building provides five parking spaces with a long private driveway. The location has 1.5 acres of land which at a proposed density of 21 du/ac could accommodate 31 new housing units for the City- (while 25 units are projected for this site in the sites inventory). The parcel has not demonstrated an increase in improvement value relative to total value in the past decade with an average annual improvement value increase of 1.10% per year over the past 10 years. The City has received a letter of property owner interest in developing the property with multi-family residential use during the  $6^{th}$  cycle, and the current use does not impede potential for redevelopment during the planning period. Additionally, proposed Program 1.D (Allow Religious Affiliated Housing), Program 4.L (Allow Parking Reductions for Multi-Family, Mixed-Use, and Affordable Projects) and Program 4.Q (Parking Reductions for Persons with Disabilities, Seniors, and Other Housing Types) under the Housing Element programs to reduce parking requirements will remove parking as a possible impediment to development.

### Kehilla Community Synagogue located at 1300 Grand Ave, APN: 50-4636-35, Land Use Category: Residential - House of Worship

This site is home to Kehilla Community Synagogue, built in 1952, which sits on 0.4 acres of land. The two-story building <u>sites</u> is on a corner lot. The parcel provides 17 <u>surface</u> parking spaces with a small courtyard outside of the building. At a proposed density of 21 du/ac the location could -accommodate 8 housing units for the City. The parcel has not demonstrated <u>ana substantial</u> increase in improvement value relative to total value in the past decade with an average annual improvement value increase of 0.76% per year over the past 10 years. The City has received a letter of property owner interest in developing the property with multi-family residential use during the <u>6<sup>th</sup></u> cycle, and the current use does not impede potential for redevelopment during the planning period. Additionally, proposed Program 1.D (Allow Religious Affiliated Housing), Program 4.L (Allow Parking Reductions for Multi-Family, Mixed-Use, and Affordable Projects) and Program 4.Q (Parking Reductions for Persons with Disabilities, Seniors, and Other Housing Types) under the

Housing Element programs to reduce parking requirements will remove parking as a possible impediment to development.

### Corpus Christi Elementary School located at 4925 Park Blvd, APN: 11-4812-11-10, Land Use Category: Residential - House of Worship

This address houses Corpus Christi Elementary School, a religious affiliated elementary school, built in 1951, located adjacent to Corpus Christi Church (on a separate parcel). The building has areas with one-story and two-stories and is located on a corner lot. The parcel provides a large parking lot behind the building with approximately 55 parking spaces. The location has 1.49 acres of land and at a proposed density of 21 du/ac could accommodate 31 additional housing units for the City, (while 25 units are projected for this site in the sites inventory). The parcel has not demonstrated an increase in improvement value relative to total value in the past decade with an average annual improvement value increase of 1.03% per year over the past 10 years. The City has received a letter of property owner interest in developing the property with multi-family residential use during the 6<sup>th</sup> cycle, and the current use does not impede potential for redevelopment during the planning period. Additionally, proposed Program 1.D (Allow Religious Affiliated Housing), Program 4.L (Allow Parking Reductions for Multi-Family, Mixed-Use, and Affordable Projects), and Program 4.Q (Parking Reductions for Persons with Disabilities, Seniors, and Other Housing Types) under the Housing Element programs to reduce parking requirements will remove parking as a possible impediment to development.

APN	Address	Tenant(s)/Use	Land Use Category	Zone	2012-2022 improveme nts Change in Value	Improvements change 2012- 2022 as % of 2022 value	Annual Change in Value 2012-2022
050 462300500	356 HIGHLAND AVE (terrace)	Vacant (Wells Fargo at address)	mixed use	D	\$0	0.00%	0.00%
050 462300602	356 HIGHLAND AVE	Wells Fargo	mixed use	D	\$323,480	12.59%	1.26%
050 462401000	333 HIGHLAND AVE	CitiBank/Mulberry's Market	mixed use	D	\$477,414	29.60%	2.96%
050 462401100	333 HIGHLAND AVE	CitiBank/Mulberry's Market parking lot	mixed use	D	\$0	0.00%	0.00%
050 462401200	345 HIGHLAND AVE	Bank of America	mixed use	D	\$77,434	8.17%	0.82%
050 455700200	1333 GRAND AVE	Dental Office and Dance School	mixed use	D	\$183,446	12.33%	1.23%
050 455700401	1331 GRAND AVE	Multiple Tenants	mixed use	D	\$104,475	13.11%	1.31%
050 455700500	1327 GRAND AVE	Single Family Residential Home	mixed use	D	\$119,920	10.86%	1.09%

Table B-8: Above Moderate Non-Vacant Sites Improvement Value Changes

#### Table B-8 summarizes the relevant factors for these sites.

	Table B-8: Above Moderate Non-Vacant Sites, Improvement Value Changes												
APN	Address	Tenant(s)/Use	Land Use Category	Zone	2012-2022 improveme nts Change in Value	Improvements change 2012- 2022 as % of 2022 value	Annual Change in Value 2012-2022						
050 455700600	1321 GRAND AVE	Single Family Residential Home	mixed use	D	\$14,454	4.24%	0.42%						
050 455700700	1311 GRAND AVE	Single Family Residential Home	mixed use	D	\$6,192	3.27%	0.33%						
050 455700800	1243 GRAND AVE	Single Family Residential Home	mixed use	D	\$372,494	28.44%	2.84%						
050 455700900	1239 GRAND AVE	Single Family Residential Home	mixed use	D	\$6,953	4.18%	0.42%						
050 455701000	1235 GRAND AVE	Store/Office with Apartments/Lofts	mixed use	D	\$91,718	12.95%	1.29%						
051 463801503	1246 GRAND AVE	Single Family Residential Home	mixed use	D	\$73,294	9.40%	0.94%						
051 482001118	5201 PARK BLVD	Renaissance International SchoolZion Lutheran Church	residential - house of worship	A	\$209,530	13.49%	1.35%						
050 455801502	1337 GRAND AVE	Multiple Tenants	mixed use	D	\$764,010	14.61%	1.46%						
050 455701501	1221 GRAND AVE	Ace Hardware	mixed use	D	\$69,638	7.65%	0.76%						
050 092700403	OLIVE AVE	Plymouth United Church of Christ Church Parking Lot	residential - house of worship	A	\$250	0.64%	0.06%						
050 092700500	OLIVE AVE	Plymouth United Church vacant land	residential - house of worship	A	\$0	0.00%	0.00%						
050 092700600	OLIVE AVE	Plymouth United Church vacant land	residential - house of worship	A	\$0	0.00%	0.00%						
050 092700700	OLIVE AVE	Plymouth United Church vacant land	residential - house of worship	A	\$0	0.00%	0.00%						
050 092701300	OAKLAND AVE	Plymouth United Church vacant land	residential - house of worship	A	\$0	0.00%	0.00%						
050 462300400	400 HIGHLAND AVE	Piedmont Community Church/Linda Beach Cooperative Preschool	residential - house of worship	A	\$220,006	10.95%	1.10%						
051 463603500	1300 GRAND AVE	Kehilla Community Synagogue	residential - house of worship	of A \$203,680		7.56%	0.76%						
051 481201110	4925 PARK BLVD	Corpus Christi Elementary School (adjacent to Corpus Christi Church)	residential - house of worship	A	\$119,767	10.29%	1.03%						

#### Table B-8: Above Moderate Non-Vacant Sites, Improvement Value Changes

Development trends in the Bay Area and across the State demonstrate the intensification of underutilized properties into multi-family and <u>highhigher</u>-density residential mixed-use projects. Piedmont has experience in this type of redevelopment with Piedmont Station Townhouses on Linda Avenue (a former PG&E substation site on less than 1/2 acre), which was completed in

2017. This project produced 7 units on 0.35 acres for a density of 20 dwelling units per acre with units selling for an average of \$1.85 million. However, redevelopment of nonvacant sites with higher densities is occurring in neighboring Oakland and provides insight on potential interest indemand for redevelopment in Piedmont for market-rate and affordable housing.

Table B-9 identifies nine recently developed, planned, and proposed residential projects in Oakland and the surrounding region on nonvacant parcels. Some of these projects are being constructed on relatively small sites that had existing low density uses on underutilized lots, which are similar to the conditions in <u>Piedmonton Piedmont's</u> opportunity sties, as described above. Furthermore, many of the examples in Table B-9 are within 4 to 6 story buildings, which are allowed by-right or with a density bonus, under the <u>Housing Element's</u> proposed changes to Piedmont's Zone B, C, and D regulations. The size of the sites ranges from 0.27 to 1.77 acres and the existing uses include churches, public facilities, and commercial. By-right densities range from about 30 to almost 200 dwelling units per acre, with most sites utilizing more than the allowed density due to utilization of <u>one or more</u> density <u>bonusbonuses</u>. However, several of the projects in Table B-89 are within the range proposed by the City (see Table B-4). This correlation shows a trend of development in the region to redevelop low-density commercial buildings into mid-rise multi-family.

City	Address	Site Size (ac)	Previous Use	Built Height	Final Unit Count	Number of Affordable Units	By- Right Density (du/ac)	Density Bonus?	Status	Built Density (du/ac)	% of Max Density
Oakland	230 W MacArthur Blvd.	0.27	Gas Station (1 story)	6 stories	57	6	31	Y	Under Construction	211	681%
Oakland	285 12th St.	0.34	Parking Lot	7 stories	65	65	65	Y	In Design Stage	191	294%
Oakland	3419 San Pablo Ave.	0.35	Commercial Building and Parking Lot	7 stories	60	60	55	Y	In Design Stage	171	311%
Oakland	7120 Hawley St.	0.5	Warehouse (1 story)	6 stories	59	59	54	Y	Under Construction	118	219%
Oakland	532 Union St.	0.62	Parking Lot	6 stories	110	0	110	N	Complete 2021	177	161%
Oakland	2372 International Blvd.	0.63	Agnes Memorial Church (Other commercial and industrial non-historic buildings) (1 story)	4 stories	60	60	99	Y	Entitlements 2020	95	96%
Oakland	115 E 15th St.	0.66	Parking Lot	5 stories	92	91	63	Y	Complete 2014	139	221%
Oakland	430 Broadway	1.37	County Probation Department (4 stories)	8 stories	150	150	198	Y	Preliminary Concept	109	55%

Table B-9: Development on Nonvacant Sites in Oakland and the Bay Area

City	Address	Site Size (ac)	Previous Use	Built Height	Final Unit Count	Number of Affordable Units	By- Right Density (du/ac)	Density Bonus?	Status	Built Density (du/ac)	% of Max Density
Walnut Creek	1880-1888 Trinity Ave.	0.65	Religious Facility (2 stories)	4 stories	45	45	50	Y	Complete 2020	68	136%

Table B-9: Development on Nonvacant Sites in Oakland and the Bay Area

As discussed in Section B.2.3, the City of Piedmont also conducted a site feasibility analyses on smaller lots (0.45 acres, 0.65 acres, and 0.80 acres) that indicates the feasibility of affordable residential mixed-use development with densities up to 83 dwelling units per acre when utilizing the State Density Bonus and a possibility of 100 percent residential projects at up to 96 units per acre. To encourage the redevelopment of nonvacant sites with higher-density residential uses, including housing affordable to households with lower incomes, the City proposes multiple programs to provide financial assistance, incentives, and regulatory concessions. These include, but aren't limited to:

- Program 1.B: Market-Rate Accessory Dwelling Units
- Program 1.D: Allow Religious Institution Affiliated Housing Development in Zone A
- Program 1.E: Require ADUs for New Single-Family Residence Construction
- Program 1.F-1.H: Increase Allowances for Housing in Zones B, C, and D
- Program 1.J: SB 9 Facilitation Amendments
- Program 1.L: Moraga Canyon Specific Plan
- Program 1.Q: Density Bonus Ordinance
- Program 1.R: Lower-Income Sites Modifications to Address Shortfall
- Program 1.T: On- and Off-Site Improvement Standards
- Program 1.U: Priority Development Area Designation
- Program 3.D: Affordable Housing Fund
- Program 4.J: Small Lot Housing Study
- Program 4.K: Small Lot Affordable Housing Study
- Program 4.L: Allow Parking Reductions for Multi-Family, Mixed-Use, and Affordable Projects
- Program 4.M: Allow Multi-Family and Residential Mixed-Use Projects by Right Subject to Objective Standards
- Program 4.W: Place-Based Improvement Priority Program

- Program 7.D: Fair Housing Task Force
- Program 7.E: Fair Housing Mobility Program

As described above, many of the nonvacant housing sites identified in the City have underperforming uses and/or excess capacity. Based on recent development trends throughout the Bay Area and proactive efforts on the part of the City to encourage redevelopment of nonvacant sites, these sites are likely to redevelop during the planning period to provide much needed housing in the City of Piedmont.

### Section B.3 Adequacy of Residential Sites in Meeting RHNA

Table B-10 summarizes the City's methods for satisfying its RHNA and outlines the unit capacity of the sites inventory based on density assumptions provided above (Tables B-4 and B-5). Based on ADU projections (Table B-2), entitled projects (Table B-3), and available sites (Table B-11), the City has capacity for 644 units across all income categories, resulting in a 10 percent, or 58-unit, surplus over the RHNA.

	Extremely Low	Very Low	Low	Moderate	Above Moderate	Total					
RHNA	See Very Low	See Very Low 163 94		92	238	587					
Approved/Entitled Projects	-	-	-	-	1	1					
Remaining RHNA	163	94	92	237	586						
ADUs	See Very Low	48	48	48	16	160					
Site Inventory <sup>1,2</sup>	1	80 <sup>3</sup>		67	237	484					
Total Capacity	2	76		115	253	644					
Surplus		19		23	16	58					
<sup>1</sup> . See Table B-10 for the compl <sup>2</sup> . See Section B.3.1 for informa <sup>3</sup> . For calculation purposes, extr	tion on the Specific F		e totals	were grouped.							

The scenario in Table B-10 relies on zoning amendments, identified in previous sections, to ensure adequate capacity for all income levels. With completion of these amendments (Program 1.D, Program 1.F, Program 1.H, and Program 1.L), the City will have adequate capacity in all income categories, as shown in Table B-11. In addition, the City proposes a program to facilitate lot splits in single-family residential areas, as allowed under Senate Bill 9. The expected increase in new housing units under this program is not included in the estimated development potential in single-family zones. The City will monitor development during the 6<sup>th</sup> Cycle planning period, and will identify additional sites for housing development, if needed, to maintain availability of adequate sites.

AB 725 requires that 25 percent of a city's above-moderate income RHNA and 25 percent of the city's moderate-income RHNA be met on sites which accommodate four or more units per site. As shown in Table B-10, approximately three-fourths (180 units) of Piedmont's above moderate-income RHNA (238 units) is expected to occur on multi-family or mixed-use sites or as part of a specific plan (see Section B.3.1). Similarly, almost three-fourths (67 units) of the moderate income RHNA (92 units) are expected on sites accommodating 4 or more units.

Source: City of Piedmont, LWC

#### B.3.1 Moraga Canyon Specific Plan

As part of Program 1.L: Specific Plan, the City of Piedmont proposes to include four City-owned parcels along Moraga Avenue in Moraga Canyon in the northeastern portion of the City into a new Specific Plan. The parcels included in the Specific Plan study area are: APN 050 457901900, 050 457908000, 048A700200303, and 050 457906100. North of Moraga Avenue are two parcels, totaling approximately 13.4 acres, that contain Coaches Field and Kennelly Skate Park recreational facilities, the City's Public Works Department corporation yard, two small parking lots, and open space on sloping terrain. South of Moraga Avenue are two parcels, totaling approximately 4.85 acres, that provide an open space area, named Blair Park. The proposed Specific Plan study area abuts Mountain View Cemetery to the north, and single-family residential neighborhoods to the east, south, and west.

Together, the four City-owned parcels and public right-of-way total approximately 18.25 acres. The City has the ability to subdivide the parcels and declare them to be surplus under the Surplus Land Act (SLA- California Government Code §54222 et seq.) with the purpose of allowing for the development of a minimum of 132 housing units at all income levels, while continuing to provide on-site City facilities and services. Parcelization and use of the notice and transfer provisions in the Surplus Land Act will help facilitate development of the large parcel at the site (APN 048A700200303 – 11.90 acres) to create affordable housing for lower-income households; affordability will be required through the Specific Plan process (see below).

These sites provide a viable development opportunity for mixed-income residential in a variety of housing forms, including single-family, duplex, and multi-family types. The City proposes to prepare a specific plan (Government Code §65450 et. seq) for the area to accommodate housing needs, incorporate existing amenities, modernize current city functions for efficiency, and minimize potential impacts. Park and recreational uses will be reconfigured and remain in the study area as an integral amenity, with the parking to be reconfigured, as needed, as part of the specific plan. The specific plan will also be designed to accommodate the City corporation yard vehicle storage as efficiently as possible, with the potential for some of the storage uses to be relocated off-site, if needed, to ensure adequate space for intended residential development.

The two largest subareas, located and accessed from Moraga Avenue, are relatively flat and provide the greatest potential for affordable multi-family development. Utilization of the State Density Bonus can increase yield, reduce development constraints, and contribute to greater affordability options. The development expected north of Coaches Field with steeper topography is anticipated to be lower density and at above moderate-income prices/rents. Grading and access will be addressed during the specific plan process.

The sites inventory (Table B-11) demonstrates that the above 132 housing units could be accommodated on two parcels north of Moraga Avenue. The number of units accommodated south of Moraga Avenue (Blair Park and the Moraga Avenue right-of-way from Highland Avenue to the northern limit of the City border) is undetermined. The distribution of housing units would be established through the specific plan process. Including Blair Park and the related Moraga

Avenue public right-of-way in the specific plan study area provides the City design flexibility and a more comprehensive analysis of all the City-owned land in Moraga Canyon.

The City proposes Program 1.L (Specific Plan) in Section IV of the Housing Element to clarify how the City will phase the project, ensure affordable housing development, and produce at least 60 units of lower income housing and 72 units of above moderate-income housing.

There are no known impediments to development. In part, the City has identified this area for development because it has long recognized that the City facilities in the study area need improvement. In 2017, the City hired Callander & Associates to develop a plan to expand Coaches Field to provide an under-14 soccer field. Kennelly Skate Park is underused, due in part to its location. Because they were largely repurposed and adapted from unrelated uses, the buildings and facilities in the Public Works corporation yard <u>are inefficient and</u> do not optimally serve the City's facility and vehicle fleet maintenance needs. An efficient and modern corporation yard is desired. The acreage surrounding the corporation yard and Coaches Field to the north, east and west is vacant and available for improvement. Blair Park is unimproved and underused. The preparation of a Moraga Canyon Specific Plan provides the opportunity to plan improvements to City facilities along with the desired housing, develop a financing plan, and schedule their implementation.

The City issued a request for proposals (RFP) seeing professional services for the preparation of a Moraga Canyon Specific Plan on January 23, 2023. Proposals were received on March 13, 2023 and contract execution and project kick-off are expected to occur by the end of <u>MayJuly</u> 2023. There are no known impediments to the development of housing within the study area. The scope of services detailed in the RFP include but are not limited to the following:

- Detailed guidance on phasing and subdivision that accommodates the 60 units of lowerincome housing and 72 units of above moderate-income housing identified for the study area in Housing Element program 1.L and the Sites Inventory and that prioritizes and expedites the identification of a site for the development of affordable housing that meets the criteria and timelines to secure Alameda County Measure A-1 funding. (The due date for the City to gain County approval of a project using Measure A-1 funding is December 31, 2024.);
- The preparation of a surplus land declaration;
- A program of implementation measures including regulations, programs, infrastructure projects, and financing measures necessary to implement the Specific Plan; and
- An evaluation of the economic feasibility of the Specific Plan.

As described by Program 1.L, if no exclusive negotiating agreement is finalized by the end of 2026, the City will identify alternative sites by June 2027 to accommodate replacement RHNA, if necessary.

To facilitate redevelopment of the City owned land in Moraga Canyon, the City is pursuing a Priority Development Area (PDA) designation to secure State funding to incentivize and support affordable housing development in this area (See Program 1.U). Figure B-1 provides a preliminary conceptual plan of the proposed Moraga Canyon Specific Plan study area potential site development and housing units.

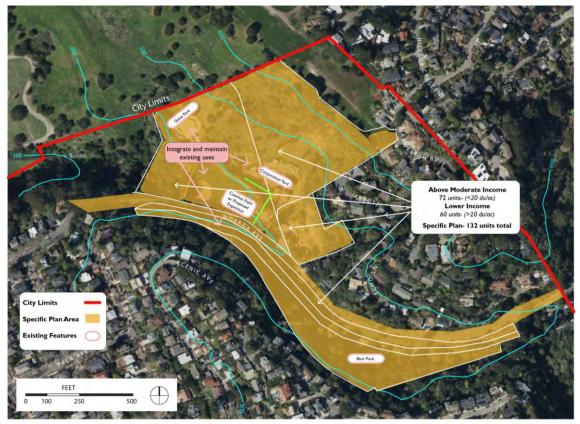


Figure B-1: Preliminary Conceptual Plan for Development on City-owned Property (Specific Plan)

### B.3.2 Housing Sites Map

Figure B-2, below, shows the inventory of Housing Element sites by income category.

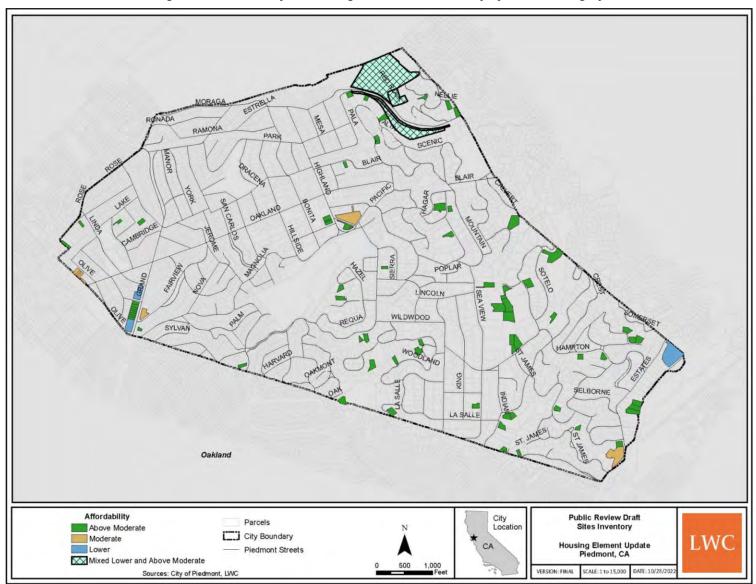


Figure B-2: Draft 6th Cycle Housing Element Site Inventory by Income Category

#### B.3.3 Housing Sites Table

Table B-11 lists the parcels in the City's Housing Element sites inventory with unit capacity by income category. Each of the sites listed below have been evaluated and determined to have no environmental constraints that could limit the production of housing, as shown in Table C-10: 6<sup>th</sup> Cycle Housing Element Site Inventory by Environmental Constraints in Appendix C.

Table B-11: Draft 6th Cycle Housing Element Site Inventory by	Income Category
---	-----------------

				_	-			-				
APN	Address	Existing Land Use	Zone	GP Land Use Category	Acres	Existing Density	Proposed Density	Units Max	Units Realistic	Income	Infrastructure	In Previous Cycles?
050 086000400	1069 WINSOR AVE	Residential- Vacant	А	Low Density Residential	0.19	1 unit per lot	1 unit per lot	1	1	Above Moderate		N
050 092800400	770 KINGSTON AVE	Residential- Vacant	А	Low Density Residential	0.19	1 unit per lot	1 unit per lot	1	1	Above Moderate	water/sewer extension needed	N
050 092801301	KINGSTON AVE	Residential- Vacant	А	Low Density Residential	0.12	1 unit per lot	1 unit per lot	1	1	Above Moderate		N
050 455001500	HOWARD AVE	Residential- Vacant	А	Low Density Residential	0.11	1 unit per lot	1 unit per lot	1	1	Above Moderate		N
050 455104100	NACE AVE	Residential- Vacant	А	Low Density Residential	0.21	1 unit per lot	1 unit per lot	1	1	Above Moderate		N
050 457100101	MORAGA AVE at Pala	Residential- Vacant	А	Low Density Residential	0.21	1 unit per lot	1 unit per lot	1	1	Above Moderate		N
050 457902001	MORAGA AVE owned by 261 Scenic	Residential- Vacant	А	Low Density Residential	0.15	1 unit per lot	1 unit per lot	1	1	Above Moderate		N
050 457903300	1 MAXWELTON ROAD	Residential- Vacant	А	Low Density Residential	0.26	1 unit per lot	1 unit per lot	1	1	Above Moderate	water/sewer extension needed	N
050 457904300	14 NELLIE AVE	Residential- Vacant	А	Low Density Residential	0.27	1 unit per lot	1 unit per lot	1	1	Above Moderate		N
050 457905601	1 ABBOTT WAY	Residential- Vacant	А	Low Density Residential	0.13	1 unit per lot	1 unit per lot	1	1	Above Moderate		N
050 460101802	156 SCENIC AVE	Residential- Vacant	А	Low Density Residential	0.09	1 unit per lot	1 unit per lot	1	1	Above Moderate		N
050 460102003	162 SCENIC AVE	Residential- Vacant	А	Low Density Residential	0.16	1 unit per lot	1 unit per lot	1	1	Above Moderate		N
050 460104400	279 SCENIC AVE	Residential- Vacant	А	Low Density Residential	0.29	1 unit per lot	1 unit per lot	1	1	Above Moderate		N
050 462104601	538 BLAIR AVE	Residential- Vacant	А	Low Density Residential	0.13	1 unit per lot	1 unit per lot	1	1	Above Moderate		N
051 466801934	REQUA PL	Residential- Vacant	А	Low Density Residential	0.26	1 unit per lot	1 unit per lot	1	1	Above Moderate		N
051 467603400	148 HAZEL LN	Residential- Vacant	А	Low Density Residential	0.21	1 unit per lot	1 unit per lot	1	1	Above Moderate		N
051 469301000	780 HIGHLAND AVE	Residential- Vacant	А	Low Density Residential	0.11	1 unit per lot	1 unit per lot	1	1	Above Moderate		N
051 469900902	551 MOUNTAIN AVE	Residential- Vacant	А	Low Density Residential	0.17	1 unit per lot	1 unit per lot	1	1	Above Moderate		N
051 470000500	415 PACIFIC AVE	Residential- Vacant	А	Low Density Residential	0.60	1 unit per lot	1 unit per lot	1	1	Above Moderate		N
051 471302300	14 LITTLEWOOD DR	Residential- Vacant	А	Low Density Residential	0.83	1 unit per lot	1 unit per lot	1	1	Above Moderate		N
051 473200400	117 WOODLAND WAY	Residential- Vacant	А	Low Density Residential	0.20	1 unit per lot	1 unit per lot	1	1	Above Moderate		N
051 473300702	WILDWOOD GARDENS	Residential- Vacant	А	Low Density Residential	0.17	1 unit per lot	1 unit per lot	1	1	Above Moderate		Ν

				-	-			-				
APN	Address	Existing Land Use	Zone	GP Land Use Category	Acres	Existing Density	Proposed Density	Units Max	Units Realistic	Income	Infrastructure	In Previous Cycles?
051 473301800	WISTARIA WAY	Residential- Vacant	А	Low Density Residential	0.32	1 unit per lot	1 unit per lot	1	1	Above Moderate		Ν
051 473600202	85 WILDWOOD GARDENS	Residential- Vacant	А	Low Density Residential	0.37	1 unit per lot	1 unit per lot	1	1	Above Moderate	water/sewer extension needed	Ν
051 473602301	370 WILDWOOD AVE	Residential- Vacant	А	Low Density Residential	0.11	1 unit per lot	1 unit per lot	1	1	Above Moderate		Ν
051 473602307	WILDWOOD AVE	Residential- Vacant	А	Low Density Residential	0.27	1 unit per lot	1 unit per lot	1	1	Above Moderate		Ν
051 473902100	OAK RD	Residential- Vacant	А	Low Density Residential	0.31	1 unit per lot	1 unit per lot	1	1	Above Moderate		Ν
051 474502907	PORTAL AVE	Residential- Vacant	А	Low Density Residential	0.31	1 unit per lot	1 unit per lot	1	1	Above Moderate		Ν
051 478600800	62 FARRAGUT AVE	Residential- Vacant	А	Low Density Residential	0.24	1 unit per lot	1 unit per lot	1	1	Above Moderate		Ν
051 482800703	280 INDIAN RD	Residential- Vacant	А	Low Density Residential	0.36	1 unit per lot	1 unit per lot	1	1	Above Moderate		Ν
051 482801003	280 INDIAN RD	Residential- Vacant	А	Low Density Residential	0.23	1 unit per lot	1 unit per lot	1	1	Above Moderate		Ν
051 482800904	280 INDIAN RD	Residential- Vacant	А	Low Density Residential	0.23	1 unit per lot	1 unit per lot	1	1	Above Moderate		Ν
051 480303700	403 HAMPTON RD	Residential- Vacant	А	Low Density Residential	0.23	1 unit per lot	1 unit per lot	1	1	Above Moderate		Ν
051 480901002	50 ST JAMES PL	Residential- Vacant	А	Low Density Residential	0.14	1 unit per lot	1 unit per lot	1	1	Above Moderate		Ν
051 481201700	SANDRINGHAM RD	PGE Site	А	Low Density Residential	0.27	1 unit per lot	1 unit per lot	1	1	Above Moderate		Ν
051 480901900	22 VALANT PL	Residential- Vacant	А	Low Density Residential	0.19	1 unit per lot	1 unit per lot	1	1	Above Moderate		Ν
051 481302200	ST JAMES DR	Residential- Vacant	А	Low Density Residential	0.14	1 unit per lot	1 unit per lot	1	1	Above Moderate		Ν
051 481801600	111 SANDRINGHAM RD	Residential- Vacant	А	Low Density Residential	0.21	1 unit per lot	1 unit per lot	1	1	Above Moderate		Ν
051 481900100	490 HAMPTON RD	Residential- Vacant	А	Low Density Residential	0.20	1 unit per lot	1 unit per lot	1	1	Above Moderate		Ν
051 481902000	440 HAMPTON RD	Residential- Vacant	А	Low Density Residential	0.20	1 unit per lot	1 unit per lot	1	1	Above Moderate		Ν
051 482003300	PARK BLVD	Residential- Vacant	А	Low Density Residential	0.37	1 unit per lot	1 unit per lot	1	1	Above Moderate		Ν
051 482003500	PARK BLVD	Residential- Vacant	А	Low Density Residential	0.37	1 unit per lot	1 unit per lot	1	1	Above Moderate		Ν
051 482003700	PARK BLVD	Residential- Vacant	А	Low Density Residential	0.46	1 unit per lot	1 unit per lot	1	1	Above Moderate		Ν
051 482600600	HUNTLEIGH RD	Residential- Vacant	А	Low Density Residential	0.32	1 unit per lot	1 unit per lot	1	1	Above Moderate		Ν

Table B-11: Draft 6th Cycle Housing Element Site Inventory by Inco	ome Category
--	--------------

					-			-				
APN	Address	Existing Land Use	Zone	GP Land Use Category	Acres	Existing Density	Proposed Density	Units Max	Units Realistic	Income	Infrastructure	In Previous Cycles?
051 482600900	139 LEXFORD RD	Residential- Vacant	А	Low Density Residential	0.29	1 unit per lot	1 unit per lot	1	1	Above Moderate		Ν
051 482600700	145 LEXFORD RD	Residential- Vacant	А	Low Density Residential	0.30	1 unit per lot	1 unit per lot	1	1	Above Moderate		Ν
051 470104603	43 BELLEVUE AVE	Residential- Vacant	E	Estate Residential	0.26	1 unit per lot	1 unit per lot	1	1	Above Moderate		Ν
051 472800104	26 SEA VIEW AVE	Residential- Vacant	Е	Estate Residential	0.39	1 unit per lot	1 unit per lot	1	1	Above Moderate	water/sewer extension needed	Ν
051 472800401	26 SEA VIEW AVE	Residential- Vacant	Е	Estate Residential	0.71	1 unit per lot	1 unit per lot	1	1	Above Moderate	water/sewer extension needed	Ν
051 472800502	GLEN ALPINE RD	Residential- Vacant	Е	Estate Residential	0.71	1 unit per lot	1 unit per lot	1	1	Above Moderate	water/sewer extension needed	Ν
051 472800503	GLEN ALPINE RD	Residential- Vacant	E	Estate Residential	0.13	1 unit per lot	1 unit per lot	1	1	Above Moderate	water/sewer extension needed	Ν
051 472800604	74 SEA VIEW AVE	Residential- Vacant	E	Estate Residential	0.75	1 unit per lot	1 unit per lot	1	1	Above Moderate	water/sewer extension needed	Ν
051 472802000	5 HAMPTON RD	Residential- Vacant	E	Estate Residential	0.55	1 unit per lot	1 unit per lot	1	1	Above Moderate		Ν
051 472802100	5 HAMPTON RD	Residential- Vacant	E	Estate Residential	0.53	1 unit per lot	1 unit per lot	1	1	Above Moderate		N
051 480201300	17 GLEN ALPINE RD	Residential- Vacant	E	Estate Residential	0.47	1 unit per lot	1 unit per lot	1	1	Above Moderate		Ν
051 480201600	INDIAN GULCH RD	Residential- Vacant	E	Estate Residential	0.26	1 unit per lot	1 unit per lot	1	1	Above Moderate		Ν
051 480300101	70 SOTELO AVE	Residential- Vacant	E	Estate Residential	1.06	1 unit per lot	1 unit per lot	1	1	Above Moderate		Ν
048A700200303	898 RED ROCK RD	Corporation Yard	В	Parks, Recreation and Open Space	11.90	5 du/ac	TBD/SP	0	72	Above Moderate		Ν
050 462300500	356 HIGHLAND AVE (terrace)	Commercial	D	Mixed Use	0.04	20 du/ac	81 du/ac	3	2	Above Moderate		Ν
050 462300602	356 HIGHLAND AVE	Commercial	D	Mixed Use	0.28	20 du/ac	81 du/ac	23	18	Above Moderate		Ν
050 462401000	333 HIGHLAND AVE	Commercial	D	Mixed Use	0.22	20 du/ac	81 du/ac	18	14	Above Moderate		Ν
050 462401100	333 HIGHLAND AVE	Commercial	D	Mixed Use	0.07	20 du/ac	81 du/ac	6	5	Above Moderate		Ν
050 462401200	345 HIGHLAND AVE	Commercial	D	Mixed Use	0.15	20 du/ac	81 du/ac	12	10	Above Moderate		Ν
050 455700200	1333 GRAND AVE	Commercial	D	Mixed Use	0.14	20 du/ac	81 du/ac	12	9	Above Moderate		Ν
050 455700401	1331 GRAND AVE	Commercial	D	Mixed Use	0.14	20 du/ac	81 du/ac	12	9	Above Moderate		Ν

GP Land In Existing Land Units Units Existing Proposed APN Address Zone Use Acres Income Infrastructure Previous Use Density Density Max Realistic Cycles? Category Above 1327 GRAND AVE Residential D 9 6 050 455700500 Mixed Use 0.11 20 du/ac 81 du/ac Ν Moderate Above 1321 GRAND AVE D 9 6 050 455700600 Residential Mixed Use 0.11 20 du/ac 81 du/ac Ν Moderate Above D 9 050 455700700 1311 GRAND AVE Residential Mixed Use 6 0.11 20 du/ac 81 du/ac Ν Moderate Above 050 455700800 1243 GRAND AVE Residential D Mixed Use 0.11 20 du/ac 81 du/ac 9 6 Ν Moderate Above 050 455700900 1239 GRAND AVE Residential D Mixed Use 0.11 20 du/ac 81 du/ac 9 6 Ν Moderate Above D 050 455701000 1235 GRAND AVE Mixed Use Mixed Use 0.11 20 du/ac 81 du/ac 9 5 Ν Moderate Above D 051 463801501 1246 GRAND AVE Residential Mixed Use 0.11 20 du/ac 81 du/ac 9 6 Ν Moderate Parks. TBD w/ Parks and Private Recreation Above В MORAGA AVE 3.73 TBD/SP 0 Specific Ν 050 457901900 5 du/ac Open Space and Open Moderate Plan Space Parks. TBD w/ Parks and Private Recreation Above В 050 457908000 MORAGA AVE 1.12 TBD/SP 0 Specific Ν 5 du/ac **Open Space** and Open Moderate Plan Space **Subtotal Above Moderate** 237 Residential - House Low Densitv А 2.22 37 051 482001118 5201 PARK BLVD 1 unit per lot 21 du/ac 46.6 Ν Lower Residential Of Worship Parks, Recreation В 048A700200303 898 RED ROCK RD Corporation Yard 11.90 5 du/ac TBD/SP 0 30 Lower Ν and Open Space Public 050 457906100 643 MORAGA AVE Corporation Yard В 1.50 5 du/ac TBD/SP 0 30 Ν Lower Facilities 050 455801502 D 1337 GRAND AVE Ν Commercial Mixed Use 0.63 20 du/ac 81 du/ac 51 41 Lower 050 455701501 D 42 1221 GRAND AVE Commercial Mixed Use 0.65 20 du/ac 81 du/ac 53 Lower Ν Subtotal Lower 180 **Residential - House** Low Density 050 092700403 OLIVE AVE А 0.16 1 unit per lot 21 du/ac 3 3 Moderate Ν Residential Of Worship Residential - House Low Density 050 092700500 OLIVE AVE А 0.08 1 unit per lot 21 du/ac 2 2 Moderate Ν Of Worship Residential **Residential - House** Low Density А 050 092700600 OLIVE AVE 0.08 1 unit per lot 21 du/ac 2 2 Moderate Ν Of Worship Residential

Table B-11: Draft 6th Cycle Housing Element Site Inventory by Income Category

APN	Address	Existing Land Use	Zone	GP Land Use Category	Acres	Existing Density	Proposed Density	Units Max	Units Realistic	Income	Infrastructure	In Previous Cycles?
050 092700700	OLIVE AVE	Residential - House Of Worship	А	Low Density Residential	0.08	1 unit per lot	21 du/ac	2	2	Moderate		Ν
050 092701300	OAKLAND AVE	Residential - House Of Worship	А	Low Density Residential	0.08	1 unit per lot	21 du/ac	2	1	Moderate		Ν
050 462300400	400 HIGHLAND AVE	Residential - House Of Worship	А	Low Density Residential	1.50	1 unit per lot	21 du/ac	31	25	Moderate		Ν
051 463603500	1300 GRAND AVE	Residential - House Of Worship	А	Low Density Residential	0.40	1 unit per lot	21 du/ac	8	7	Moderate		Ν
051 481201110	4925 PARK BLVD	Residential - House Of Worship	А	Low Density Residential	1.49	1 unit per lot	21 du/ac	31	25	Moderate		N
Subtotal Moderate									67			
Total Inventory												484

Table B-11: Draft 6th Cycle Housing Element Site Inventory by Income Category

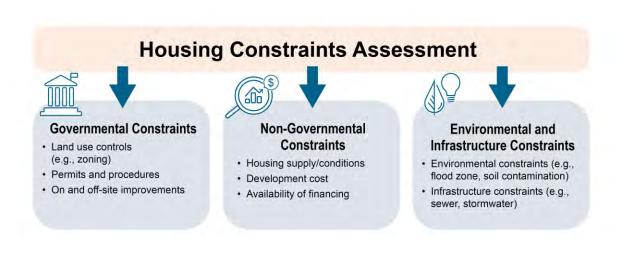
# **Appendix C: Housing Constraints**

Appendix (	C: Housing Constraints	1
Section C.1	Introduction	2
C.1.1	Introduction	2
C.1.2	Summary	2
Section C.2	Governmental Constraints	3
C.2.1	Introduction	3
C.2.2	Land Use Controls	4
C.2.3	Building and Housing Codes and Enforcement	20
C.2.4	Permits and Procedures	21
C.2.5	On and Off-site Improvements and Impact Fees	
C.2.6	Other Potential Regulatory Constraints	31
Section C.3	Non-Governmental Constraints	32
C.3.1	Housing Supply/Conditions	32
C.3.2	Development Costs	
C.3.3	Availability of Financing	34
C.3.4	Local Opposition to New Housing Construction	35
C.3.5	Summary	35
Environmenta	I and Infrastructure Constraints	
C.3.6	Environmental Constraints	
C.3.7	Infrastructure Constraints	40

### Section C.1 Introduction

#### C.1.1 Introduction

This Appendix covers local governmental, non-governmental, and environmental and infrastructure constraints to housing production in Piedmont.



#### C.1.2 Summary

City policies and regulations, such as the Zoning Ordinance, and market factors outside of the City's control affect the quantity and type of residential development that occurs in Piedmont. The following summarizes key governmental and nongovernmental constraints to housing development as detailed in this Appendix.

#### **Governmental Constraints**

- Piedmont is considerably built-out, with few vacant parcels available and suitable for higher density residential development. The City will conduct further study to understand viability of multi-family and/or affordable housing development on small lots or develop a program to help facilitate the consolidation of land to realize the potential in areas designated for multi-family.
- Subjective design guidelines and findings for approval, while not temporarily applicable to multi-family projects due to State law (SB 330), could result in uncertainty for developers and a longer permit review process in the future. The City is currently preparing objective design standards for multi-family and residential mixed-use projects to comply with SB330 as well as SB35.
- Certain zoning provisions will need to be updated to comply with State law, including allowing Low Barrier Navigation Centers by-right in residential zones (AB 101), allowing

qualifying transitional and supportive housing by-right in residential zones (AB 2162), allowing employee housing for six or fewer employees by-right in residential zones which allow single-family uses, allowing manufactured homes in residential zones as a primary structure, permitting residential care facilities for six or fewer persons by-right in residential zones, and including regulations for the provision of housing types designed for persons with disabilities.

 Piedmont's City Charter requires a majority of voters to approve the reduction, enlargement, or reclassification of zones in a general or special election. However, the City can update the zoning text, including residential density increases and development regulations, if consistent with the intent of the land use classification of the General Plan, through legislative action by the City Council.

#### **Nongovernmental Constraints**

- Economic conditions in Piedmont reflect a competitive housing market for both for-sale and rental housing.
- Piedmont has little undeveloped land available, so future housing development will be constrained by existing development or require demolishing existing structures, improvements, and uses. The shortage of available vacant land may constrain housing production due to the increased costs associated with redevelopment.
- Local opposition can sometimes be a barrier for growth and development.

### Section C.2 Governmental Constraints

#### C.2.1 Introduction

Local policies and regulations can affect the quantity and type of residential development. Since governmental actions can constrain the development and the affordability of housing, State law requires the housing element to "address and, where appropriate and legally possible, remove governmental constraints to the maintenance, improvement, and development of housing" (Government Code § 65583(c)(3)).

As with other cities, Piedmont's development standards and requirements are intended to protect the long-term health, safety, and welfare of the community. The City charges fees and has various procedures and regulations developers are required to follow. There are many locally imposed land use and building requirements that can affect the type, appearance, and cost of housing built in Piedmont. These local requirements include zoning standards, development processing procedures, development fees, and design guidelines and standards. Other building and design requirements imposed by Piedmont follow state laws, the California Building Code, Subdivision Map Act, energy conservation requirements, etc. In addition to a review of these policies and regulations, an analysis of the governmental constraints on housing production for persons with disabilities is included in this Section.

#### C.2.2 Land Use Controls

This section provides an overview of the City's existing land use controls and their relation to the City's housing supply. The 6<sup>th</sup> Cycle Housing Element includes new programs to modify development regulations and remove restrictions within each of the five zoning districts in Piedmont in compliance with State law.

#### C.2.2.1 General Plan Land Use Designations

The City adopted the 2025 General Plan in 2009. The Land Use Element of the General Plan directs the location and form of future development in the City.

The General Plan includes five land use designations that allow residential development at a variety of densities (see Table C-1). Density is used for residential land use designations and is described in terms of dwelling units per net acre of land (du/acre). For primarily non-residential designations, intensity is used, expressed as the floor area ratio (FAR) of total gross floor area of all buildings on a lot and the total land area of that lot (e.g., a single-story building that covers half of the lot would have an FAR of 0.50:1).

General Plan Designation	Allowable Density/Intensity	Description
Estate Residential	1-2 units/acre	The Estate Residential land use category designates areas suitable for large homes developed at densities of one to two units per gross acre.
Low-Density Residential	3-8 units/acre	Low-Density Residential is the predominant General Plan designation in Piedmont, applying to about 75 percent of the City. The designation denotes areas developed at densities ranging from three to eight units per gross acre.
Medium- Density Residential	9-20 units/acre	The Medium-Density Residential designation provides for the development of multi-family housing and accessory structures that are harmonious with the character of existing development.
Mixed-Use	Up to 20 units/acre, or Floor Area Ratio of 0.75	The Mixed-Use designation includes the City's commercial properties, as well as a handful of existing residences that are zoned for commercial use. Projects which are entirely commercial are permitted in these areas, subject to a maximum FAR of 0.75. Projects which include multi-family residential uses are encouraged but are only permitted when combined with ground floor commercial uses; densities in such projects may not exceed 20 units per acre.
Public Facilities	Floor Area Ratio of 0.75	The Public Facilities designation applies to public schools and municipal facilities, including City Hall, the Corporation Yard, and the Veterans Building. It has been applied only to land owned by the City of Piedmont and the Piedmont Unified School District. Although the maximum FAR is 0.75, the actual FAR on most parcels with this designation is considerably lower.

#### Table C-1: City General Plan Residential Land Use Designations

Source: City of Piedmont General Plan (2009)

The City is considerably built-out, with few vacant parcels available and suitable for residential development. While the City's General Plan identifies a range of land uses, including categories for multi-family and mixed-use, the limited amount of land area designated for the provision of multi-family housing or mixed-use is a constraint to housing development in the City. Though the Medium-Density Residential and Mixed-Use designations allow for a moderate amount of density, the number and size of parcels with this designation are limited to the commercial district along Grand Avenue between Linda and Wildwood Avenues, as well as the Piedmont Civic Center. As reported in the Land Use Element, single-family residential makes up just over 68 percent of the City's land uses, with only 3.7 percent designated for both multi-family residential and commercial.

The Grand Avenue and Oakland Avenue corridors in the City's western half are the area's most amenable to denser housing production. Lower elevations and proximity to neighboring Oakland present an opportunity for a transitional zone between the mixed-use commercial pattern of the Grand Lake and Piedmont Avenue neighborhoods and the larger lots of the City's "uphill" area. However, the majority of Piedmont's smallest lots (between 4,000-6,999 square feet) are concentrated in the City's western half. The City should conduct further study to understand viability of multi-family and/or affordable housing development on small lots, or develop a program to help facilitate the consolidation of land to realize the potential in this area, see Programs 4.J and 4.K.

#### C.2.2.2 Zoning Districts

The Zoning Ordinance is Chapter 17 of the Piedmont City Code (PCC), officially titled Planning and Land Use. The Zoning Ordinance and Zoning Map are available on the City's website consistent with Government Code §65940.1(a)(1)(B). This Section analyzes the Zoning Ordinance and the zones that allow residential development. The City has five zoning categories, all of which allow residential uses in some capacity. Table C-2 lists the zones that allow residential development with the existing description of each.

Zone	Description
Zone A: Single-family residential	<ul> <li>Zone A is established for single-family residential use. The intent is to:</li> <li>Preserve, protect, and enhance Piedmont's residential character, protecting the quiet, family atmosphere of neighborhoods.</li> <li>Protect residents from the harmful effects of excessive noise, light deprivation, intrusions on privacy, overcrowding, excessive traffic, insufficient parking, blockage of significant views, and other adverse environmental impacts.</li> <li>Maintain openness and areas of vegetation between residences to enhance a healthy environment.</li> <li>Achieve design compatibility between additions, remodeling, and other new construction by establishing development standards.</li> <li>Minimize the out-of-scale appearance of large homes, parking areas, and other development relative to the lot size and to other homes in a neighborhood.</li> </ul>
Zone B: Public facilities	Zone B is established to regulate and control development of public facilities that are compatible with the character of surrounding uses.
Zone C: Multi-family residential	Zone C is established to regulate and control residential development, including some multi-family dwellings, in harmony with the character of the neighborhood.
Zone D: Commercial and mixed-use commercial/residentialZone D is established to regulate and control commercial and mixed-use commercial/residential development, where pedestrian-oriented commercial will serve City residents, consistent and in harmony with the character of the and adjacent residential areas.	
Zone E: Single-family residential estate	Zone E is established for estate residential homes, which tend to be larger lots. The other purposes set forth for Zone A also apply to Zone E.

Table C-2: Zones that Allow Residential De	evelopment
--	------------

Source: City of Piedmont City Code, Chapter 17 (Planning & Land Use)

#### C.2.2.3 Development Standards

Development standards can constrain new residential development if the standards make it economically unfeasible or physically impractical to develop a particular lot, or when it is difficult to find suitable parcels to accommodate development meeting the criteria for building form, massing, height, and density in a particular zoning district.

Through its Zoning Ordinance, the City enforces minimum site development standards for new residential uses. Table C-3 summarizes the existing basic standards for the City's zoning districts that allow residential development.

Zoning District		Min. Lot	FAR (max)	Max. Lot	Max.	Min.	Min.	Setbacks (ft.)	
		Area (sq.ft.)	/Density	Coverage	Height (ft.)	(ft.)	Front	Side	Rear
Zone A: Single- family residential		8,000	<5,000 sq.ft 55% 5,001-10,000 sq.ft 50% >10,000 sq.ft 45%	40%	35	60	20	5	5
Zone B: Public facilities		All as set forth for Zone A. See section 17.20.04 0.							
Zone C: Multi-family residential		10,000	<5,000 sq.ft 55% 5,001-10,000 sq.ft. – 50% >10,000 sq.ft. – 45% Multi-family dwellings: min. 12 units/acre, max. 21 units/acre	50%	35	90	20	5	5
	Civic Center	_	Multi-family dwellings: max. 21 units/acre	_	40 (3 stories)		_	-	If abutting single- family residence: 5
Zone D: Commerci al and mixed-use	Grand Avenue				35 (3 stories) 25 ft. max. within 10 ft. from adjacent single- family		Along Wildwood/Sunn yside/Linda Ave.: 10 from lot line Along Grand Ave.: 15 from curb or 3 from lot line, whichever is greater		5
Zone E: Single- family residential estate >10		<5,000 sq.ft 55% 5,001-10,000 sq.ft 50% >10,000 sq.ft 45%	50%	35	120	20	20	20	

Table C-3: Development Standards in Zones that Allow Residential Development

#### Parking Requirements

Required parking spaces in residential zoning districts are shown in Table C-4. Currently, the City does not provide provisions for reducing parking rates. The City also prohibits the reduction of or elimination of existing parking unless the parking is associated with an Accessory Dwelling unit, unusable, replaced, or approved as part of an additional bedroom permit or a variance request.

Residential Use	Required Number of Spaces		
ingle family residential (all zones)			
Accessory dwelling unit	01		
Dwelling unit 700 sq.ft. or less	1		
Dwelling unit greater than 700 sq.ft.			
1-4 bedrooms	2		
5-6 bedrooms	3		
7+ bedrooms	4		
Multi-family residential (Zone C)			
Accessory dwelling unit	01		
Dwelling unit 700 sq.ft. or less	1		
Dwelling unit greater than 700 sq.ft.	1.5		
Nixed-use residential/commercial (Zone D)			
Accessory dwelling unit	01		
Studio or 1 bedroom	1		
2 bedrooms	1.5		
3+ bedrooms	2		

#### Table C-4: Residential Parking Rates

<sup>1</sup> Under Government Code section 65852.2, the City may not require parking for an accessory dwelling unit located within 1/2 mile of public transit. Piedmont's ordinance establishes no parking requirement for accessory dwelling units.

Source: City of Piedmont City Code, Division 17.30 (Parking)

#### **Development Standards Analysis**

Piedmont's basic development standards are generally not a constraint to housing development. Large-lot, single-family residential zoning districts (Zones A and E) cover the vast majority of residential land area in the City, with minimum lot sizes, setback minimums, etc. generally appropriate to single-family residential neighborhoods. Zone C (Multi-Family Residential) and Zone D (Commercial and Mixed-Use) allow for higher densities and reduced setbacks but cover only lots primarily along the Grand Avenue corridor and in the Civic Center. Both Zone C and Zone D have three-story maximum height limitations, which may affect project feasibility given the impact of other cumulative standards, such as maximum density, maximum lot coverage, and parking requirements. To help reduce constraints, the City proposes Programs 1.G (Facilitating

<u>Multi-Family in Zone C)</u> and 1.H (<u>Increase Allowances for Housing in Zone D</u>) to increase maximum density for multi-family and <u>to</u> modify standards, including height, to facilitate increased densities, and Program 4.L <u>1.D</u> (Religious Affiliated Housing), Program 4.L (Allow Parking Reductions for Multi-Family, Mixed-Use, and Affordable Projects), and Program 4.Q (Parking Reductions for Persons with Disabilities, Seniors, and Other Housing Types) to allow for parking reductions or parking waivers for certain special needs populations and multi-family, mixed-use, and affordable projects.

### C.2.2.4 Provisions for a Variety of Housing

The City has adopted provisions in the Zoning Ordinance that facilitate a range of residential product types. Table C-5 provides a list of housing types and the zoning districts in which they are allowed, require a conditional use permit, or are not allowed. Housing types not mentioned in the Zoning Ordinance but regulated by various State provisions are also included in the table below.

	Zoning Districts				
Residential Type	Zone A: Single- family residential	Zone B: Public facilities	Zone C: Multi- family residential	Zone D: Commercial and mixed-use	Zone E: Single- family residential estate
Single-family dwelling	Р	Р	Р	Р	Р
Accessory dwelling unit	Р	Р	Р	Р	Р
Multi-family dwelling	-	_	Р	_	-
Mixed-use commercial/residential	_	_	_	C <sup>1</sup>	-
Emergency shelter, supportive housing, or transitional housing	_	Р	_	_	_
Small and large family day care	Р	_	_	С	Р
Rented room/Short- Term Rental <sup>2</sup>	Р	_	_	-	Р
Residential care facility/group home (≤6)	-	_	-	_	_

#### Table C-5: House Types Permitted by Zoning District

P = Permitted

**c** = Conditionally Permitted

- = Not Permitted

<sup>1</sup> Mixed-use commercial and residential developments must have both: (1) ground floor retail, office, or service commercial uses to primarily serve City residents. Ground floor residential use is not permitted, except for an entry to the upper floor(s); and (2) multi-family residences above the ground floor of not more than 20 units per net acre. When affordable housing is provided, the Planning Commission will grant a density bonus in accordance with Government Code section 65915.

Rented room subject to section 17.40.020 and short-term rental subject to a short-term rental permit in Section 17.40.030.

#### Table C-5: House Types Permitted by Zoning District

	Zoning Districts				
Residential Type	Zone A: Single- family residential		Zone C: Multi- family residential	Zone D:	Zone E: Single- family residential estate

Source: City of Piedmont City Code, Chapter 17 (Planning & Land Use)

To bring the City of Piedmont into compliance with State law, the 6<sup>th</sup> Cycle Housing Element proposes Goal 4 (Elimination of Housing Constraints) and the following programs (further described in the subsections below):

- Program 1.M (Mobile and Manufactured Homes)
- Program 4.I (Health and Safety Code 17021.5 Compliance)
- Program 4.M (Facilitate Multi-Family and Residential Mixed-Use Projects by Right Subject to Objective Standards)
- Program 4.N (Allow Transitional and Supportive Housing by Right in Zones that Allow Residential Uses)
- Program 4.O (Allow Low Barrier Navigation Centers by Right in Zones that Allow Residential Uses)
- Program 4.P (Residential Care Facilities)
- Program 4.R (Permit Streamlining)
- Program 4.T (Establish Standards for Emergency Shelters)
- Program 5.H (Housing for Extremely Low-Income Individuals and Households)

### Accessory Dwelling Units (ADUs)

Zoning Ordinance Division 17.38 (Accessory Dwelling Units) provides supplemental standards for ADUs and Junior ADUs. These standards were adopted in February 2020 and December 2022 to reflect State law. The City is also working with HCD to review and revise the latest revisions to the ADU ordinance made to comply with the most recent State laws. HCD's review is underway and the City will expand Program 1.S (ADU Compliance) to ensure timely updates to the Zoning Code to align with State ADU law. The City allows ADUs to be rented to a tenant pursuant to State law, provided an annual business tax for rental property is paid and the unit is rented in accordance with any rent restrictions under the conditions of approval and recorded declaration(s). Short-term rentals of ADUs for less than 30 days isare prohibited. The City is currently in the process of analyzing any limitations of the legally compliant ADU Ordinance, developing incentives for construction of market—rate and deed-restricted affordable ADUs, and developing pre-approved prototype plans to help streamline and facilitate ADU production. (see Programs 1.B., 1.C., 1.E., 3.B., 3.C., 3.D., 3.E., 3.F., 3.H., 5.H., and 5.I)

Applicants may request an exception to unit size requirements, subject to the following requirements:

- For ADUs with one bedroom or less:
  - Expansion of up to 1,000 square feet requires the imposition of covenants which keep rent affordable to low-income households.
  - Expansion of up to 1,200 square feet requires the imposition of covenants which keep rent affordable to very low-income households.
- For ADUs with more than one bedroom:
  - Expansion of up to 1,200 square feet requires the imposition of covenants which keep rent affordable to very low-income households.

#### **Multi-Family**

Multi-family dwellings are permitted by-right in Zone C on properties that meet the site development standards described in Table C-3. Multi-family dwellings are permitted with a conditional use permit as part of mixed-use commercial/residential development in Zone D, but are limited to upper stories, with retail, office, or service commercial uses required on the ground floor.

The City is currently undergoing a study to develop recommendations for objective design standards for multi-family and residential mixed-use projects, with the intent of reducing level of review and allowing multi-family and residential mixed-use by-right, subject to the objective standards proposed in Program 4.M (Objective Design Standards).

#### **Emergency Shelters/Low Barrier Navigation Centers**

Health and Safety Code §50801(e) defines an emergency shelter as housing with minimal supportive services for homeless persons that is limited to occupancy of six months or less. Additionally, Government Code §65583(a)(4) requires cities to identify a zone or zones where emergency shelters are allowed as a permitted use without a conditional use or other discretionary permit. The identified zone or zones must also include sufficient capacity to accommodate the need for emergency shelters in the community.

The City allows emergency shelters as a by-right, permitted use in Zone B (Public Facilities) as part of a collective use designation that includes transitional housing and supportive housing (discussed separately below). As a permitted use, emergency shelters are not required to obtain any other discretionary permit required by the City (i.e., conditional use permit). Design review is required for any use, including single-family, that requires a building permit. So while an emergency shelter in existing structure would be permitted, new construction would require design review. Though the Zoning Ordinance does not provide its own definition of "emergency shelter," it cross-references to Health and Safety Code §50801(e) to verify its compliance with State law.

While the State law (Government Code §65583(a)(4)) allows cities to impose specific, objective standards on the operation of emergency shelters (e.g., maximum number of beds, parking requirements, etc.), the City has not adopted explicit standards addressing operational and design criteria for emergency shelters. The Housing Element includes Program 4.T (Establish Standards for Emergency Shelters) to establish objective standards for emergency shelters consistent with SB 2 and Government Code Section 65583(a)(4), and to eliminate the design review requirement for new construction consistent with objective standards.<sup>1</sup>As shown in Figure C-1, Zone B, which allows emergency shelters by-right, exists throughout the City.

All Zone B parcels are within one-half mile of services and amenities such as schools, bus stops, fire station, religious institutions, City Hall, and the Mulberry's Market grocery store in Piedmont. Zone B comprises 28 parcels that together total approximately 80 acres of land. The objective standards the City is adopting for emergency shelters as part of Program 4.T (Establish Standards for Emergency Shelters) will facilitate their development. In addition, the City includes Program 4.V, to amend Zone A to allow emergency shelters as an accessory use to religious facilities in Zone A.

According to the 2022 Alameda County Point-in-Time (PIT) Count, there were an estimated 42 unsheltered individuals experiencing homelessness in Piedmont (see Appendix A). The 2022 PIT Count relied on a variety of methodologies to estimate the homeless population in small jurisdictions, such as Piedmont. Homelessness is often an invisible crisis in affluent communities. The estimation of 42 individuals in Piedmont is less than 1% of Piedmont's population and less than 1% of the estimate of the entire homeless population in Alameda County. This estimation represents a reasonable target for Piedmont's programs to address the homelessness crisis. Conservatively assuming 250 gross square feet per bed (including space for offices, infrastructure, etc.), approximately 10,500 square feet of emergency shelter floor area would be necessary to accommodate the City's unmet shelter need. Whether through a single larger shelter or several smaller ones, the 80 acres of land in Zone B will adequately accommodate this need.

<sup>&</sup>lt;sup>1</sup> The City's first draft 6<sup>th</sup> Cycle Housing Element Update was submitted to HCD on November 16, 2022. The provisions are AB 2339 are not applicable.

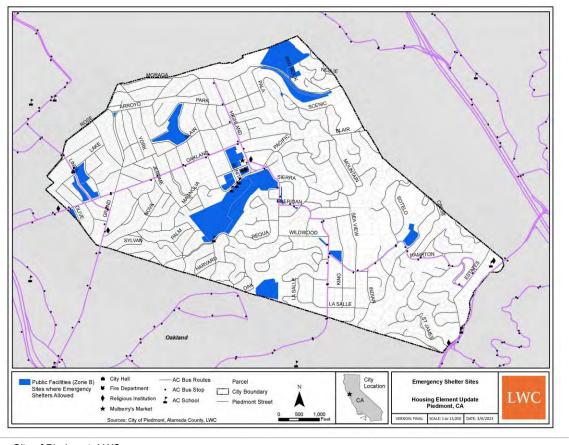


Figure C-1: Parcels Allowing Emergency Shelters By-Right (Zone B)

Additionally, the City's Zoning Code does not specifically address Low Barrier Navigation Centers pursuant to AB 101 (Government Code §65660 et seq.). Low Barrier Navigation Centers are Housing First, low-barrier, service-enriched shelters focused on moving people into permanent housing that provides temporary living facilities while case managers connect individuals experiencing homelessness to income, public benefits, health services, shelter, and housing. Low Barrier Navigation Centers must be allowed by-right in all residential zones, areas zoned for mixed-uses, and nonresidential zones permitting multi-family uses. The City includes Program 4.0 (Allow Low Barrier Navigation Centers by Right in Zones that Allow Residential Uses) to amend the Zoning Ordinance to allow Low Barrier Navigation Centers in all zones that allow residential and mixed-use.

### **Transitional Housing and Supportive Housing**

In addition to emergency shelters, transitional housing is a type of housing used to further facilitate the movement of homeless individuals and families to permanent housing. It can serve those who are transitioning from rehabilitation or other types of temporary living situations (e.g., domestic violence shelters, group homes, etc.). Transitional housing can take several forms, including

Source: City of Piedmont, LWC

group quarters with beds, single-family homes, and multi-family apartments, and typically offers case management and support services to return people to independent living (usually between six and 24 months). Transitional housing is defined in Government Code §65582(j) as buildings configured as rental housing development but operated under program requirements that call for the termination of assistance and recirculation of the assisted unit to another eligible program recipient at some predetermined future point in time, which shall be no less than six months.

Supportive housing is defined in Government Code §65582(g) as housing with no limit on length of stay, that is occupied by the target population, and that is linked to an on-site or off-site service that assists the supportive housing resident in retaining the housing, improving his or her health status, and maximizing his or her ability to live and, when possible, work in the community.

Transitional and supportive housing must be allowed in all zones that allow residential uses and subject to the same development standards that apply to other residential uses of a similar type within these zones. Furthermore, AB 2162 (Government Code §65650-65656) requires supportive housing to be allowed by-right in zones where multi-family and mixed-uses are permitted, including nonresidential zones that allow multi-family uses, if the proposed development meets certain criteria (e.g., deed restricted for 55 years to lower income households, serving "target population" of homeless individuals, minimum area dedicated for supportive services, etc.).

The City currently allows transitional and supportive housing only in Zone B as part of a collective use designation that includes emergency shelters. The Housing Element includes Program 4.N (Allow Transitional and Supportive Housing by Right in Zones that Allow Residential Uses) to amend the Zoning Ordinance to permit transitional and supportive housing uses by-right in all zones which allow residential uses, subject to the same standards of similar dwellings.

### Employee Housing

The City does not currently allow employee housing (also called farmworker housing) in any zoning districts. Health and Safety Code §17021.5 requires that employee housing providing accommodations for six or fewer employees shall be deemed a single-family structure and allowed by-right in residential zones which allow single-family uses.

The 5<sup>th</sup> Cycle Housing Element Update included Program 4H (Health and Safety Code §17021.5 Compliance) to amend the Municipal Code to ensure compliance with the employee housing provisions of California Health and Safety Code §17021.5. This program was not completed and will be carried forward as Program 4.I (Employee Housing).

### Single-Room Occupancy (SRO)

Single-Room Occupancy (SRO) units are one of the most traditional forms of affordable private housing for lower income individuals, including seniors, and persons with disabilities. An SRO unit is usually small, between 80 and 250 square feet. These units provide a valuable source of affordable housing and can serve as an entry point into the housing market for formerly homeless people.

The 5<sup>th</sup> Cycle Housing Element Update included Program 5.I (Second Units for Extremely Low-Income Households) to explore ways to expand the City's inventory of housing affordable to extremely low-income households, including SRO hotels. This program did not result in the addition of standards related to SROs in the Zoning Ordinance and will be carried forward and expanded to include analysis of micro-unit projects which may function similar to SROs. See Program 5.H (Housing for Extremely Low-Income Individuals and Households).

#### Manufactured and Mobile Homes

Though the City does not contain existing mobile home parks, mobile and manufactured homes can be an important source of housing choice and affordability. As manufactured homes that meet certain requirements must be permitted in mobile home parks and are frequently regulated by jurisdictions together, they are discussed here jointly.

Government Code §65852.3 requires cities to allow and permit manufactured and mobile homes on a permanent foundation in the same manner and in the same zone as a conventional stickbuilt structure, subject to the same development standards that a conventional single-family home on the same lot would be subject to. The sole reference to manufactured homes in the Zoning Ordinance is located in Chapter 17.38 (Accessory Dwelling Units), where manufactured homes are identified as being included in the definition of an ADU. Two manufactured housing units (Abodu ADUs) on permanent foundations were permitted and built in Piedmont during the 5<sup>th</sup> Cycle.

The 5<sup>th</sup> Cycle Housing Element Update carried forward a 4<sup>th</sup> Cycle recommendation, Policy 1.8 (Mobile and Manufactured Housing), to allow mobile and manufactured housing on all lots in the City subject to design standards which ensure that such housing is compatible in character with the community. To ensure compliance with State law and allowance of manufactured homes in single-family zones as a primary structure, the Housing Element includes Program 1.M (Manufactured and Mobile Homes).

### **Residential Care Facilities**

State law requires local governments to treat licensed residential care facilities (sometimes called group homes) with six or fewer residents as a residential use and subject to the same development standards as a single-family dwelling. Furthermore, no conditional use permit, zoning variance, or other zoning clearance shall be required of a residential facility that serves six or fewer persons that is not required of a family dwelling of the same type in the same zone. The residents and operators of a residential care facility shall be considered a family for the purposes of any law or zoning ordinance that relates to the residential use of property. However, "six or fewer persons" does not include the operator, operator's family, or persons employed as staff.

The City does not define or allow residential care facilities in the Zoning Ordinance. To comply with State law, the City adds Program 4.P (Residential Care Facilities), to amend the Zoning Ordinance to permit residential care facilities for six or fewer persons by-right in all zones which allow residential uses and develop provisions to allow care facilities for seven or more persons in

Zone B and Zone D. licensed care facilities for seven or more persons in Zone B and Zone D. The City will amend the Zoning Ordinance to establish conditional use permit findings for licensed residential care facilities for seven or more persons, and allow subject to a conditional use permit in Zone B and Zone D. Additionally, recognizing that larger facilities provide necessary supportive environments for a variety of households, the City will amend the Zoning ordinance to allow unlicensed facilities of seven or more persons in all zones which allow residential uses similar to other residential uses in the zone, subject to specific objective design standards and appropriate findings.

# C.2.2.5 Housing for Persons with Disabilities

Persons with disabilities normally have certain housing needs that include accessibility of dwelling units; access to transportation, employment, and commercial services; and alternative living arrangements that include on-site or nearby supportive services. The Lanterman Developmental Disabilities Services Act of the California Welfare and Institutions Code (§5115 and §5116) declares that persons with mental and/or physical disabilities are entitled to live in conventional residential surroundings. This classification includes facilities that are licensed by the State of California to provide permanent living accommodations and 24-hour primarily non-medical care and supervision for persons in need of personal services, supervision, protection, or assistance for sustaining the activities of daily living. It also includes hospices, nursing homes, convalescent facilities, and group homes for minors, persons with disabilities, and people in recovery from alcohol or drug addictions.

State law requires local governments to consider the residents and operators of housing for persons with disabilities as a "family" for the purposes of any law or zoning ordinance that relates to the residential use of property. The City defines a "family" in Section 17.90.010 (Definitions) as follows:

*"Family* means the functional equivalent of a traditional family, whose members are an interactive group of persons jointly occupying a single dwelling unit including the joint use of and responsibility for common areas, sharing household activities and responsibilities such as meals, chores, household maintenance, and expenses. If the dwelling unit is rented, this means that all adult residents have chosen to jointly occupy the entire premises of the dwelling unit, under a single written lease for the entire dwelling, with joint use and responsibility of the premises, and the makeup of the household occupying the unit is determined by the residents of the unit rather than by the landlord or property manager."

Though this definition does not, on its face, unnecessarily constrain living configurations conducive to persons with disabilities, the use of certain terms could be interpreted as such (e.g., "traditional family," "sharing household activities," "under a single written lease"). To ensure no potential constraints to housing for persons with disabilities persist in the Zoning Ordinance,

Program 5.L (Definition of Family) is proposed to revise the definition of "family" and remove any implicit requirements that members of a household be related by blood, marriage, or shared financial responsibility.

The City ensures that new housing developments comply with California building standards (Title 24 of the California Code of Regulations and the Americans with Disabilities Act (ADA)) and federal requirements for accessibility. However, the Zoning Ordinance does not define or contain regulations for the provision of housing types designed for persons with disabilities (see Residential Care Facilities, above). Also, as noted above, there are no parking reductions for housing types for persons with disabilities. See Program 4.Q (Parking Reductions for Persons with Disabilities, Seniors, and Other Housing Types), which recommends amending the Zoning Ordinance to include parking reductions for housing for persons with disabilities, seniors, and other housing types which may not require the standard number of spaces.

#### **Reasonable Accommodation**

Both the federal Fair Housing Act and the California Fair Employment and Housing Act direct local governments to make reasonable accommodations (i.e., modifications or exceptions) in their zoning laws and other land use regulations when such accommodations may be necessary to afford persons with disabilities an equal opportunity to use and enjoy a dwelling. For example, it may be reasonable to accommodate requests from persons with disabilities to waive a setback requirement or other standard of the Zoning Ordinance to ensure that homes are accessible for the mobility impaired. Whether a particular modification is reasonable depends on the circumstances.

City Code Division 17.76 (Reasonable Accommodation) establishes a formal procedure for individuals with disabilities seeking equal access to housing to request a reasonable accommodation and criteria to be used when considering such requests. The Code allows a reasonable accommodation request to be made by any person with a disability (or their authorized representative) when the application of a zoning law or other land use regulation, policy, or practice acts as a barrier to fair housing opportunities. Information regarding reasonable accommodation procedures is required to be available at public information counters in the Department of Public Works and is also available on the City's website.<sup>1</sup>

Required findings for a reasonable accommodation, described in Code Section 17.76.050 (Findings; Other Requirements), include confirmation that the housing will be used by an individual with a disability, that the accommodation is necessary, that the accommodation would not impose an undue burden on the City, and that the accommodation would not fundamentally alter the nature of a City program or law.

<sup>&</sup>lt;sup>1</sup> City of Piedmont, <u>Reasonable Accommodation webpage</u> and <u>Request for Reasonable Accommodation form</u>.

The Planning Director has the authority to review and decide upon requests for reasonable accommodation, with review from the Planning Commission when an application involves a variance or other land use entitlement (or when referred by the Director). Appeals are made to the Planning Commission or City Council.

The application processing and Director review and approval criteria are standard and limited to ensuring the request is appropriate to accommodate the needs of the applicant. While the Director is allowed to impose conditions on the approval of the Reasonable Accommodation request, the conditions do not alter the nature of the request. The required findings which would allow the Director to deny of the request are not based on impacts to surrounding uses.

Overall, though the City's reasonable accommodation procedures are adequate for addressing the needs of persons with disabilities, certain provisions may act as a constraint if certain Housing Element programs are not implemented in a timely manner. Specifically, Section 17.76.020 (Requesting Reasonable Accommodation), Subsection A includes the provisions that:

"A reasonable accommodation cannot waive a requirement for a conditional use permit when otherwise required or result in approval of uses otherwise prohibited by the city's land use and zoning regulations."

In order to ensure that the provision disallowing the waiving of conditional use permit requirements could not result in constraining the operation of residential care facilities which benefit persons with disabilities, the City will implement Program 4.P (Residential Care Facilities) to amend the Zoning Ordinance to permit these uses by-right in the appropriate zones. The provision disallowing the waiving of conditional use permit requirements could result in constraining the operation of residential care facilities which benefit persons with disabilities.

# C.2.2.6 Incentives for Affordable Housing

The City provides for incentives for the development of affordable housing for lower-income households by cross-referencing to the State's density bonus law (Government Code §65915 et seq.) in Division 17.24 (Zone C: Multi-Family Residential). It is the responsibility of the Planning Commission to grant density bonuses to projects that meet State requirements. With the passage of AB 2345 in 2020, the allowed density bonus for qualifying projects ranges from five to 50 percent. Other incentives include:

- A multi-family residential project that incorporates affordable units is eligible for a 20 percent reduction in planning application fees; and
- A multi-family residential project in which at least 20 percent of the units are affordable will have its minimum landscaping requirement reduced to 20 percent (from the usual 30 percent).

Division 17.26 (Zone D: Commercial and Mixed-Use) also mentions affordable housing, providing a density bonus for mixed-use commercial/residential development when affordable housing is

provided in required above-ground floor multi-family residences, once more cross-referencing the State's density bonus provisions. To further facilitate affordable housing, the Housing Element includes Program 1.Q, to study changes to the City's Density Bonus Ordinance that exceed State minimum requirements.

### C.2.2.7 Other Local Ordinances

### **Replacement Policies**

To prevent displacement and preserve the City's limited supply of affordable rental housing, Chapter 19 (Subdivisions) Article VIII (Residential Condominiums) provides criteria for the conversion of existing multi-family rental housing to a condominium. These include procedures for notification of existing tenants and adequate time and assistance for relocation.

Specifically, the City requires in Section 19.63 (Condominium Conversions – Findings) that an equivalent number of very low-, low-, and moderate-income rental units are provided elsewhere in the City and that those units remain affordable for at least 55 years. This section also provides requirements for notifying tenants and offering them right of first refusal to purchase by cross-referencing to Government Code §66427.1.

### **Rezoning of Property**

Piedmont's City Charter is unique in requiring a majority of voters to approve the reduction, enlargement, or reclassification of zones in a general or special election as specified in Section 9.02 (Zoning System) of the Charter.

It is important to note that neither the City Charter, nor the City Code contains any restrictions on the authority of the Council to modify permitted and conditional uses within a zone. Additionally, the language in the Charter and the City Code do not preclude the Council from changing the densities allowed within each zone. In about 1961, the City of Piedmont Charter was amended to require a vote of the electorate to change the zoning boundaries, including changing of land, from one zone to another. Section 9.02 of the City's Charter provides that "[t]he Council may classify and reclassify the zones established, but no existing zones shall be reduced or enlarged with respect to size or area, and no zones shall be reclassified without submitting the question to a vote at a general or special election."

Section 9.02 does not apply to changes within existing zoning districts like those called for in Zone A, Zone B, Zone C, and Zone D in the 6th Cycle Housing Element. In fact, Section 17.02.010.C of the City Code make clear that "reclassify" as used in the City Charter means changing a property from one zone to another. The Code provides: "the prohibition not to reduce, enlarge, or reclassify a zone without a vote is understood to mean the city may not change the zone boundaries, or change (reclassify) a property from one zone to another." Moreover, the legislative history demonstrates that "reclassification" or "reclassify" has always referred to changing property from one zone to another.

The City Council may modify the permitted or conditional uses or densities<u>and development</u> regulations within an established zone without submitting the question to a vote at a general or special election or amending the City Charter. In the 6th Cycle Housing Element, the City of Piedmont commits to programs to change zoning regulations to increase residential densities and modify land uses across and within existing zoning districts by more than 400 percent increased development potential.

Although the City can modify uses and densities within a zone, the possible cost, timing, and logistical constraints presented by an election could make anya zoning reclassification changes, any future General Plan amendments, change challenging, the City can modify uses and development standards within any Zone and City fair housing goals, including affirmatively furthering fair housing, difficult, and a possible constraint to housing production. This process could also influence the supply, cost, and timing of housing production in the future. (see Appendix F, Section F.2.7 Summary of Fair Housing Issues). Element includes several programs to increase density and allowed uses in all zones. Misconceptions regarding the City's legal authority to update the zoning code may be a constraint. To address these this potential constraints constraint, the City proposes ProgramPrograms 4.H. Modifying G (Clarify the City Charter Regarding Zoning Amendments.through Outreach to Residents) and 4.H. (Reform the Municipal Code to Clarify the Charter).

#### **Growth Control**

Piedmont does not have City Code regulations which limit or control the growth of the City.

### C.2.3 Building and Housing Codes and Enforcement

Piedmont has adopted the 2019 California Building Standards Code (Code of Regulations, Title 24), which sets minimum standards for residential development and all other structures. The standards may add material and labor costs but are necessary minimums for the safety of those occupying the structures. The City has also adopted the 2019 California Residential Code, Mechanical Code, Plumbing Code, Electrical Code, Energy Code, Green Building Standards Code, Historical Building Code, Existing Building Code, and Fire Code.

In many cases, a number of amendments to the State code have been incorporated to reflect issues of local concern. For example, the City has amended Section 105.1 of the 2019 California Building Code to require a building permit for building alterations and property improvements which have received or require design review approval from the City. A complete list of adopted codes and amendments to them can be found in Division 8.02 (Adoption of California Buildings Standards Code and Amendments). These standards may increase initial construction costs, but over time will improve the safety of residents.

The City enforces the Piedmont City Code via various City Compliance Officers designated by the City Administrator. The City Council has also established the Bureau of Fire Prevention within the City's Fire Department, empowering the Fire Marshall to oversee this Bureau and enforce the

California Fire Code. The Chief Building Official is responsible for enforcing the City Code regarding the erection, construction, reconstruction, moving, conversion, alteration, or addition to a building or structure. The Director of Planning & Building enforces the terms of discretionary permits and their conditions.

Enforcement of the building code does not pose a constraint to the production or maintenance of housing in Piedmont. Buildings are typically inspected only when permits are obtained, or when complaints or suspected violations are reported. Given the residential character of the City and its small size, the complaint-based system of code enforcement has been very effective in addressing violations. As noted in Appendix A, there are very few code enforcement complaints regarding housing violations. The City estimates one complaint per year, and complaints are not localized in any one part of the City.

### C.2.4 Permits and Procedures

The time required to process a project varies greatly from one entitlement to another and is directly related to the size and complexity of the proposal, as well as the number of actions or approvals needed to complete the process. Table C-6 identifies approvals and/or permits that could be required for planning entitlements along with their corresponding approval body. It should be noted that each project would not have to obtain each permit/approval (e.g., small scale projects consistent with General Plan and zoning standards do not require General Plan Amendments, Zone Changes, or Variances).

-		
Permit/Approval Type	Review Authority	
Conditional Use Permit	City Council	
Design Review Permit		
Admin/Expedited Review	Planning Director	
Staff Review	Planning Director	
Planning Commission Review	Planning Commission	
Development Agreement City Council		
Reasonable Accommodation Planning Direct		
Variance	Planning Commission	
Zoning Amendment City Council		
Source: City of Piedmont City Code, Chapter 17 (Planning & Land Use)		

Table C-6: T Review Authority

All planning applications are processed in accordance with the Permit Streamlining Act (PSA), which allows 60 days between the submittal of a complete application and a formal action on that application. Most planning applications are processed in less than 40 days. Planning Commission applications require a 30-day lead time before the hearing, during which time a determination is made that the application is complete. Decisions made on discretionary permit applications can

be appealed for up to 10 days after the decision date. Lengthy processing times are most likely to be associated with incomplete submittals.

However, lengthy approval times are likely due to the high level of citizen participation in the City. The City notes that new construction sometimes requires multiple Planning Commission hearings before receiving approval. As described below, it is not uncommon for single-family projects to take a year or more from pre-application planning conferences to issuance of a building permit. Lengthy review periods pose a constraint to development, particularly multi-family and/or affordable development, as the uncertainty and time increase the cost to the developer which is often passed down to the renter or owner. As noted elsewhere, the City is developing recommendations for objective design standards for multi-family and mixed-use projects which can help streamline the Design Review process (see below). Additionally, SB 330 (Housing Accountability Act), sets a maximum number of five hearings for projects with complete applications which comply with the requirements and objective standards of a City's General Plan and Zoning Ordinance.

The time lapse between project approval and building permit issuance varies and depends on both staff review times as well as when the applicant submits the permit application following entitlement. Staff notes that simple applications are typically reviewed within one to five days, and more complex applications may take several weeks. Staff does not control the timing of application submittal relative to project entitlement. The City issued building permits for 24 new housing units in 2020, including 21 for ADUs and JADUs of varying size and affordability level and three for single-family residences. In that time, the City has been observing a lapse of approximately nine months between project entitlement approval and building permit issuance. For example, an ADU project on Oakland Avenue was approved on February 2, 2020, and received a building permit on November 10, 2020. However, a JADU project on Sandringham Road was approved in July 2020 and issued a building permit two weeks later in August 2020. Building permits issued in 2020 for single-family residences show a longer gap between entitlement and permit issuance. For example, a single-family residence on Grand Avenue was approved on May 13, 2019, and received a building permit on July 29, 2020. There have been no multi-family, mixed-use, or apartment projects submitted in recent years. At 408 Linda Avenue, the City approved seven attached townhome condominiums which received final inspection approval in 2018.

#### **Design Review**

For new homes and major alterations, the City does not require any special permits above and beyond Design Review. However, the scope of Design Review in Piedmont is very broad, and most projects that affect the exterior of a structure (or that involve a new structure) other than repair, maintenance, or replacement-in-kind are included. The City's design review process is outlined in Division 17.66 (Design Review Permit). The purpose of design review is to promote orderly development, uphold the aesthetic values of the community, and ensure excellence in architectural design.

The Director is responsible for preparing public lists for guidance to applicants, including direction as to what constitutes a *small improvement* (which does not require design review) and a *minor modification* (which qualify for expedited review). Otherwise, a design review permit is required for all improvements requiring a variance, conditional use permit, or building permit or involving built features located within a street yard setback, such as a fence, wall, retaining wall, or trash enclosure.

- <u>Expedited Design Review</u> is an expedited process for minor projects that replace an existing feature with a new feature that is different in some way, including changes in materials, function, or design. Examples are window replacements (not involving a change in size or location) and new deck handrails. Expedited Design Review also covers new features that have no impact on neighbors or the public.
- <u>Design Review (Reviewed by Director)</u> is a process for projects with exterior improvements valued at under \$161,000<sup>1</sup> that do not require a variance or involve construction of a front-yard fence. Examples are new decks, new porches, dormers, and small additions. Adjacent neighbors are notified of the application and are given a chance to comment on the plans.
- Design Review (Reviewed by Planning Commission) is a process for projects valued with exterior improvements valued at over \$161,000 (adjusted for inflation), and projects which also require a variance, conditional use permit, or involve construction of features within side, rear, or street setbacks. Design Review applications eligible for Director review may also be referred to the Planning Commission in the event there are issues that cannot be easily resolved. If the project requires ultimate City Council approval, the Planning Commission makes a recommendation to the City Council for final design review. Examples of projects requiring review by the Planning Commission include new homes and large additions such as upper-level stories. A 100 to 300-foot notification radius applies to application. The Planning Commission must make specific findings before approving an application and may establish conditions of approval to protect the aesthetic quality of the neighborhood and mitigate adverse impacts on neighboring properties.

Approval of Design Review is subject to three required findings:

A. The proposed design is consistent with the City's General Plan and Piedmont Design Guidelines.

B. The design has little or no effect on neighboring properties' existing views, privacy, and access to direct and indirect light.

<sup>&</sup>lt;sup>1</sup> Thresholds are updated annually.

C. The proposed design does not adversely affect pedestrian or vehicular safety.

As recommended in the 5<sup>th</sup> Cycle Housing Element, the City adopted updated Design Guidelines in 2019 which address design of single-family, multi-family, and commercial and mixed-use projects. The guidelines provide guidance to the Director and Planning Commission when performing Design Review, and the review body will need to find that the project is consistent with the City of Piedmont Design Guidelines and cite specific guidelines to which the project conforms (or does not conform). The subjectivity of design review criteria could lead to a protracted approval process and potentially a denial based on interpretation. Currently, Senate Bill 330 (Housing Accountability Act) precludes jurisdictions from applying subjective design standards to certain housing development projects. In order to facilitate housing approvals and maintain high quality projects consistent with the City's character, the City is in the process of developing recommendations for objective design standards for multi-family and residential mixed-use projects (Program 4.M, Facilitate Multi-family and Residential Mixed-use Projects by Right Subject to Objective Standards). However, recent housing bills also point to the need to develop objective standards for single-family projects to help facilitate development without unnecessarily constraining development. The Housing Element includes Program 1.J to develop objective design standards to facilitate development of new residential units in single-family zones, pursuant to SB9.

#### **Conditional Use Permit**

The City's conditional use permit process is described in Division 17.68 (Conditional Use Permit). The Planning Commission is required to hold a hearing on applications for Conditional Use Permits (CUPs) and make a recommendation to the City Council, whose decision on approval is final. Both bodies must make the following findings before recommendation or approval:

- The proposed use is compatible with the general plan and conforms to the zoning code;
- The use is primarily intended to serve Piedmont residents (rather than the larger region); and
- The use will not have a material adverse effect on the health, safety, or welfare of persons residing or working in the vicinity. Considerations for this finding include: no substantial increase in traffic, parking, or noise; no adverse effect on the character of the neighborhood; and no tendency to adversely affect surrounding property values.

City Council approval of CUPs is atypical compared to other cities in the region, and a potential constraint. While few residential uses require a CUP, mixed-use projects in Zone D (Commercial and Mixed-Use) require a CUP (see Table C-5). Additionally, though some transitional and supportive housing, SROs, co-housing, and micro-unit housing types can require CUPs under State law, these may still present a constraint to housing production. To eliminate this potential governmental constraint, the City of Piedmont proposes Program 4.U (Amend Conditional Use Permit Findings). In implementing this program, the City will issue develop a conditional use permit process that complies with State law and distinguishes between required findings for

commercial uses and required findings for residential uses in a way that ensures the use is not unnecessarily constrained by the required findings while still maintaining the ability of the City to control for public health, safety, and welfare.

#### Permit Streamlining

California Senate Bill 35 ("SB 35"), codified at Government Code Section 65913.41, became effective January 1, 2018. The intent of SB 35 is to expedite and facilitate construction of affordable housing. SB 35 requires cities and counties that have not made sufficient progress toward meeting their affordable housing goals for above-moderate and lower income levels to streamline the review and approval of certain qualifying affordable housing projects through a ministerial process. The City complies with state requirements of SB35 as part of project review as projects are proposed. The City will adopt local procedures consistent with SB35 (see Program 4.R) to ensure continued compliance and to facilitate the review process.

#### Permit and Development Fees

The City's permit and development fees are available on the City's website consistent with Government Code §65940.1(a)(1)(A). The City's fees are designed to recover the cost of processing permit applications only and are not a source of City revenue. The City's fees are updated annually effective July 1, see Table C-7.

The same fees apply regardless of the number of units. So, on a per unit basis, the cost is lower. Building permit fees represent a larger share of application costs than planning fees. These fees are calculated on a sliding scale depending on the value of the project (value includes labor and overhead costs as well as material costs). The fees include Permit and Inspection fees, a Plan Check fee, a SMIP (Strong Motion Instrumentation Program) fee, and a Title 24 energy compliance fee, among others (not all are listed below). Piedmont's planning and permit fees are in the middle when compared to those in other cities. Neighboring jurisdictions have both higher and lower fees than Piedmont across all categories.

Building Division Fees		
<b>Building Permit &amp; Inspection Fees</b>		
Job value of work being done:	Fee based on value of work	
\$1 to \$500	Base Fee of \$68	
\$501 to \$2,000	Base Fee of \$73 + (\$3.88 for every \$100)	
\$2,001 to \$25,000	Base Fee of \$131 + (\$18.72 for every \$1,000)	
\$25,001 to \$50,000	Base Fee of \$591 + (\$13.48 for every \$1,000)	
\$50,001 to \$100,000	Base Fee of \$947 + (\$9.30 for every \$1,000)	
\$100,001 to \$500,000	Base Fee of \$1,443 + (\$7.48 for every \$1,000)	
\$500,001 to \$1,000,000	Base Fee of \$4,344 + (\$6.32 for every \$1,000)	
Over \$1,000,000	Base Fee of \$7,993 + (\$4.03 for every \$1,000)	
Plan Check Fee		
Job value of work being done:	Fee based on value of work	

#### Table C-7: Planning Fees Effective July 1, 2021

\$1 to \$500	Base Fee of \$22	
\$501 to \$2,000	Base Fee of \$27 + (\$2.83 for every \$100)	
\$2,001 to \$25,000	Base Fee of \$63 + (\$12.18 for every \$1,000)	
\$25,001 to \$50,000	Base Fee of \$361 + (\$9.41 for every \$1,000)	
\$50,001 to \$100,000	Base Fee of \$596 + (\$6.07 for every \$1,000)	
\$100,001 to \$500,000	Base Fee of \$915 + (\$4.87 for every \$1,000)	
\$500,001 to \$1,000,000	Base Fee of \$2,807 + (\$4.08 for every \$1,000)	
Over \$1,000,000	Base Fee of \$5,175 + (\$2.72 for every \$1,000)	
General Plan Maintenance Fee	Job value x \$0.012	
Records Management Fee	5% of Permit & Inspection Fee	
Other Fees & Permits		
Change in Approved Building Permit (CAP)	\$55	
Solar Energy Related Permits	\$327	
Encroachment Permit	\$806	
New Sewer Connection	\$1,252	
Penalty Fee – Starting Construction without Permit	50%	
Residential Rental Safety Inspection	\$218	
Sidewalk Inspection	\$38	
Title 24 Plan Check		
Perspective Compliance	\$63	
No increase in conditioned floor area	\$124	
Addition area only	\$156	
Addition plus existing area combined	\$218	
New home or structure	\$250	
Planning Divi	sion Fees	
Design Review Permit – Expedited Review		
General Applications	\$224	
Windows & Doors	\$256	
Changes to Previously Approved Permits	\$350	
Design Review Permit – Director Review		
Construction <\$5,696	\$460	
Construction is \$5,697 - \$51,281	\$684	
Construction is \$51,282 - \$96,865	\$836	
Construction is \$96,866 - \$142,445	\$1,234	
Sequential DRP-DRs referred to PC	\$136 surcharge	
Design Review Permit – Planning Commission Review		
Construction is \$142,446 - \$199,422	\$1,636	
Construct cost is \$199,423 or more	\$1,955	
New House	\$4,804	
Variance		
One Variance with Design Review	\$952	

#### Table C-7: Planning Fees Effective July 1, 2021

One Variance without Design Review	\$1,296
Each Additional Variance	\$470
Conditional Use Permit	
Conditional Use Permit	\$2,426
Conditional Use Permit (Minor Modification)	\$763
Other Review	
Administrative Extension	\$366
Appeal	\$763
Encroachment Permit	\$977
ADU Permit (with or without Exception)	\$905
Modification to Approved ADU Permit	\$350
Fence, Retaining Wall, or Site Feature Design Review Permit	\$588
Sign Design Review Permit	\$977
Short-Term Rental Permit	\$356
AB 939 Information Report	\$136
Zoning Amendment	\$2,866
Subdivision/Map Act	
Parcel Merger deposit/cost to process	\$1,665
Lot Line Adjustment	\$1,980
Parcel Map	\$4,170
Tentative Map	\$7,185
California Environmental Quality Act (CEQA)	
Initial Study/Negative Declaration	\$50,000
Environmental Impact Report (EIR)	\$100,000
CA Dept. of Fish & Game Fee	Fee per CA DFG + \$450 City processing fee
Other Fees	
Reasonable Accommodation	No fee
Exemption from Curbside Placement of Solid Waste Carts	No fee
Zoning compliance Letter	\$84
Development Agreement	\$6,000 + 30% Admin. Fee
Applications and Review not listed above	\$3,265
Source: City of Piedmont City Code, 2021-22 Fee Schedule	

#### Table C-7: Planning Fees Effective July 1, 2021

#### Fee Analysis

Table C-8 shows total estimated planning and development fees for single-family and multi-family units. The estimate for a single-family home assumes a project value of \$2,369,680, the typical home value in Piedmont in December 2020 as shown in the Needs Assessment (Appendix A, Figure A-39). The estimate for a multi-family development assumes a project value of approximately \$18,000,000 (not including developer profit) based off market trends for a 100%

market rate two-story mixed-use development of 24 two-bedroom units. Both project types would require Planning Commission Design Review due to their high value.

	Single-Family	Multi-Family (24 units, market rate)
Project value	\$2,369,680	\$17,844,259
Building permit and inspection	\$7,993.00	\$78,677
Plan check fee	\$5,175.00	\$52,959
New sewer connection	\$1,252.00	\$1,252
Design Review (Planning Commission)	\$4,804.00	\$4,804
CEQA		
Initial Study/Negative Declaration	n/a	\$50,000
EIR	n/a	\$100,000
Total Fees	\$19,224.00	\$181,636.26 - \$231,636.26
Per Unit Fees	\$19,224.00	\$7,568.18 - \$9,651.51
Estimated proportion of fees to project value per unit	.81%	.04% – .05%
Source: City of Piedmont, LWC		· · ·

Table C-8: Building and Planning Fees for Single-Family and Multi-Family

If a new single-family home with a project value of \$2,369,680 were to be built in the City today, planning fees would be \$5,175 if no variance were required. The building permit fee would depend on the number of fixtures, outlets, and plumbing connections, but would be approximately \$7,993. For a new home on a vacant lot, the City sewer connection fee would be \$1,252. Additional fees associated with connecting to the East Bay Municipal Utility District (EDMUD) water system may be required but are outside the City's control. Such fees would not apply if the project involved demolishing and rebuilding an existing home. Total permitting fees would represent .81 percent of the total project value, a lower figure compared to those reported for other Alameda County communities.

The same fee schedule applies to multi-family and mixed-use developments, resulting in increased permitting and planning costs that scale with project value for every \$1,000 over \$1 million. Furthermore, larger multi-family projects would be subject to the California Environmental Quality Act (CEQA) and require either an initial study/negative declaration or a full environmental impact report (EIR). The City collects fees related to environmental assessment to recover the cost of consultants and administrative handling. However, even with these added costs, total permitting fees per unit would represent only .04 to .05 percent of a \$18 million market rate project.

### C.2.5 On and Off-site Improvements and Impact Fees

New development in Piedmont is required to provide several on- and off-site improvements to serve its new residents some which vary depending on the zone or type of development. Many development sites in Piedmont are individual vacant or underutilized lots with full utilities, street frontage, sidewalks, access, and services and require no site improvements other than construction of utility laterals to connect a parcel with the electric, gas, sewer, water, drainage, and telecommunication facilities in the adjacent public right-of-way.

For projects that require improvements, City has adopted engineering and design standards to inform developers of how these improvements should be constructed in Public Works Standards Details and Chapter 19 (Subdivisions), Article VII (Design and Improvements; Dedication). Public improvement obligations include:

- Access:
  - Requiring every lot or parcel to have access to a public or private street;
  - Requiring lots located on public streets in residential zoning districts to have a minimum frontage in accordance with the Piedmont Zoning Code; and
  - Requiring to reserve strips, or nonaccess at the end of streets or at the boundaries of a subdivision to be dedicated unconditionally to the City, when required by the City;
- Frontage improvement:
  - Requiring the frontage of each lot be improved to its ultimate adopted geometric section, including, but not limited to street structural sections, curbs, sidewalks, drive approaches and transitions; and
  - Providing transit facilities (bus shelters, bus turnouts, and bus pads) on a collector street or major street when requested by the local transit authority;
- Storm drainage:
  - Collect and convey stormwater runoff by an approved storm drain system from the subdivision;
  - Requiring storm drain system to be designed for ultimate development of the watershed; and
  - Requiring storm drainage for protecting of abutting and off-site properties that would be adversely affected by any increase in run-off attributed to the development;
- Sanitary sewers:
  - Requiring each unit or lot within a subdivision to be served by an approved sanitary sewer system, design for the ultimate development of the area;

- Water supply:
  - Requiring each unit or lot within a subdivision to be served by an approved domestic water system; and
- Utilities (Gas, Electric, and Telephone):
  - Requiring utilities to be placed underground if the adjacent property has underground facilities (the City Council may waive the undergrounding requirement and require an in-lieu fee at its discretion).

The City has not adopted any requirements above and beyond those authorized by the Subdivision Map Act; however, other improvements may be required, as needed, to mitigate environmental impacts per the California Environmental Quality Act.

The City's road network hierarchy is established in the City's Transportation Element, with classifications based on average daily traffic volume and ranging from arterial (8,000+ vehicles per day) to local (<1,000 vehicles per day). Road standards are established to provide a range of possible configurations for each type of road. Roads in hilly neighborhoods are recommended to have a curb-to-curb width of 34 feet, with two travel lanes that are each 10 feet wide and two parking lines that are each 7 feet wide. In flatter areas, a curb-to-curb width of 38 feet, with 12-foot travel lanes and 7-foot parking lanes is recommended.

The City's Planning Division requires that developers dedicate frontage to the City for the construction of public right-of-way improvements, such as sidewalks and driveways. Chapter 18 (Streets and Sidewalks), Article V (Required Construction and Repair of City Sidewalks and Driveways) provides the required conditions of when construction and repair of City sidewalks and driveways by property owners, as determined by the Superintendent of Streets. The City requires private property owners to report existing sidewalk and driveway conditions when damaged or deteriorated. Currently, most development in Piedmont occurs where sidewalks already exist.

The City requires developers to install sidewalks when a property is developed, in conjunction with the sale of a property, when a property owner is aware of unsafe conditions, and when the aggregated value of City permits is \$5,000 or more. These types of improvements are typical in communities when land is first developed and not a unique constraint to Piedmont. A review of recent cost estimates provided by applicants determined costs range from \$30 per square foot for large sidewalk projects to \$70 per square foot for small sidewalk projects. As required by state law, the City exempts certain types of development, including accessory dwelling units, from improvement requirements, to help facilitate their production.

In addition to the above requirements, lots located on both public and private streets are required to have the frontage requirements of the Piedmont Zoning Code for the applicable zone. These include a minimum of 60 feet in Zones A and B, a minimum of 90 feet in Zone C, no minimum in Zone D, and a minimum of 120 feet in Zone E. While these types of requirements result in

additional development costs, these improvements are uniform to all projects and provide the necessary facilities and services for a safe and quality living environment.

Other improvements such as streetlights, fire hydrants, signs, street trees, landscaping, or fees in-lieu of these improvements are required at the discretion of the City engineer and in accordance with Chapter 19 and City standards and specifications.

Pursuant to State law and Housing Element programs to implement SB 9, the City of Piedmont does not require off-site improvements for eligible SB 9 applications in the single-family zoning districts, Zone A and Zone E, the predominant zoning type in Piedmont.

The Housing Element does identify larger sites outside of the single-family zoning districts that may require subdivision and new parcellation, and the additional need for new blocks, public or private streets, curb and gutter replacement, stormwater pollution control, sidewalks, tree planting, and similar onsite amenities which contribute to public health and safety. These required improvements are not a constraint to development, as they represent standards improvements to ensure connectivity with the surrounding neighborhood. However; there **isare** not always clear standards for the improvements that are needed, which may impact predictability of housing approvals. Program 1.T (On- and Off-Site Improvement Standards) directs the City to develop clear on- and off-site improvement standards to facilitate and mitigate the impacts of new development.

The majority of the sites in the sites inventory are already developed and would not require any on\_ or off-site improvements. The largest site identified in the Housing Element, described in Appendix B, Section B.3.1 (Moraga Canyon Specific Plan), is part of a Specific Plan with an active Request for Proposals. As a City-led project, this will allow the City greater control over the parcellation process, the financing of required improvements, and developer negotiations.

Because Piedmont is generally built out and all development opportunities are on sites with a full complement of existing urban services, impact fees have not been required. Piedmont is one of the few cities in the East Bay that does not collect school or park impact fees. This represents a significant savings relative to the cost of development in nearby communities.

# C.2.6 Other Potential Regulatory Constraints

Landlords in Piedmont, whether leasing out a room in a single-family residence or units in an apartment building, are required to pay business taxes on rental property of \$200 per year or \$13.95 per thousand dollars of gross rental receipts, whichever is greater. The City has reported that this tax has not been an impediment to the development of rental housing and has not been raised in the past two decades.

Division 17.40 (Residential Rentals) establishes regulations governing the rental of residential property in the City, including both short-term and long-term rentals. One general provision limits the owner of a single-family dwelling unit in any zoning district to rent to only a single lessee per dwelling unit. This regulation presents a potential constraint to housing, as it limits the practice of

owners of larger single-family residences from leasing multiple rooms to several tenants in a way that increases rental housing availability without the need for new construction. Program 5.B (Shared Housing Matching Services) directs the City to promote shared housing opportunities through education, counseling, and relaxation of the limit on the number of leases per single-family residence (see also Programs <u>4.N, 4.P, and 5.H).</u>

# Section C.3 Non-Governmental Constraints

Market factors over which a local government has only limited ability to control can influence the jurisdiction's capacity to develop more housing. These market-related constraints include land cost, construction cost, and the availability of financing. An assessment of these non-governmental constraints can inform the development of potential actions that can ameliorate its impact.

# C.3.1 Housing Supply/Conditions

### Market Overview: For-Sale

As shown in the Needs Assessment (Appendix A, Figure A-39), the region's home values have increased gradually since 2001, except for a decrease during the Great Recession. The rise in home prices has been especially steep since 2012, with the median home value in the Bay Area increasing by 142 percent by 2020. The typical home value in Piedmont has increased even more sharply in this same time period, estimated at \$2,369,688 in December 2020, a 668 percent increase from \$308,475 in 2001.

Since the beginning of the recovery from the Great Recession in 2012, interest rates have been maintained at low levels of 3.5 to 4.5 percent. Due to the COVID-19 pandemic, however, national 30-year mortgage rates have dropped to historically low levels, declining to 2.7 percent in late 2020. When interest rates are low, capital investment and housing production generally increase, and more people are likely to take out a mortgage than when interest rates are higher. In addition, consumers are able to borrow more money for the same monthly payment. Extremely low interest rates are one of the factors that has led to overall increased home values in Piedmont above what has been seen in the past several years. Coupled with the general desire during the pandemic to move from denser to more spacious neighborhoods, the housing market will likely continue to be competitive in the near future.

### Market Overview: Rental

As shown in the Needs Assessment (Appendix A, Figure A-40, and Figure A-41), Piedmont rents are much higher than rents in Alameda County and the Bay Area as a whole. According to U.S. Census data, the median rent paid in Piedmont in 2019 was \$3,133, increasing 70.4 percent in the past 10 years, while rents in Alameda County have increased 56.2 percent. Meanwhile,

median rent in the Bay Area region has increased 54.6 percent in the same time period. The rate of rent increase in Piedmont has far outpaced both the County and the Bay Area.

Per the Needs Assessment (Appendix A, Figure A-43), a greater percentage of renters are extremely cost-burdened, but the absolute number of cost-burdened owners is greater (i.e., a smaller percentage, but a much larger base). An estimated 9 percent of renters spend 30 to 50 percent of their income on housing, compared to 13 percent of those that own. Additionally, 12 percent of renters spend 50 percent or more of their income on housing, while 8 percent of owners are severely cost-burdened. Of note, housing cost burden could not be determined for 17 percent of renter occupied housing units. In total, the data show that 21 percent of both owner and renter occupied units are cost-burdened.

# C.3.2 Development Costs

### Land Costs

Due to the lack of vacant property in the City, a residual land value analysis was used to estimate the price of land in Piedmont. The analysis used comparables recently sold within the past two years (2020 through 2021). Due to a lack of recent sales within Piedmont City limits, several comparables were selected from neighboring Oakland, no more than several blocks from its border with Piedmont. Individual lots ranged from \$148 to \$1,170 per square foot, or about \$6,455,320 to \$50,955,846 per acre. Lot sizes ranged from approximately 3,750 to 25,628 square feet. Residential multi-family land in and near the City is estimated to cost an average of \$399 per square foot, or about \$17,395,689 per acre.

There we no recent raw land sales in Piedmont, and the City is generally built out. The lack of available land is considered a constraint to development, as housing production will most likely occur on more expensive opportunity sites for redevelopment. A developer will need to pay for the existing on-site improvement before demolishing it, resulting in a cost premium over vacant land. In addition, sites with existing uses will most likely incur more costs due to the removal of on-site structures.

### **Construction Costs**

According to a March 2020 report published by the Terner Center for Housing Innovation at UC Berkeley, construction costs for multi-family housing in California have climbed 25 percent between 2009 and 2018. This increase is in part due to the higher cost of building materials, such as wood, concrete, and steel, as well as prevailing wage requirements. According to RSMeans, construction costs (including materials and labor but excluding soft costs such as fees) for a small apartment complex in the Piedmont area ranged between \$169 to \$200 per square foot in 2021. Construction costs can vary depending on the type of development, ranging from more expensive steel-frame Type I construction to more affordable wood-frame Type V. Due to the smaller scale, single-family homes tend to be more expensive to construct on a per square foot basis than multi-

family. This cost can fluctuate depending on the type and quality of amenities to the property, such as expensive interior finishes, fireplaces, swimming pools, etc.

Soft costs are the costs that are not directly incurred by the physical construction of the development. These costs include services for architectural, consultant, and legal services, as well as permitting requirements and impact fees. They generally range from 15 to 30 percent of total development costs but can fluctuate depending on local fees and exactions. Please refer to the Permit and Development Fees section, above, for a discussion of the City's required permit and development fees.

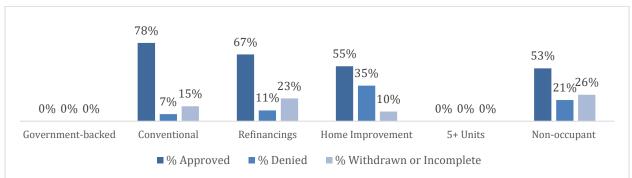
# C.3.3 Availability of Financing

The availability of financing can impact rates of homeownership. The ability to secure financing can be influenced by several factors, including creditworthiness, debt-to-income ratio, and the restrictiveness of mortgage lending standards. Reviewing data collected through the Home Mortgage Disclosure Act (HMDA) can reveal the role the lending market has had on local home sales. Home purchase loans in 2020 are summarized in Table C-9 below.

All traditional home loan applications (between government-backed and conventional) in 2020 were for conventional loans, for a total of 141 conventional home loan applications. This disparity could be driven from high home values in Piedmont, as government-backed loan programs typically have a maximum loan amount. The approval rate for conventional loans was 78 percent.

In competitive housing environments, where purchasing a new home may be out of reach for some, home renovations can be a desirable and more affordable way to add value to property. There were 62 loan applications for home improvement in 2020. The approval rate for these types of applications was 55 percent.

Туре	Total Applications
Government-backed	-
Conventional	141
Refinancing	927
Home Improvement	62
5+ Units	-
Non-occupant	38
Source: HMDA, 2020	





Source: HMDA, 2020

### C.3.4 Local Opposition to New Housing Construction

In some cases, local community opposition can be a nongovernmental barrier to development. Opposition is founded on general fears and misconceptions about change. The Housing Element includes new housing programs to inform and educate the Piedmont community about Housing Element program goals, opportunities, and benefits. Programs Programs 4.G (Clarify the City Charter through Outreach to Residents), (7.A (Public Information), 7.B (Fair Housing Referrals), and 7.C (Housing Equity), and 7.D (Fair Housing Task Force) describe how the City of Piedmont will continue to engage with residents and property owners, share information, and overcome misconceptions about affordable housing. The objectives of these programs are to promote the development of housing for all persons regardless of race, religion, ethnic background, or other arbitrary factor, as well as engage BIPOC members of the Piedmont community, promote public education and awareness of fair housing requirements, and reduce public misconceptions about low-income housing. Public engagement is proactive, and leads to development that is more welcomed and supported by community members.

### C.3.5 Summary

Economic conditions in Piedmont reflect a competitive housing market. Residential developments can garner higher home sale prices and rental rates than across the ABAG region. As such, Piedmont has market conditions that favor the development of both for-sale and for-rent housing. Due to high housing demand, however, Piedmont is generally built out, so future housing development will be constrained by existing development or require demolishing existing structures, improvements, and uses. The lack of available vacant land may constrain housing production due to the increased costs associated with redevelopment.

# **Environmental and Infrastructure Constraints**

# C.3.6 Environmental Constraints

Piedmont is surrounded on all sides by the City of Oakland and has been built out since the 1960's, with no potential for annexation. As the City is almost entirely zoned for single-family residential use, traditional redevelopment strategies that produce multi-family units are precluded without zoning amendments.

Wildfire is Piedmont's most significant environmental hazard. Over a third of the City's residential area is located in a Fire Hazard Severity Zone, with increased exposure in the southeast where over nine percent of the City is in a Very High Fire Hazard Severity Zone (VHFHSZ). Parts of Piedmont have similar landscape character as the area burned in the devastating 1991 Oakland Hills Fire, the southern extent of which nearly reached the City's open spaces along Upper Moraga Canyon. The 2019 Local Hazard Mitigation Plan summarizes multiple mitigation actions taken to prepare for the threat of wildfire, including improved hydrants, backup water sources, and the undergrounding of utilities in VHFHSZs. However, wildfire remains a highly likely occurrence, especially during summer months, and has significant implications for the City's residential housing stock. The CEQA environmental document for the Housing Element discusses wildfire risk as it relates to sites in the sites inventory in greater detail. Development of sites within the sites inventory is not constrained by wildfire risk. For the Moraga Canyon Specific Plan Area, any wildfire issues would be addressed in the project design and CEQA environmental document relative to that project.

Piedmont is not affected by serious flooding, but the City is less than half a mile from the Hayward fault and would be subject to severe shaking in a major earthquake. However, the Statedesignated Special Study Zone associated with the Hayward Fault does not extend within Piedmont and ends just east of City limits. As with many Bay Area cities, higher construction costs may result from the need to design or retrofit projects to withstand seismic activity, but development of sites identified in the sites inventory is not constrained by seismic activity.

Piedmont does not have any hazardous material sites, and none of the properties identified in sites inventory analysis would require soil cleanup or remediation prior to development.

The City hosts several open spaces along Upper Moraga Canyon, including Blair Park. An amendment to the General Plan and Zoning Ordinance would be required to allow for higher density residential development on these sites. To that end, the City has proposed (as part of Program 1.L) a new specific plan to activate four City-owned parcels to provide a viable development opportunity for mixed-income residential development.

As detailed in Appendix B, Section B.3.1 (Moraga Canyon Specific Plan), the specific plan will be designed to utilize the parcels in question as efficiently as possible while anticipating environmental constraints. The two largest subareas, located and accessed from Moraga Avenue,

are relatively flat and provide the greatest potential for affordable multi-family development. The development expected north of Coaches Field with steeper topography is anticipated to be lower density. Grading and access will be addressed during the specific plan process, but these sites are not otherwise exposed to greater environmental constraints or risks than development elsewhere in the City.

The other sites identified for housing in Appendix B <u>generally</u> are not unnecessarily constrained by <u>shape</u>, <u>easements</u>, <u>relocation</u>, <u>or parking replacement</u>, <u>including</u> steep topography<sup>1</sup>, unique lot sizes, or other environmental constraints. <u>Additionally</u>, <u>all sites in Piedmont are infill sites and</u>, <u>as</u> <u>such</u>, <u>may be exempt from CEQA review</u>. There are <u>twosix</u> sites that would require an access easement as they are not located along a street frontage. <u>However</u>; <u>however</u>, these sites are owned by a single property owner and could be developed. Impact of parking requirements (such as replacement parking) and the cumulative impact of zoning regulations on sites based on size or configuration <u>and</u> are addressed above in Section C.2 (Governmental Constraints)—). <u>Additionally</u>, the City's draft Transportation Demand Management (TDM) program allows for parking reductions for shared uses in a market-rate mixed use development.

Table C-10 below provides all sites from the sites inventory in Appendix B, Table B-11. The table identifies whether there is a presence of any of the environmental constraints for each parcel in the sites inventory. As seen below in Table C-10, except for six sites that require access easements (which under common ownership) there are no sites in the site inventory with environmental constraints.

<u>APN</u>	<u>Address</u>	<u>Units Realistic</u>	<u>Environmental</u> <u>Constraints (Yes/No)</u>
<u>050 086000400</u>	1069 WINSOR AVE	<u>1</u>	No
<u>050 092800400</u>	770 KINGSTON AVE	<u>1</u>	No
<u>050 092801301</u>	KINGSTON AVE	<u>1</u>	No

Table C-10: 6th Cycle Housing Element Site Inventory by Environmental Constraints

<sup>1</sup> The City has recently issued building permits for two properties on slopes and limited access: 89 Maxwelton Road (APN: 50-4579-41) and 1635 Grand Avenue (APN: 50-4547-25-1), demonstrating that sites that may otherwise be assumed to have environmental constraints are in fact being developed in Piedmont.

The 89 Maxwelton Road site is located on a lot with a 42.3 percent slope and requires additional soil for grading of the site. The site also has limited road access and is on a narrow winding road. While the development project is located on a relatively steep slope and has limited road access, the environmental conditions do not constrain the project from being developed. The 1635 Grand Avenue site is a formerly vacant, sloping lot and which simultaneously built a new single-family residence with an attached ADU. While the site may be considered environmentally constrained due to the sloping lot, development was able to be successfully completed.

APN	<u>Address</u>	<u>Units Realistic</u>	<u>Environmental</u> <u>Constraints (Yes/No)</u>
050 455001500	HOWARD AVE	<u>1</u>	<u>No</u>
050 455104100	NACE AVE	<u>1</u>	No
<u>050 457100101</u>	MORAGA AVE at Pala	<u>1</u>	No
<u>050 457902001</u>	MORAGA AVE owned by 261 Scenic	<u>1</u>	No
<u>050 457903300</u>	1 MAXWELTON ROAD	<u>1</u>	No
<u>050 457904300</u>	<u>14 NELLIE AVE</u>	<u>1</u>	No
<u>050 457905601</u>	<u>1 ABBOTT WAY</u>	<u>1</u>	No
<u>050 460101802</u>	156 SCENIC AVE	<u>1</u>	No
<u>050 460102003</u>	162 SCENIC AVE	<u>1</u>	No
<u>050 460104400</u>	279 SCENIC AVE	<u>1</u>	No
<u>050 462104601</u>	538 BLAIR AVE	<u>1</u>	No
<u>051 466801934</u>	REQUA PL	<u>1</u>	No
<u>051 467603400</u>	148 HAZEL LN	<u>1</u>	No
<u>051 469301000</u>	780 HIGHLAND AVE	<u>1</u>	No
<u>051 469900902</u>	551 MOUNTAIN AVE	<u>1</u>	No
<u>051 470000500</u>	415 PACIFIC AVE	<u>1</u>	No
<u>051 471302300</u>	14 LITTLEWOOD DR	<u>1</u>	No
<u>051 473200400</u>	117 WOODLAND WAY	<u>1</u>	No
<u>051 473300702</u>	WILDWOOD GARDENS	<u>1</u>	Access Easement Needed
<u>051 473301800</u>	WISTARIA WAY	<u>1</u>	No
<u>051 473600202</u>	85 WILDWOOD GARDENS	<u>1</u>	No
<u>051 473602301</u>	370 WILDWOOD AVE	<u>1</u>	No
<u>051 473602307</u>	WILDWOOD AVE	<u>1</u>	No
<u>051 473902100</u>	OAK RD	<u>1</u>	No
<u>051 474502907</u>	PORTAL AVE	<u>1</u>	No
<u>051 478600800</u>	62 FARRAGUT AVE	<u>1</u>	No
<u>051 482800703</u>	280 INDIAN RD	<u>1</u>	No
<u>051 482801003</u>	280 INDIAN RD	<u>1</u>	No
<u>051 482800904</u>	280 INDIAN RD	<u>1</u>	No
<u>051 480303700</u>	403 HAMPTON RD	<u>1</u>	No

#### Table C-10: 6<sup>th</sup> Cycle Housing Element Site Inventory by Environmental Constraints

<u>APN</u>	<u>Address</u>	<u>Units Realistic</u>	<u>Environmental</u> <u>Constraints (Yes/No)</u>
<u>051 480901002</u>	50 ST JAMES PL	<u>1</u>	No
<u>051 481201700</u>	SANDRINGHAM RD	<u>1</u>	No
<u>051 480901900</u>	22 VALANT PL	<u>1</u>	No
<u>051 481302200</u>	ST JAMES DR	<u>1</u>	No
<u>051 481801600</u>	111 SANDRINGHAM RD	<u>1</u>	No
<u>051 481900100</u>	490 HAMPTON RD	<u>1</u>	No
<u>051 481902000</u>	440 HAMPTON RD	<u>1</u>	No
<u>051 482003300</u>	PARK BLVD	<u>1</u>	No
<u>051 482003500</u>	PARK BLVD	<u>1</u>	No
<u>051 482003700</u>	PARK BLVD	<u>1</u>	No
<u>051 482600600</u>	HUNTLEIGH RD	<u>1</u>	No
<u>051 482600900</u>	139 LEXFORD RD	<u>1</u>	No
<u>051 482600700</u>	145 LEXFORD RD	<u>1</u>	No
<u>051 470104603</u>	43 BELLEVUE AVE	<u>1</u>	No
<u>051 472800104</u>	26 SEA VIEW AVE	<u>1</u>	Access Easement Needed
<u>051 472800401</u>	26 SEA VIEW AVE	<u>1</u>	Access Easement Needed
<u>051 472800502</u>	GLEN ALPINE RD	<u>1</u>	Access Easement Needed
<u>051 472800503</u>	GLEN ALPINE RD	<u>1</u>	Access Easement Needed
<u>051 472800604</u>	74 SEA VIEW AVE	<u>1</u>	Access Easement Needed
<u>051 472802000</u>	5 HAMPTON RD	<u>1</u>	No
<u>051 472802100</u>	5 HAMPTON RD	<u>1</u>	No
<u>051 480201300</u>	17 GLEN ALPINE RD	<u>1</u>	No
<u>051 480201600</u>	INDIAN GULCH RD	<u>1</u>	No
<u>051 480300101</u>	70 SOTELO AVE	<u>1</u>	No
048A700200303	898 RED ROCK RD	<u>72</u>	No
050 462300500	356 HIGHLAND AVE (terrace)	<u>2</u>	No
050 462300602	356 HIGHLAND AVE	<u>18</u>	No
050 462401000	333 HIGHLAND AVE	<u>14</u>	No
050 462401100	333 HIGHLAND AVE	<u>5</u>	No
050 462401200	345 HIGHLAND AVE	<u>10</u>	No

#### Table C-10: 6<sup>th</sup> Cycle Housing Element Site Inventory by Environmental Constraints

<u>APN</u>	<u>Address</u>	<u>Units Realistic</u>	<u>Environmental</u> Constraints (Yes/No)
<u>050 455700200</u>	1333 GRAND AVE	<u>9</u>	No
<u>050 455700401</u>	1331 GRAND AVE	<u>9</u>	No
<u>050 455700500</u>	1327 GRAND AVE	<u>6</u>	No
<u>050 455700600</u>	1321 GRAND AVE	<u>6</u>	No
<u>050 455700700</u>	1311 GRAND AVE	<u>6</u>	No
<u>050 455700800</u>	1243 GRAND AVE	<u>6</u>	No
<u>050 455700900</u>	1239 GRAND AVE	<u>6</u>	No
<u>050 455701000</u>	1235 GRAND AVE	<u>5</u>	No
<u>051 463801501</u>	1246 GRAND AVE	<u>6</u>	No
<u>050 457901900</u>	MORAGA AVE	<u>TBD w/ Specific</u> <u>Plan</u>	<u>No</u>
<u>050 457908000</u>	MORAGA AVE	<u>TBD w/ Specific</u> <u>Plan</u>	<u>No</u>
<u>051 482001118</u>	5201 PARK BLVD	<u>37</u>	No
048A700200303	898 RED ROCK RD	<u>30</u>	No
<u>050 457906100</u>	643 MORAGA AVE	<u>30</u>	No
<u>050 455801502</u>	1337 GRAND AVE	<u>41</u>	No
<u>050 455701501</u>	1221 GRAND AVE	<u>42</u>	No
050 092700403	OLIVE AVE	<u>3</u>	No
<u>050 092700500</u>	OLIVE AVE	<u>2</u>	No
050 092700600	OLIVE AVE	<u>2</u>	No
050 092700700	OLIVE AVE	<u>2</u>	No
<u>050 092701300</u>	OAKLAND AVE	<u>1</u>	No
050 462300400	400 HIGHLAND AVE	<u>25</u>	No
051 463603500	1300 GRAND AVE	<u>7</u>	No
<u>051 481201110</u>	4925 PARK BLVD	<u>25</u>	No

#### Table C-10: 6th Cycle Housing Element Site Inventory by Environmental Constraints

### C.3.7 Infrastructure Constraints

Piedmont does not experience issues with traffic congestion, emergency services, or school enrollment that could be considered a development constraint, as these services have been determined to be stable and adequate for the foreseeable future. Public facilities and

infrastructure have a direct influence on a city's ability to accommodate residential growth. As described in the Resources section, all sites in the inventory have access to public facilities and infrastructure, including dry utilities. To comply with SB 1087, the City will immediately forward its adopted Housing Element to EBMUD so they can grant priority for water and sewer service allocations to proposed developments that include units affordable to lower-income households. Moreover, to expand housing choices for lower income households (including persons with disabilities), increase housing development opportunities, address community concerns regarding access, and target investment in areas that could be impacted by failing infrastructure, the City is implementing Program 4.W (Place-Based Improvement Priority Program).

### Water

Like many cities in the Bay Area and across California, drought is a persistent, regional concern and jurisdictions must anticipate its wide-reaching economic, environmental, and societal impacts. The City's 2019 Local Hazard Mitigation plan indicates that the most significant impacts associated with drought in Piedmont relate to water intensive activities such as municipal usage, commerce, tourism, recreation, and wildfire protection.

The East Bay Municipal Utility District (EBMUD) supplies water and provides wastewater treatment to areas of Alameda and Contra Costa counties, including Piedmont. EBMUD owns, operates, and maintains the water distribution system that brings Sierra Nevada snowmelt and seasonal runoff through a distribution and treatment system to Piedmont. Every 10 years, EBMUD performs a comprehensive demand projections study to understand water demand and supply projections for a 30-year horizon. The most recent update was completed in 2020, and projected demand and required supply, through 2050.

As reported in EBMUD's 2020 Urban Water Management Plan, the water demand forecasting methodology relied on long-term planning documents approved and adopted by the local and regional land use agencies. Specifically, "Growth projections in EBMUD's future water demand is a reflection of planned land-use changes and redevelopment projects forecasted by the local and regional land use agencies" (EBMUD Urban Water Management Plan, 2020). As demonstrated in the Urban Water Management Plan, EBMUD shows adequate capacity to accommodate demand through 2050 through a diversified and resilient portfolio that includes recycled water and conservation programs.

EBMUD's Board of Directors approved Policy 3.07, which ensures that priority for new water service connections during restrictive periods is given to proposed developments within EBMUD's existing service area that include housing units affordable to lower-income households in accordance with California Government Code Section 65589.7. Policy 3.07 also states that EBMUD will not deny an application for services to a proposed development that includes affordable housing unless certain specific conditions are met, which could include a water shortage emergency condition, or if EBMUD is subject to a compliance order by the Department of Public Health that prohibits new water connections.

The City is coordinating with EBMUD to retrofit water lines to minimize the service disruption that could occur after an earthquake. EBMUD is upgrading its entire East Bay water storage and conveyance system, improving post-earthquake firefighting capacity, and ensuring the reliability of the drinking water supply.

### Sewer and Stormwater

The City's sewer and storm drainage system was designed and installed many years ago and, although it adequately discharges current day loads, there are hotspots where localized flooding does occur. Furthermore, water and sewer infrastructure are a primary impact during a large earthquake event. The City's sanitary sewer replacement program, in concert with systemwide upgrades being conducted by EBMUD, will help reduce the risk of failure during a major earthquake. However, expansions and/or upsizing to the local sanitary sewer collection system may be required to support increased housing development.

As reported in EBMUD's 2020 Urban Water Management Plan, EBMUD's wastewater service district (known as Special District No. 1, or SD-1) treats domestic, commercial, and industrial wastewater for several East Bay cities, including Piedmont. Each of these communities operates sewer collection systems that discharge into one of five EBMUD sewer interceptors. The City operates a municipal sanitary sewer collection system that conveys wastewater from Piedmont and portions of Oakland.

The City of Piedmont's collection system is generally a gravity-fed system consisting of over 48 miles of sanitary sewer mains ranging in size from 6 to 15-inches. Additionally, the City's collection system carries wastewater from portions of the sanitary sewer collection system owned and maintained by the City of Oakland. Piedmont's collection system is divided into 24 sanitary sewer subbasins. Effluent collected from both Oakland uphill to Piedmont and the sewer collection system within the City connects at 22 different locations to the City of Oakland's sewer collection system and ultimately to EBMUD's north sanitary sewer interceptor. The EBMUD interceptor carries sewer flows from the East Bay communities' collection systems to EBMUD's wastewater treatment plant. The plant provides secondary treatment for a maximum flow of 168 million gallons per day (mgd). Primary treatment can be provided for up to a peak flow of 320 mgd. The average dry weather flow from 2010 to 2019 was approximately 54 MGD.

The de-chlorinated wastewater is discharged through an outfall 1.2 miles off the East Bay shore into the San Francisco Bay. Solids are pumped to digesters for stabilization and are then dewatered and hauled offsite. Methane generated by the digesters is used to produce renewable energy. In addition to the main wastewater treatment plant, EBMUD operates three wet weather treatment facilities. These facilities were constructed in the late 1980s to handle all the wet weather flows generated from infiltration and inflow (I&I) into the satellite agencies' collection systems. The volume of wet weather flow is generally as high as 15 times the average dry weather flow. During periods of wet weather, the wet weather facilities are designed to provide primary treatment to the wet weather sewage flow prior to discharge into San Francisco Bay.

# **Dry Utilities**

Electricity in Piedmont is provided jointly by East Bay Community Energy, a Clean Choice Energy (CCE) program, and PG&E. Natural gas is provided solely by PG&E. Additional dry utilities include cable TV/internet (AT&T and Comcast) and solid waste (Republic Services). All dry utilities are available throughout the City for any future development or redevelopment.

# Appendix D: Evaluation of the 2015-2023 Housing Element

# Contents

Appendix I	D: Evaluation of the 2015-2023 Housing Element	D-1
Section D.1	Existing Housing Programs Review	D-2

## Section D.1 Existing Housing Programs Review

This Appendix documents the implementation status of the current Housing Element programs. The main purpose is to evaluate which programs were successful and should be continued, and which programs were ineffective and should be eliminated or modified.



During the 5th housing element cycle, the City permitted 123 total housing units (63 above and beyond the 5<sup>th</sup> Cycle RHNA of 60 housing units), 11 of which were deed-restricted (four were deed-restricted to extremely low/very low income persons, two were deed-restricted to low income persons, and five were deed-restricted to moderate income persons). The City issued building permits for 21 accessory dwelling units (ADUs) in 2020, 22 ADUs in 2021, and 2627 ADUs-so far in 2022.

Programs of note that the City was successful in implementing include:

- Redevelopment of the former PG&E substation site on Linda Avenue, which provided seven new townhomes.
- A 2017 comprehensive update to the zoning code that incentivized ADU production, relaxed parking, lot size and other requirements that have helped meet the special housing needs of large households, lower-income households (which includes seniors, female-headed households), persons with disabilities, and multi-generational families.
- A 2017 comprehensive update to the City's zoning ordinance (City Code Chapter 17), including modifications to regulations for mixed-use development that relaxed standards for parking, lot coverage, setbacks and building height.
- Comprehensive update of design guidelines consistent with Action 28.E of the Piedmont General Plan in 2019.
- Adoption of Accessory Dwelling Unit standards consistent with State law in 2019-2020.
- Assisting Habitat for Humanity to provide services to low-income residents.
- Working with faith-based groups to serve residents in need in Piedmont and the greater East Bay.
- Establishment of a Reasonable Accommodation process that has met the special housing needs of elderly and disabled residents, enabling them to remain in place.
- Implementing a media strategy that includes providing printed handouts to the public, as well as maintaining a webpage dedicated to information about housing (www.Piedmontishome.org).

The cumulative effect of the successful implementation of several 5<sup>th</sup> Cycle programs was to diversify the housing stock and expand housing opportunities for all types of Piedmont households. Programs targeting smaller unit sizes (e.g. ADUs), multi-family housing, and housing affordability

have a positive impact on special needs groups that traditionally have a more difficult time securing housing. To increase the impact the City's Housing Element has on supporting special needs groups, such as large families, female-headed single parent households, people experiencing homelessness, persons with disabilities, seniors, and households with extremely low incomes, the 6th Cycle Housing Element includes more programs targeting new construction of multi-family, missing middle and ADU product types, streamlined development review, and support in reducing costs. The impact of 5<sup>th</sup> Cycle policies and programs on each special needs group, as well as 6<sup>th</sup> Cycle programs to further support for these groups is listed below.

- Large Families:
  - The 5<sup>th</sup> Cycle had limited impact on providing new opportunities for large households. As noted in Appendix A, the City's large household population has a variety of <u>market-rate</u> housing options, with many houses having 5 or more bedrooms. To further support large renter households, the City includes programs to increase multi-family housing opportunities, such as:
    - Program 1.F (Increase Allowances for Housing in Zone B)
    - Program 1.G (Facilitating Multi-family Development in Zone C)
    - Program 1.H (Increase Allowances for Housing in Zone D)
    - Program 1.L (Specific Plan)

## • Female-headed/Single Parent Households:

- The 5<sup>th</sup> Cycle had limited direct impact on single parent households. Because single parent households often have challenges with overcrowding, overpayment, and access to housing options, diversification of housing stock and promoting more affordable housing options support this housing group. Programs include:
  - Program 1.D (Allow Religious Institution Affiliated Housing Development in Zone A)
  - Program 1.F (Increase Allowances for Housing in Zone B)
  - Program 1.G (Facilitating Multi-family Development in Zone C)
  - Program 1.H (Increase Allowances for Housing in Zone D)
  - Program 1.J (SB 9 Facilitation Amendments)
  - Program 1.L (Specific Plan)
  - Program 1.M (Manufactured and Mobile Homes)
  - Program 2.B (Availability of Small Homes)
  - Program 4.L (Allow Parking Reductions for Multi-Family, Mixed-Use, and Affordable Projects)

Program 7.E (Fair Housing Mobility Program)

## • People Experiencing Homelessness:

- No transitional, supportive, or emergency housing was developed in the 5<sup>th</sup> Cycle. To further support persons experiencing, or at risk of experiencing homelessness, the 6<sup>th</sup> Cycle includes the following programs:
  - Program 4.N (Allow Transitional and Supportive Housing by Right in Zones that Allow Residential Uses)
  - Program 4.O (Allow Low Barrier Navigation Centers by Right in Zones that Allow Residential Uses)
  - Program 4.Q (Parking Reductions for Persons with Disabilities, Seniors, and Other Housing Types)
  - Program 4.T (Establish Standards for Emergency Shelters)
  - Program 4.V (Allow Emergency Shelters As Accessory Uses to Religious Facilities in Zone A)
  - Program 5.E (Housing Support for Families in Crisis)
  - Program 5.F (EveryOne Home)
  - Program 5.G (Faith Community Participation)

## • Persons with Disabilities:

- The 5<sup>th</sup> Cycle had some programs directed to promoting housing for persons with disabilities. While the City has administrative procedures in place to address housing for persons with disabilities, the 6<sup>th</sup> Cycle continues to facilitate housing for this special needs group-<u>through the following programs:</u>
  - Program 4.N (Allow Transitional and Supportive Housing by Right in Zones that Allow Residential Uses)
  - Program 4.P (Residential Care Facilities)
  - Program 4.Q (Parking Reductions for Persons with Disabilities, Seniors, and Other Housing Types)
  - Program 5.D (Accommodations for Disabled Persons)
  - Program 5.J (Developmentally Disabled Residents)
  - Program 5.L (Definition of Family)

## • Seniors:

- The 5<sup>th</sup> Cycle policies and programs did not directly result in production of senior housing. However; seniors on fixed incomes often face affordability challenges. To support seniors in Piedmont who may benefit from additional income from renting rooms or units on their property and provide more housing choices overall, the 6<sup>th</sup> cycle includes the following programs:
  - Program 1.B (Market-Rate Accessory Dwelling Units)
  - Program 2.B (Availability of Small Homes)
  - Program 3.F (Incentives for Rent-Restricted ADUs)
  - Program 4.Q (Parking Reductions for Persons with Disabilities, Seniors, and Other Housing Types)
  - Program 5.A (Shared Housing Publicity and Media Initiative)
  - Program 5.B (Shared Housing Matching Services)

## • Households with Extremely Low Incomes:

- The City developed several ADUs in the 5<sup>th</sup> Cycle planning period, many of which <u>have</u> <u>affordable rents that</u> are deed restricted. Understanding there is a continued need to produce housing that supports ELI households, the 6<sup>th</sup> Cycle includes the following programs:
  - Program 3.E (Affordable Housing Fund)
  - Program 3.F (Incentives for Rent-Restricted ADUs)
  - Program 4.L (Allow Parking Reductions for Multi-Family, Mixed-Use, and Affordable Projects)
  - Program 5.H (Housing for Extremely Low-Income Individuals and Households)
  - Program 5.I (Housing for Extremely Low-Income Families)
  - Program 5.K (Transitional and Supportive Housing for Extremely Low-Income Residents)

Lastly, in 2022, the City received an "A" letter grade from the Southern California News Group, who published a report card for California cities' efforts to implement their housing strategies for the 5th cycle housing element update (from 2015-2023). Most cities received a letter grade of "C" or "D". This recognition of the City's efforts highlights the existing effective strategies and the need for new housing strategies, particularly for housing affordable to households earning lower incomes (the City did receive a "C" sub-score for housing affordable to households earning very low incomes).

This Page Is Intentionally Left Blank

#### Table D-1: Existing Housing Element Programs Review

5th Cycle HEU Program Name and Number	Program Description	Objectives	Responsible Party; Timeline	Evaluation	Modify/Delete/ Continue
Goal 1: New Hou	ising Construction				
1.A Vacant Land Inventory	A vacant land inventory has been prepared as part of this Housing Element update (see Table 4-2). This inventory should be updated regularly, with an indication of the ownership, availability for sale, and status of any pending construction projects. Information about potential new parcels should be added, in the event that lot standards or subdivision regulations change.		City Planner; Annually	City has an inventory of vacant land in GIS. Given new development proposals the inventory needs to be updated. Inventory should also be updated to incorporate any zoning amendments as proposed as part of the 6th Cycle Housing Element.	Continue.
1.B Redevelopme nt of the former PG&E Site	This 15,375 square feet site was entitled for seven townhomes in September 2011 and received a building permit at the end of 2013. The seven units equate to a density of 20 units per acre, which is the maximum permitted by zoning. It is anticipated that the development will serve above moderate income households.	Support the redevelopment of the former PG&E site on Linda Avenue with housing developed at the maximum density permitted by zoning.	City Planner; Ongoing	Permit issued in 2015 to construct 7 new townhomes; construction completed in 2018. <b>Program is</b> complete.	Delete.
1.C Market-Rate Second Units	This Housing Element includes program recommendations for two types of second units. The first recommendation, listed here, relates to market rate second units. These units have no limit on the rent that may be charged and no restrictions on the income of the occupants. The second set of recommendations, listed under Goal 3, addresses rent-restricted second units. These units are subject to deed restrictions which limit the rent that may be charged and the income of the occupants. The rent- restricted units may only be occupied by qualifying low, very low, or extremely low income households.	the Development of	City Planner with direction from the City Council and the City Planning Commission; Ongoing	The City continues to promote market rate units as well as affordable units. The City maintains zoning regulations that allow second units (Accessory Dwelling Units).	<b>Modify</b> (see Section IV of HEU).

5th Cycle HEU Program Name and Number	Program Description	Objectives	Responsible Party; Timeline	Evaluation	Modify/Delete/ Continue
	Since 2005, the City of Piedmont allowed market-rate second units by right in all residential zones provided they meet certain criteria. Such units are permitted through "ministerial review," meaning they require no review by the Planning Commissioners or neighbors. As noted in Chapter 5, the criteria are: The unit must be less than 700 square feet				
	Structures on the property must comply with zoning standards for floor area ratio, height, lot coverage, and setbacks An off-street, covered, non-tandem parking space must be provided				
	outside of the required front setback The owner must live on the property				
	Prior to 2005, a conditional use permit (CUP) was required for second units. The removal of this requirement has increased the volume of applications and created important new housing opportunities. The City will continue to actively promote second unit construction in the coming years. To the extent the City budget will allow, this will include keeping second unit application fees at their current levels as a way to encourage second unit production.				
1.D Data on Second Unit Rents and Occupancy	Although the City maintains a list of all licensed second units, it does not regularly survey these properties to determine if they are being rented. Rental data is summarized on an annual basis based on business license taxes. Based on this data, it appears that some units are only rented on an intermittent basis, some are not rented at all, and some are rented without reporting the income to the City. In addition, some units are being occupied "rent free" by family members, house guests, and domestic employees. Better documentation of second unit rents and occupancies would serve the following purposes:	Use sources such as business tax records, reviews of locally advertised rentals, and direct surveys to track the rents being charged for local second units, and gather other relevant data on second unit occupancy and use.	City Planner, City Clerk; Bi-	Annual mailers are sent to rent- restricted units to track units being rented and the amount charged for rent. Rent- restricted units are being tracked in	<b>Modify</b> (see Section IV of HEU).
	A better understanding of market rents and the degree to which second units are meeting the needs of different income groups in the City			APRs.	

5th Cycle HEU Program Name and Number	Program Description	Objectives	Responsible Party; Timeline	Evaluation	Modify/Delete/ Continue
	Greater equity in tax collection (e.g., to make sure that all unit owners are paying the required business tax) Assurance that rent-restricted units are charging rents that meet HUD guidelines for the income groups served, as defined by the deed restriction An understanding of the extent to which second units are providing housing for different populations, such as elderly relatives, adult children, low income and very low income wage earners, and domestic employees Identification of unlawful use of second units and the need for code enforcement activities (for example, the use of a rent-restricted second unit as a home office or vacation rental) This program would produce a bi-annual report with data on median rents, number of units occupied (and vacant), characteristics of the households being served, and relevant conclusions about how registered second units are being used. It would not report data by address, but would focus instead on summary information. If feasible, the report could be supplemented with data provided from a survey of second unit owners.				
1.E Allowances for Housing in the Commercial Zone	The Piedmont Zoning Ordinance was amended in December 2013 (effective1/1/14) to allow multi-family housing in the Commercial zone when incorporated as a component of a mixed use project. Densities may be up to one unit per 2,000 square feet of lot area, or 21.78 units per acre. This amendment created an opportunity for second story residential additions above stores or offices on Grand Avenue and longer-term opportunities for mixed use projects in the event the City's two service stations or two retail businesses (Mulberry Market and Ace Hardware) are ever redeveloped. It also creates an opportunity to convert the six single family homes in Zone D to mixed use structures, potentially including new rental housing units. The parking requirements for multi-family housing in Zone D are the same as those applying elsewhere in the city, with one space required for small units (less than 700 SF) and two spaces required for larger units. The City would consider requests for parking variances on a case by case basis, depending on the conditions at each site, the availability of on-street parking, and opportunities for "shared parking" agreements with adjacent	Work with the owners of properties in Zone "D" to facilitate proposals for mixed use development, including new mixed use projects on underutilized commercial sites and the addition of residential units to existing commercial structures.	City Planner, with direction from the City Council and Planning Commission; Ongoing	In 2017, the City Council adopted Zoning Code amendments for the commercial zone on Grand Avenue and Highland Avenue. Changes clarified existing standards, removed conflicting standards, and relaxed lot coverage, parking, and other standards. City is in process of developing Multi-	<b>Modify</b> (see Section IV of HEU).

5th Cycle HEU Program Name and Number	Program Description	Objectives	Responsible Party; Timeline	Evaluation	Modify/Delete/ Continue
	commercial uses. As with second units, opportunities for parking exceptions could be considered for units with rent restrictions. As required by state law, density bonuses would be allowed for projects incorporating affordable units. The City has set a target of producing at least six multi-family or mixed use units by the close of the planning period (January 31, 2023).			family and mixed use design guidelines and testing feasibility of higher density development on underutilized commercial properties.	
1.F Facilitating Multi-Family Development	The City of Piedmont will continue to explore ways to encourage or incentivize multi-family development in Zoning Districts C and D. The City already provides rapid processing of development applications and has modified the development standards (i.e., reducing parking requirements for units less than 700 square feet and allowing greater hardscape coverage) in Zone C to facilitate affordable housing development. Provisions for fee reductions for multi-family projects that incorporate affordable units should continue to be explicitly provided in the Zoning Regulations. As noted in Program 2.E, the City intends to update the Residential Design Guidelines following adoption of the Housing Element. The update will include new guidelines for multi-family and mixed use development. As part of preparing these guidelines, the City will consult with local architects on the need for revisions to the zoning standards. Reductions to front yard setbacks and increases in lot coverage allowances will be considered. As noted in Program 1.E, the City has set a target of producing six multi family or mixed use units by the close of the planning period.	Continue to develop and implement incentives to facilitate multi-family development on land zoned for multi- family or commercial uses in Piedmont. The City will also implement recent CEQA exemptions for infill projects so that environmental review costs are reduced for multifamily development.	City Planner with direction from the City Council and the City Planning Commission; Ongoing (revisit multi- family standards in 2016)	No proposed multi- family projects in 2020. The City hopes to incorporate guidelines for multi- family and mixed- use projects when Design Guidelines are updated in 2021.	<b>Modify</b> (see Section IV of HEU).
Goal 2: Housing	Conservation				
2.A CDBG Funding	The Alameda Urban County CDBG program provides funds to assist lower income households with home repair and maintenance projects. A limited amount of funds are provided to local cities, with disbursal to qualifying lower income households. The City of Piedmont has participated in this program in the past and will continue to participate in the future. During the 2014 Housing Element update, it was observed that many Piedmont households are unaware of this program. If the City is successful in obtaining funds, a public information campaign should be initiated to solicit	Apply for Community Development Block Grant (CDBG) funds for housing maintenance and production on an annual basis, and establish a process for informing the public that such funds are available.	City Planner/ Finance Director; Ongoing	These grants are administered and advertised by Alameda County HCD. Prior CDBG- funded projects include the Dudley Avenue Sidewalk, the Japanese Teac	<b>Modify</b> (see Section IV of HEU).

5th Cycle HEU Program Name and Number	Program Description	Objectives	Responsible Party; Timeline	Evaluation	Modify/Delete/ Continue
	applications for grants/loans by Piedmont households, with an emphasis on extremely low income households. This should include feature stories in the local news media as well as announcements on the City's website. If sufficient funds are obtained to produce new affordable housing units, the City will work with non-profit developers to explore complementary measures to facilitate housing production, such as reduced permitting and environmental review costs. The City will also seek input from developers to research appropriate potential funding sources for affordable housing production. The City has set a target of assisting 10 households with home rehabilitation by the close of the planning period (January 31, 2023).	If and when such funds are received, a priority should be placed on their use to assist households with incomes less than 30 percent of area median income.		House Accessibility Project, the Exedra Plaza Accessibility Project, the Dracena Park Tot Lot and Restroom Project, the Linda Avenue Mid-block Crossing, and various pedestrian crossings.	
2.B Preservation of Small Homes	The City's existing supply of small homes is currently protected by: Floor area ratio and lot coverage requirements which limit the square footage and coverage of structures. Requirements to provide conforming off-street parking in the event that bedrooms are added (creating a disincentive to the expansion of two and three bedroom homes with one-car garages). Design Review Guidelines which strive to maintain the scale and mass of existing homes. All of these provisions should be retained. In addition, the City should continue to study measures that other cities are taking to retain smaller homes, and determine if any of these measures might be transferable to Piedmont. One concept to be explored is to include a category in the City's annual design awards program in which outstanding remodeling projects for small homes and second units are specifically acknowledged.	Maintain zoning and design review regulations that protect the existing supply of small (less than 1,800 square feet) homes in Piedmont. Explore other incentives to protect small homes, including design awards for exemplary small home improvement projects.	City Planner/City Administrator; Ongoing, with identification of other incentives to preserve small homes by 2017	The City continues to promote Municipal Code section 17.02.010.B which explicitly indicates its intent to preserve the supply of small homes of small (less than 1,800 square feet) homes in Piedmont. However, the City does not have explicit standards to ensure homes are allowed or encouraged. The City should modify its program to develop standards for small lot/infill projects to facilitate	<b>Modify</b> (see evaluation).

5th Cycle HEU Program Name and Number	Program Description	Objectives	Responsible Party; Timeline	Evaluation	Modify/Delete/ Continue
				small home projects.	
2.C Use of Original Materials and Construction Methods	The City's Design Review, Plan Checking, and Building Inspection processes currently allow the use of original materials and methods of construction when remodeling projects are proposed. These provisions can mean significant cost-savings for property owners, who might otherwise need to use more expensive materials. They also help support the City's Climate Action Plan objectives, including increased use of recycled building materials and fixtures. Additional measures could include the application of the State Historic Building Code to structures that qualify as "historic." This Code allows the relaxation of certain UBC standards (such as staircase width) in order to preserve historic buildings.	Maintain Planning and Building standards which allow the use of original materials and construction methods in home remodeling.	Building Official; Ongoing	Because of the California Green Building Code and City's Construction and Demolition regulations, property owners are incentivized to reuse or up-cycle materials in order to meet diversion requirements.	Continue.
2.D Condominium Conversions	The City's Subdivision Code includes a "no net loss" provision for apartment conversions. Section 19.63 (C) of the code states that any apartments converted to condominiums must be replaced in kind by an equivalent number of equivalently priced rental units. If the units currently rent for very low, low, or moderate income rents, the replacement units must remain rent restricted for at least 55 years. This requirement reduces the likelihood of condo conversions in the city and protects the multi-family rental housing supply.	Maintain the existing requirement that the removal of any multi- family rental apartment must be matched by the creation of a new rental apartment elsewhere in the city.	City Council; Ongoing	PMC Section 19.63(C) covers this.	Continue.
2.E Update of Design Guidelines	Piedmont's Residential Design Guidelines have not been comprehensively updated in 26 years. The document should be given a more contemporary look and should be reformatted to reflect current graphic design standards. The content also should be assessed, and changes should be made to make the Guidelines more relevant and descriptive where necessary. In addition to the drawings in the Guidelines, photos should be incorporated to illustrate desired outcomes and provide greater certainty to applicants. Consistent with the General Plan, a specific section of the Guidelines should address development of small (less than 5,000 square foot) lots. Also as noted in the General Plan, the scope of the City's Design Guidelines should be expanded to address mixed use and multi- family residential development. This could expedite the processing	Update the 1988 City of Piedmont Residential Design Guidelines, consistent with Action 28.E of the Piedmont General Plan. The update process should include public input, which should be facilitated by one or more Planning Commission study sessions.	City Planner, with direction from the City Council and the City Planning Commission; Complete by 2016	Guidelines were comprehensively updated in 2019. City is in the process up developing Multi- family and mixed- use standards.	Delete.

5th Cycle HEU Program Name and Number	Program Description	Objectives	Responsible Party; Timeline	Evaluation	Modify/Delete/ Continue
	of such development if future proposals are received, and would ensure that multi-family development is not evaluated using standards intended for single family homes. The process of updating the Design Guidelines should be transparent and inclusive. Piedmont residents should be encouraged to participate and share their thoughts about how requirements and procedures can be improved. One or more study sessions of the Planning Commission should be convened as the Guidelines are being updated. Among the specific proposals that could be considered by the Commission would be: Additional categories of exemptions from design review, especially for small rear yard projects that are not visible to neighbors or from the street. Changes to the notification requirements, and the extent to which comments from neighbors may change a project's design and materials. Clearer rules for decision making. Potential modifications to the fee schedule, to further discount certain types of projects or raise the fees for other types of projects. Potential changes to the mixed use standards in Chapter 17.				
Goal 3: Afforda	ble Housing Opportunities				
Second Unit Ordinance Assessment and Revisions	In 2004, the City of Piedmont undertook a year-long process to revise its Second Unit Ordinance. The process was guided by a Citizens Advisory Committee (CAC) and focused on ways to more effectively use second units to meet the City's affordable housing needs. In March 2005, the Municipal Code was revised to incorporate the CAC recommendations. As noted earlier in this Housing Element, the new Code created a new incentive-driven category of "rent-restricted" second units which may only be occupied by low or very low income households. As recommended by the 2011 Housing Element, an assessment of the second unit regulations was completed in 2011-2012. This led to additional changes to the second unit regulations, as documented in Chapters 2 and 5 of this Housing Element. Periodic assessments of the regulations are recommended to ensure that they are achieving their desired purpose and producing the number of units needed to	on the incentives that are	City Planner/Cons ultant, City Council; 2017	The Second Unit Ordinance was amended and re- written as a new Accessory Dwelling Unit (ADU) Ordinance in 2017 and again in 2019- 2020. The ADU Ordinance is consistent with State law. The City is also in the process of developing	Delete.

5th Cycle HEU Program Name and Number	Program Description	Objectives	Responsible Party; Timeline	Evaluation	Modify/Delete/ Continue
	meet the RHNA, and to identify corrective measures in the event the targets are not being met. Future changes could include: Elimination of the variance requirement for the primary dwelling unit when a rent-restricted unit is provided without parking and conforming parking for the primary unit also does not exist. The current regulations allow the rent-restricted second unit to be approved with a parking exception (a simpler process than a variance), but still require a parking variance for the primary unit. Section 17.40.6(e) of the Municipal Code should be amended to eliminate the variance requirement for the primary unit in such instances. Additional tools to incentivize the use of existing legal second units as rentals, including graduated business tax rates. For example, a three tiered rate structure could be considered which includes higher tax rates when entire single family homes are rented out, more moderate rates for second units, and very low rates (or waivers) for rent-restricted second units. Additional tools to encourage the conversion of "unintended" second units to active rental units. "Unintended" units are not considered legal second units, but have the physical characteristics to be easily converted. These spaces are particularly well suited for rent restricted units because the capital cost to create them is minimal. One possible incentive would be reductions of planning and building fees if the units are rent-restricted. Additional steps to "match" rent-restricted second units with local employees, particularly low and very low income City and School District employees. A zoning provision that would allow a second unit within an existing residence to be moved to a different location within the residence without obtaining a new second unit permit. This could be an incentive to retain existing second units in properties that are being remodeled. The addition of a standard section in every staff report for a second unit permit indicating the City's progress toward meeting its Regional Housing			incentives for ADUs and draft ADU plans, which may include amendments to the ADU ordinance.	

5th Cycle HEU Program Name and Number	Program Description	Objectives	Responsible Party; Timeline	Evaluation	Modify/Delete/ Continue
	be regularly reminded that the City has adopted quantified target sand is continually working to achieve those targets through the approval of rent-restricted and market rate second units. Lengthening Administrative Extensions. Administrative extensions of Planning Commission approvals of rent-restricted second units are currently available if the applicant does not pull a building permit in the first year. The current allowance is for a six month extension, subject to a fee equal to half the initial fee paid by the applicant. The City should extend the administrative extension for rent-restricted units to one year, and should consider allowing the initial approval to remain valid for 18 months rather than 12 months. Fee waivers for administrative extensions for rent-restricted units also should be considered. Additional incentives for new homes to include second units, including a waiver of second unit fees and reduced building permit fees for new homes that agree to include a rent-restricted unit.				
3.B Affordable Second Unit Public Information Campaign	This program would use a variety of media to inform the community about Piedmont's second unit program. This would include a dedicated page on the City's website informing residents of what second units are and why they are an essential part of the City's housing stock. The website could describe the different types of second units in the City, the regulations that govern them, and the application process. Additionally, the City would continue to use FAQs, brochures, and other print media to explain the steps for applying for an second unit, with special attention given to the homeowner benefits of applying for a rent-restricted unit. The City's local access cable station (KCOM) should also be used to convey this information. Further positive news coverage about second units could be generated through press releases and articles in the Piedmonter and Piedmont Post. This should include human interest stories about second unit owners and tenants in the City. Second unit occupants should be contacted by the City and invited to tell their stories to local reporters in a way that illustrates the "real world" benefits of having second units in the community. In addition, the City should establish a category in its annual design awards for outstanding second units. The City should also seek input from	Initiate a public information and education campaign about second units, including definitions, regulations for their use, opportunities for their construction, and the various incentives offered by the City to create rent- restricted units. The campaign should add a "human interest dimension by focusing on the stories of actual second unit owners and tenants in Piedmont.	City Planner/Cons ultant; 2015	The City continues to provide information on accessory dwelling units (previously called second unit permits) to the public. Information about accessory dwelling units, including a FAQ section has been added to the City Website. As described above, the City has adopted an ADU ordinance consistent with State law.	Continue/ modify second unit language to "accessory dwelling units".

5th Cycle HEU Program Name and Number	Program Description	Objectives	Responsible Party; Timeline	Evaluation	Modify/Delete/ Continue
	applicants who considered adding an second unit, but ultimately decided not to—and applicants who received approval for a unit but then opted not to rent it. Their perspectives would be informative and could lead to changes in the program which would encourage more households to participate. An important part of the City's outreach strategy should be to target				
	owners of "unintended" second units, including single family homes that have been reported by Alameda County as having two on-site units despite City records indicating a single family home. The City already has a roster of such units (by address) and should contact owners with a letter informing them of the opportunity to apply for a market rate or rent-restricted rental unit. Efforts should also be made to contact the owners of suspected illegal second units, with a focus on legalizing these units as new rent-restricted units.				
3.C Monitoring Affordable Second Unit Opportunities	As noted in Table 2.1 of the Housing Element, the City maintains an address data base of second units, noting the year they were created, the way they were permitted, and comments on their current status. The data base provides a mechanism for monitoring second unit development opportunities, and the supply and status of legal and illegal second units. As noted in Program 1.D, the City is currently monitoring data on second unit rents, providing an additional source of information on this component of the housing supply. Program 3.A describes the City's intent to pursue additional development opportunities in "unintended" second units. These are spaces that are not used for habitation as separate living quarters, but have the potential for conversion to second units based on their physical characteristics. Examples include pool houses with indoor cooking facilities; basements with kitchens, bathrooms, and separate entrances; and finished rooms over garages. There were 134 unintended second units counted in the city in 2014. As noted in Program 3.B, the City intends to remind owners of these units of the opportunity to apply for legal second unit status. The City has set a target of converting at least five unintended second units are included in the totals shown in Table 7-1 and could include both market rate and rent-restricted units.	Monitor the supply of unintended second units, illegal or suspected second units, and vacant second units. A confidential data base listing the addresses of such units shall be maintained for administrative purposes. Recognize the potential for such properties to help meet the City's affordable housing needs, and take proactive steps to realize this potential in the coming years	City Planner, City Clerk, Building Official; Ongoing	The City implements this program on an on- going basis, and continues to review all planning and building proposals to determine the presence of "unintended" units on Piedmont properties. Staff talks to property owners about registering these as accessory dwelling units, so that they are rentable, rather than keeping them as only personal or guest quarters.	Continue/ modify language to "Monitoring Accessory Dwelling Units Missed Opportunities"

5th Cycle HEU Program Name and Number	Program Description	Objectives	Responsible Party; Timeline	Evaluation	Modify/Delete/ Continue
	The address data base of "suspected" second units is an important resource. The potentially illegal status of such units provides leverage to convert them into rent-restricted units. The City will work with the owners of such units into convert them into legal apartments, on the condition that they either provide conforming parking or be rent-restricted to a low or very low income household. The latter option provides a "win-win" for all parties, since it provides the owner with a legal second unit and legitimate source of rental income, the City with an affordable unit, and a low income tenant with a secure place to live. As noted in Program 1.D, the City also collects annual business license taxes (generally around \$200 annually) from second unit rentals. The owners of many legal units are not paying these taxes, suggesting that the units are vacant or are being used for guest quarters, family members, home offices, etc. These legal units are a housing resource for the City, and steps should be taken to incentivize their use as rental apartments. Even though they are not rent-restricted, such units are affordable to most moderate income and some low income households. Finally, it is acknowledged that the City's data base of "unintended units" represents only a portion of the potential for second units in the city. There are many other homes in Piedmont that contain physical features conducive to second unit creation. This includes homes on down sloping lots with built out lower levels. The City will make an ongoing effort to expand its database of such spaces in the future as planning and building permit applications are received and as plans are reviewed. Part of the plan checking process should include an evaluation of whether the property contains an unintended second unit (i.e., does it have two kitchens? is there habitable space over the garage or in the basement or attic?) Properties should be added to the unintended unit data base over time, so that when the City dees periodic mailings on second unit o				

5th Cycle HEU Program Name and Number	Program Description	Objectives	Responsible Party; Timeline	Evaluation	Modify/Delete/ Continue
3.D Monitoring Additional Second Unit Development Opportunities	lots in Zone A that are larger than 20,000 square feet. These lots are more likely to have space for a new second unit, as well as room to meet the off-street parking requirements for market-rate units. As development applications for new homes or major home	Monitor potential opportunities for second units within new homes and on existing homes located on larger lots that are conducive to second unit creation.	City Planner; Ongoing	On-going, the City promotes the creation of accessory dwelling units at the counter when we recognize an opportunity. Piedmont's floor area limits for new residences are relaxed when the construction of a new residence includes a new accessory dwelling unit or when required by state law. Also, per SB 9, under certain circumstances, residents will be able to apply for a second unit ministerially, as well as ministerial lot splits.	Modify second unit language to "accessory dwelling units".
3.E Incentives for Renewal of Expiring Rent Restrictions	applications. The first rent-restricted unit will reach the end of its affordability term in 2018. By the end of 2017, the City will develop a strategy for conserving these units and reducing potential impacts	Develop incentives for the owners of rent- restricted second units to renew the affordability restrictions for their units upon expiration of the 10-year deed restriction.	City Planner; 2017	The City has had success in producing affordable units through deed restricted ADUs, discuss cost benefit of funding continuation of units.	<b>Modify (</b> see Section IV of HEU).

5th Cycle HEU Program Name and Number	Program Description	Objectives	Responsible Party; Timeline	Evaluation	Modify/Delete/ Continue
	a low income tenant. Local funding sources also could be considered, depending on fiscal impacts. One possible funding source could be an increase in the rental tax on single family homes.				
Goal 4: Elimina	ation of Housing Constraints				
4.A Media Strategy	Several pamphlets and printed handouts have been prepared to explain Piedmont's design review, planning, and permitting requirements. Overtime, the City has improved and updated these materials to make them more readable and incorporate contemporary graphic design conventions. The City's website also continues to expand and improve. During the last 15 years, the website has become a more important information resource and has overtaken printed pamphlets as the preferred means of obtaining information by most customers. Many application materials are now downloadable from the web. Continued efforts should be made to improve the content and usability of information on the "Planning" homepage, and to use the web to assist residents and reduce permitting delays. New tools such as YouTube video tutorials could be considered to inform applicants of permitting procedures and requirements.	Prepare printed brochures and web- based materials which inform residents about the planning and building processes in Piedmont.	City Planner/Cons ultant; Ongoing	City regularly updates and improves its paper handouts and website to describe current requirements and respond to "FAQs".	<b>Modify</b> (see Section IV of HEU).

5th Cycle HEU Program Name and Number	Program Description	Objectives	Responsible Party; Timeline	Evaluation	Modify/Delete/ Continue
4.B Home Improvement Seminars	In the past, the City Planning Commission has held special sessions on topics such as window replacement and upper story additions. Additional Planning Commission special sessions on bay- friendly landscaping, solar panel installation, energy conservation, and other home improvements would be helpful and could ultimately make home maintenance and improvement projects more affordable for Piedmont households. Such seminars should be aired on KCOM (local access cable) to reach as broad an audience as possible. The City has set a target of providing at least two seminars during the planning period.	Conduct city-sponsored meetings, programs, and seminars which inform residents on home improvement and maintenance practices in Piedmont.	City Planner; Ongoing	In 2020, the City launched a web page dedicated to housing programs in the City of Piedmont. This approach was chosen due to COVID-19 precautions and as a way to distribute information about fair housing in Piedmont.	Modify to encourage more frequent check ins/meetings.
4.C Building Code Updates and Ongoing Enforcement	This is an ongoing program. The City should amend Chapter 5 of the City Code (the Building Code) as updates to the California Building Code of Regulations are published. Amendments reflecting local concerns may be made as needed. Particular attention should be given to standards which would encourage creation of second units in the City. There may be instances where exceptions to the Code could be considered (for instance, lower ceiling heights) to make it easier for property owners to convert unintended units into rental properties. The current second unit regulations provide such flexibility as an incentive to create rent-restricted units.	Continue to implement the California Building Code of regulations, as locally amended. Update or amend the codes as state requirements change, and as conditions in Piedmont warrant.	Building Official; Ongoing	This action is implemented on an ongoing basis and continues to be relevant.	<b>Modify</b> (see Section IV of HEU).
4.D Fee Review	Fees should be reviewed annually to ensure that they cover operating costs only. Planning and building fees should not be used to subsidize other City departments and services. The City should continue efforts to use a "sliding scale" for planning and building fees based on project value to reduce the cost burden on applicants for minor home improvements. Fees should also be structured to provide incentives for rent-restricted second units and other projects which provide opportunities for lower income households.	Review all planning and building fees to be sure that they cover required costs but are not more than is necessary to provide the required City services.	Finance Director/City Planner; Ongoing	Planning Department fees are addressed, increased, and go into effect on July 1 <sup>st</sup> annually.	<b>Modify</b> (see Section IV of HEU).

5th Cycle HEU Program Name and Number	Program Description	Objectives	Responsible Party; Timeline	Evaluation	Modify/Delete/ Continue
4.E Temporary Staff Additions	As a small city, Piedmont is susceptible to fluctuations in the volume of planning and building applications. With only one building inspector, one plan checker, and a small planning staff, processing of all applications at the same speed throughout the year can be a challenge. Vacation schedules, staff absences, and staff turnover add to this challenge. Because the City is committed to customer service in its Planning and Building functions, contract staff may be hired to provide building inspection, plan checking, and planning services during peak periods or prolonged staff absences. This will continue in the future.	Add contract staff as needed to ensure prompt processing of all applications.	Public Work Director; Ongoing	This action is implemented on an ongoing basis and continues to be relevant.	Continue.
4.F Capital Improvement Plan Updates	The CIP update provides assurance that City-maintained facilities such as streets, sidewalks, and storm drains are kept in excellent condition, thereby avoiding deferred maintenance expenses for Piedmont residents. The City has created a CIP Committee to provide citizen input in this process. At least once a year, the CIP Committee should be briefed on the Piedmont General Plan and the requirement that CIP decisions be consistent with Plan policies and priorities. Funding for the maintenance and replacement of City facilities also occurs through the Facilities Maintenance Fund. The Fund was established per City Council directive in FY 2007-08. It identifies annual maintenance needs for all buildings owned by the City as well as parks and recreational facilities.	Annually update the Capital Improvements Plan (CIP) and Facilities Maintenance Fund to ensure that municipal systems are kept in good condition.	Public Works Director; Ongoing	The City has a CIP committee that advises on priority projects.	Continue.
4.G Monitoring the Effects of the City Charter	will prepare annual reports to the Council evaluating housing and building permitting trends and the effects of the Charter as described above. These reports will specifically evaluate the Charter for impacts on multi-family housing production and costs based on various criteria such as: the failure of a citywide ballot measure associated with a proposed Zoning Map change to multi-family housing. a multi-family development proposal which has been endorsed or	Piedmont's rent- restricted second unit program has been successful in accommodating and achieving the City's share of the regional housing need, including producing housing for very low income households. However, the Charter requires a		While the CityThe City has clarified that the City Charter does not act as a constraint and has updated the zoning code to allow multi-family housing in the commercial zone (now mixed-use zone), the	<b>Modify</b> (see Section IV of HEU).

5th Cycle HEU Program Name and Number	Program Description	Objectives	Responsible Party; Timeline	Evaluation	Modify/Delete/ Continue
	proceed because a citywide ballot measure to change the zoning would be required. conclusions of research done by a third party finding that the City Charter constrains the ability to do multi-family housing. lack of multi-family development proposals. input from the development community, including non-profits, property owners, stakeholders and advocates on behalf of lower income households such as the Non-Profit Housing Association of Northern California (NPH), EBHO and the League of Women Voters. Based on the outcomes of the evaluation, the City will implement program and zoning changes within 12 months including, if necessary, a Charter amendment or other appropriate remedies not requiring voter approval. These remedies could include streamlining multifamily permit procedures and identifying and designating, additional sites for multifamily development within 12 months.	citywide vote for zoning map changes, which constrains the development of a variety of housing types, particularly high-density multi-family housing. To address this constraint, the City has allowed multi-family density housing in the commercial zone and created new incentives for multi-family uses. This Program supplements these two programs by monitoring and annually evaluating and reporting on the effects of the City Charter on: (a) the cost and supply of housing, particularly multifamily housing and (b) the effectiveness of City strategies to mitigate related impacts. Based on the outcome of the evaluation, the City will adopt strategies to address and mitigate identified constraints.		geographic limits to where these zones are applied constrains opportunities for new housing. Housing Element includes a rezoning program) and to modify development standards. The City will modify the program to inform the public of the charter requirements and add a new program to make further clarifying revisions to the Municipal Code.	

5th Cycle HEU Program Name and Number	Program Description	Objectives	Responsible Party; Timeline	Evaluation	Modify/Delete/ Continue
4.H Health and Safety Code 17021.5 Compliance	The California Legislature has established that cities must allow the development of employee housing commensurate with local needs. State Health and Safety Code (Section 17021.5) requires that cities treat employee housing for six or fewer employees as single family residential uses. Employee housing may not be defined as "a boarding house, rooming house, hotel, (or) dormitory." This action would amend Piedmont's Municipal Code to ensure compliance with this statute.	Amend the Municipal Code to ensure compliance with the employee housing provisions of California Health and Safety Code 17021.5.	City Planner; 2016	Not complete. Amend the Municipal Code to ensure compliance with the employee housing provisions of California Health and Safety Code 17021.5.	<b>Modify</b> (see Section IV of HEU).
Goal 5: Specia	Needs Populations	I			
5.A Shared Housing Publicity and Media Initiative	In 2012, the City adopted Municipal Code amendments that clarified the rules for renting rooms in Piedmont homes. There had previously been a lack of clarity between the rules for "rooming or boarding houses," which were prohibited, and "rented rooms," which were neither expressly allowed nor prohibited by Code. The new rules allow a householder to rent out multiple rooms, as long as they are covered by a single lease. Thus, a senior homeowner (or any homeowner) may rent part of their house to a low income family, a single parent with child, or another household comprised of multiple persons (as well as to a single person). Renting of rooms is subject to a business license tax. As of 2012, only nine Piedmont homeowners were reporting rental income from rented rooms, suggesting the practice is limited and potentially not widely known. A public information campaign, including web-based information and news articles, is recommended to encourage additional room rentals during the planning period. The target audience for such a campaign would be persons living alone in large single family homes—as of 2010, 16% of the City's households consisted of one person only. Roughly 315 households in the City consist of seniors living alone. Home sharing can enable a live-in caregiver, or simply provide for added security and assistance for a senior householder. It also provides potential affordable housing opportunities for very low and extremely income households.	Increase awareness of	Administrator; 2016	The City continues to inform residents of the regulations for renting rooms. Specifically, Piedmont Municipal Code Section 17.40.020 authorizes homeowners to rent a room or multiple rooms to one tenant. While the code allows this, there are no handouts or FAQs available to this effect.	<b>Modify</b> (see Section IV of HEU).

5th Cycle HEU Program Name and Number	Program Description	Objectives	Responsible Party; Timeline	Evaluation	Modify/Delete/ Continue
5.B Shared Housing Matching Services	homeowners who have available space. Shared housing programs can also provide a resource for extremely low income households, including families as well as seniors. The ECHO program includes counseling on shared living, supportive services, and informational and referral, as well as educational workshops on home sharing. Any shared housing program in	Consider participating in ECHO Housing's shared housing program as a way to improve housing opportunities for lower income seniors and extremely low income households.		The City refers residents to ECHO's services when requested or the opportunity is brought to our attention.	<b>Modify</b> (see Section IV of HEU).
5.C Allowances for Temporary Home Improvements	section 17.20.5(a)(VII) of the Pledmont Code creates exemptions for temporary home improvements such as wheelchair ramps. Other exemptions could be explored in the future. For example, the City could permit the addition of a first floor bathroom or bedroom without conforming parking—or the addition of a temporary second unit for a nurse or live-in aide. The construction might be permitted with the condition it be removed (or approved with a variance or CLIP) when the occupancy of the home changes.	Allow Planning and Building Code exceptions for certain temporary home improvements which help Piedmont seniors remain in their homes as their physical capabilities change.	City Planner;	Program is Complete. City Code Division 17.76 allows for reasonable accommodation to provide individuals with disabilities accommodation in regulations and procedures.	Delete.

5th Cycle HEU Program Name and Number	Program Description	Objectives	Responsible Party; Timeline	Evaluation	Modify/Delete/ Continue
5.D Assistance to Nonprofit Developers	There are several nonprofit entities in the East Bay who are actively engaged in developing housing for low and moderate income households. These builders make an important contribution to the region's housing market and have been the largest producers of affordable housing units in the area during the past decade. Although there are very few vacant or redevelopable sites in Piedmont, the City is committed to working collaboratively with the nonprofit sector in the event a viable development proposal is made. The City could also be a potential partner in the event such housing is proposed in a nearby community. Program 5.D will be implemented on an on-going basis. As development opportunities arise, the City will provide technical assistance to nonprofits in the completion and/or co-sponsoring of applications for state and federal housing funds and other grants. The City will also work with nonprofit applicants to identify and proactively address issues of concern in the community, such as traffic, parking, and design compatibility. Finally, the City will consider regulatory concessions, incentives, and other methods which reduce project costs and make the project more viable.	Provide assistance to non-profit entities interested in developing housing for low and moderate income Piedmont residents, including the elderly and others with special needs.	and City Planner;	The City has begun assisting Habitat for Humanity in their plans to provide services to low-income residents.	<b>Modify.</b> Modify the program to have biannual check ins and/or dedication to help pursue grant funding.
5.E Accommodati ons for Disabled Persons	The City will work with local advocates and service providers (such as the Center for Independent Living) to provide an explanation of the process to retrofit a home to meet the needs of persons with disabilities, including developmental disabilities. Links to the websites of key service providers and advocacy organizations should be provided on the City's website. Printed information (such as brochures or FAQ handouts) produced by these organizations should be available at City Hall. This information should identify the range of features that might be incorporated in a barrier-free home, and the steps an applicant would need to take to add these features to a residence.	Provide access to printed and web- based information which describe the procedures for making a Piedmont home "barrier free"	City Planner; 2015	The City has not yet had any requests for this information but is willing to provide resources when needed	<b>Modify.</b> Modify the program to have information available on an "as requested" basis.

5th Cycle HEU Program Name and Number	Program Description	Objectives	Responsible Party; Timeline	Evaluation	Modify/Delete/ Continue
5.F Housing Support for Families in Crisis	Despite the absence of a visible homeless population in Piedmont, the City is located in an urban area where homelessness is a serious issue. Piedmont currently provides financial assistance to Alameda County to fund countywide programs which meet the needs of homeless persons and persons at risk of becoming homeless. The beneficiaries of these programs may include Piedmont residents as well as those in other cities. On an ongoing basis, the City will stay apprised of homelessness issues, work with homeless service providers, and offer referrals for any Piedmont resident faced with the risk of homelessness.	Support public and non- profit agencies in Alameda County which provide food and shelter for families in crisis.	City Administrator/ City Council; Ongoing	Piedmont continues to provide financial assistance to Alameda County to fund countywide programs. The City stays apprised of homelessness issues, works with homeless service providers, and will offer referrals for any Piedmont resident faced with the risk of homelessness.	<b>Modify</b> (see Section IV of HEU).
5.G EveryOne Home	In October 2009 the City of Piedmont joined 13 other cities in committing to work with Alameda County to alleviate homelessness. The Countywide Plan has been prepared in response to federal requirements that mandate the development of subregional plans to end homelessness. It recognizes the regional nature of the problem and the need for regional solutions. The Plan was designed to end chronic homelessness and provide more secure and permanent housing for low-income people with mental illness, HIV/AIDS, and other disabilities or high risk of homelessness. It includes a 10-year action plan, within a broader 15-year implementation plan. Participating in EveryOne Home is an important part of Piedmont's efforts to meet the housing needs of extremely low income households, as required by state law. Endorsement of the Plan by the City establishes general agreement with its strategies and provides a guide to address homelessness in a way that is consistent with other communities in Alameda County. It also represents a funding commitment by the City to countywide homeless services.	Participate in the Alameda County EveryOne Home Program, a Countywide planning effort to increase housing opportunities for extremely low income and disabled persons and strengthen the services the County provides to the homeless		A count of sheltered and un- sheltered homelessness individuals was conducted in January 2017. Piedmont City planning staff participated in the survey of un- sheltered homeless individuals. The City of Piedmont contributes a pro- rata share of the funds used for operation and administration of the program.	<b>Modify</b> (see Section IV of HEU).

5th Cycle HEU Program Name and Number	Program Description	Objectives	Responsible Party; Timeline	Evaluation	Modify/Delete/ Continue
5.H Faith Community Participation	Piedmont's churches and synagogue are potential partners in efforts to address the housing needs of extremely low income residents in Piedmont and nearby cities. Additional efforts should be made to coordinate local housing programs with the faith community. The City should continue to work with its congregations to promote charitable contributions and develop proactive solutions to avoid homelessness and help those at risk of becoming homeless. This includes not only housing-related programs, but those which help extremely low income persons with other needs, such as food, medical assistance, and access to supportive services.	Work with the local faith community to serve residents in need within Piedmont and the greater East Bay, and to identify potential partners for meeting local extremely low income housing needs.	City Council; Ongoing	Implemented on an on-going basis. Local houses of worship continue to provide volunteer- run services (food drives, etc.) for lower income persons.	<b>Modify</b> (see Section IV of HEU).
5.I Second Units for Extremely Low Income Households	providing multi-family developments with units set aside for extremely low income households, and facilitating supportive and transitional housing. In smaller communities, provisions for shelters and supportive and transitional housing are required by state law, but additional steps must still be taken to meet the diverse housing needs of extremely low income residents. Based on data from the 2010 Census, 81 percent of Piedmont's households with incomes of \$35,000 or less are headed by seniors (78 of 96 households). Programs 2.A, 5.A, and 5.B focus on these	Maintain an inventory of second units that are available at rents that are affordable to extremely low income households. Explore ways to expand this inventory and encourage the development of additional extremely low income second units through the City's affordable second unit program and other means.	City Planner, City Clerk; Ongoing	The City's Accessory Dwelling Unit (ADU) ordinance is consistent with state laws that took effect in 2017- 2019. The City will need to address new incentives in 2021. This is more difficult with changes to Government Code Section 65852.2 as a result of AB2299 and SB1069. The City can no longer use exceptions to the parking requirements for accessory dwelling units as incentives for rent restrictions. The City continues to use exceptions	<b>Modify.</b> The City will consider other incentives to encourage the development of ADUs for extremely low income households.

5th Cycle HEU Program Name and Number	Program Description	Objectives	Responsible Party; Timeline	Evaluation	Modify/Delete/ Continue
	number of the city's second units appear to be occupied by extremely low income households who live rent-free in second units in exchange for assistance with home repair and other household chores. Such units are an important resource for extremely low income households and should be sustained. In the future, the City will explore options to increase the inventory of extremely low income housing. This is already being done through allowances for such units to be created without off-street parking if they are 300 square feet or less. It could also be done through a waiver of the business license tax, fee reductions or other incentives so that some of the very low income units produced through the affordable second unit program are suitable for extremely low income households, including seniors and persons with disabilities. Other programs in this Housing Element, including the monitoring of second unit rents (see Program 1.D), will enable the City to gauge the extent to which second units are already serving extremely low income households.			to the floor area limits for ADUs as an incentive for rent restrictions (affordable to households earning low and very low incomes).	
5.J Housing for Extremely Low Income Families	Piedmont presently allows second units to be as large as 1,000 square feet if the units are rent restricted to very low income households, including extremely low income households. The allowance for larger units if the unit is rented to a very low income household provides a strong incentive that benefits extremely low income families. A unit of this size would typically be associated with a two-bedroom apartment or carriage house, which could accommodate a three or four person extremely low income family. The City will pursue additional incentives to encourage the inclusion of units that are affordable to extremely low income households in new multi-family development. These incentives could include allowances for higher lot coverage and floor area ratios in Zone C for buildings that dedicate one or more units for extremely low income families.	Develop incentives to meet the needs of Piedmont's extremely low income households potentially including modified development standards for new multi- family buildings that include units for extremely low income families	City Planner, Building Official; 2016	The City currently does not have clear incentives for extremely low income units. The City will consider incentives (like reduced parking).	<b>Modify.</b> Modify the program to outline suggested incentives.

5th Cycle HEU Program Name and Number	Program Description	Objectives	Responsible Party; Timeline	Evaluation	Modify/Delete/ Continue
5.K Developmenta Ily Disabled Residents	Developmentally disabled residents include those with cerebral palsy, autism, epilepsy, and other conditions that typically appear before an individual reaches 18. Supportive housing is often required for such individuals to lead independent lives upon adulthood. As required by state law, the City will continue to work with social service providers to explore opportunities for such housing within Piedmont. The City will also maintain communication with the Regional Center of the East Bay to identify service needs within the City and to identify available resources for local residents. The City participates in this program on an ongoing nature.	residents and ensure	City Planner, Building Official; Ongoing	City participates in an ongoing nature.	<b>Modify</b> (see Section IV of HEU).
Goal 6: Sustain	ability and Energy				
6.A Title 24	The City will continue to require compliance with the Title 24 energy efficiency standards established by the California Energy Commission. Adhering to these standards can reduce energy costs in new construction by as much as 50 %.	Continue to enforce Title 24 requirements for energy conservation.	Plan Checker (Public Works); Ongoing	Compliance with Title 24 is standard practice in the City	Continue/Modi fy. This program now acknowledges Reach codes.

5th Cycle HEU Program Name and Number	Program Description	Objectives	Responsible Party; Timeline	Evaluation	Modify/Delete/ Continue
Green Housing	tools such as the "Build it Green" checklist to encourage greener housing construction. The City will also monitor proposed changes to the building code at the state level and amend its ordinances accordingly.	Explore ways to encourage and incentivize greener residential construction. California and PACE programs.	Building Official/City Planner; Ongoing	The City recently adopted REACH Codes to encourage sustainable design and retrofits. The City follows the California Green Building Code. Building Permits for residential solar energy systems are expedited with a flat fee. City participates in Energy Upgrade California and PACE programs.	Continue.
6.C Renewable Energy Funding Assistance	(CSCDA) and the California FIRST Program. More recently, the City has been participating in Energy Upgrade California, a statewide program that provides financial assistance for homeowners for select energy-saving home improvements. The program includes energy assessments and physical improvements that reduce energy loss and improve energy efficiency. It encompasses rebates and incentives, income-qualified assistance	Participate in Energy Upgrade California or equivalent programs which assist homeowners with renewable energy and energy efficiency improvements on their property.	City Planner; Ongoing	City continues to participate in Energy Upgrade California, Bay Area SunShares and PACE programs. Building Permits for residential solar energy systems are expedited with a flat fee.	Continue.

5th Cycle HEU Program Name and Number	Program Description	Objectives	Responsible Party; Timeline	Evaluation	Modify/Delete/ Continue
6.D Financial Assistance	These programs include: Energy audits, which may be provided by PG&E or private vendors. Rebates (sponsored by non-City entities) for the use of energy efficient appliances, and for the recycling of less efficient appliances. The federal Low Income Home Energy Assistance program (LIHEAP), which offers qualifying low income households financial assistance to offset energy costs (through weatherization or assistance in paying energy bills). "REACH" (Relief for Energy Assistance through Community Help), which is a PG&E program administered by the Salvation Army that provides energy assistance to low-income customers in the form of onetime payments for energy costs. CARE (California Alternate Rates for Energy) and FERA (Family Electric Rate Assistance), both programs which provide rate discounts for lower income households. A Medical Baseline Allowance for persons with high medically related electric bills. Information on these programs should be kept at the Planning and Building counter for interested residents, and should be accessible via links on the City's website.	Promote the use of programs which reduce residential energy costs.	Building Official/City Planner; Ongoing	City promotes REACH Codes and energy reduction programs as a part of the Climate Action Plan. Building Permits for residential solar energy systems are expedited with a flat fee. City participates in Energy Upgrade California and PACE programs.	Continue.
Goal 7: Equal	Goal 7: Equal Access to Housing				
7.A Public Information	This is an ongoing program that will be continued in the future. Pamphlets on fair housing laws and procedures are kept at the Planning and Building Counter. Materials should be provided in English, Spanish and Chinese to ensure that those in need are made aware of their fair housing rights. This information, including links to ECHO housing's website, should also be posted on the City's website. In 2020, the City updated its website and created a fair housing programs webpage with information for residents.	Provide printed information on fair housing laws at city Hall and web based information on the City's website.	City Clerk; Ongoing	On-going program. In 2020, the City updated its website and created a fair housing programs webpage with information for residents.	Continue.
7.B Fair Housing Referrals	The City presently refers discrimination complaints to the ECHO Housing, a Countywide non-profit agency. If mediation fails and enforcement is necessary, tenants may be referred to the State	Continue the City's referral arrangement with ECHO Housing on fair	City Clerk/City	On-going program.	Continue.

5th Cycle HEU Program Name and Number	Program Description	Objectives	Responsible Party; Timeline	Evaluation	Modify/Delete/ Continue
	on the complaint.	housing issues and discrimination complaints.	Planner; Ongoing		

# **Appendix E: Meeting Summaries**

# Contents

## Appendix E: Meeting Summaries

- Section E.1 Focus Group Meeting Summary
- Section E.2 Joint PC/HAC Meeting Summary
- Section E.3 Workshop #1 Summary
- Section E.4 Workshop #2 Summary
- Section E.5 HAC #2 Summary
- Section E.6 Park Commission Summary
- Section E.7 Planning Commission #1 Summary
- Section E.8 Recreation Commission Summary
- Section E.9 Town Hall Meeting Summary
- Section E.10 City Council #1 Summary
- Section E.11 City Council #2 Summary
- Section E.12 Planning Commission #2 Summary
- Section E.13 Outreach Materials

This page is intentionally blank

# Section E.1 6<sup>th</sup> Cycle Housing Element Update

**City of Piedmont** 

# Focus Group Meeting Summary

## Overview

The Lisa Wise Consulting, Inc. (LWC) with its Consultant Team, including Plan to Place, conducted five stakeholder focus group meetings as the kick-off of a comprehensive public engagement process for the 6th Cycle Housing Element Update. The 60-minute meetings were held over 3 days via Zoom, on Monday, July 19<sup>th</sup>, Thursday, July 22<sup>nd</sup>, and Friday, July 23<sup>rd</sup>. The Consultant Team met with representatives of local businesses, civic institutions, property owners, business owners/operators, housing advocacy and special interest groups, developers, residents, realtors, civic leaders, and former and current elected and appointed officials. The objectives of the meetings were threefold: 1) provide the community with an overview of the process and purpose of the Housing Element Update; 2) solicit feedback on housing related issues, constraints, and opportunities; and to 3) inform future policy and program recommendations.

LWC began the meetings with a PowerPoint-supported presentation on the purpose, mandates, and components of the Housing Element and the update process, followed by a facilitated discussion on questions about fair housing, how to engage a range of demographics and special needs groups, housing development opportunities and constraints, impacts on local businesses and organizations, and housing policy and program recommendations to consider. Participants were encouraged to respond using their microphones, and the chat function was also available to capture written input. The meetings were held without City staff present, to encourage open dialogue. Participants were informed their participation was voluntary and confidential, with all notes being reported out in aggregate, and not tied to any one individual. See Attachment 1 for the presentation and Attachment 2 for the list of questions discussed.

The Consultant Team invited 64 individuals to the focus groups via email on July 8, 2021 and the City and Consultant Team followed up with reminder emails the week of July 12th and July 19th. A total of 27 individuals RSVP'd and 23 individuals participated in the scheduled meetings. Two participants that were unable to attend the scheduled meetings were able to provide written feedback, which has been incorporated into the notes below. Given the City's goal of engaging all economic segments of the community, the following individuals and groups were invited to participate in the focus group meetings:

Community Organizations and Housing Advocates

- Piedmont Anti-racism & Diversity Committee (PADC)
- Piedmont Racial Equity Campaign
- Piedmont Unified School District
- Piedmont Education Foundation
- Corpus Christi School
- Piedmont Community Church
- Zion Lutheran Church
- Plymouth Church
- Piedmont Connect
- Piedmont Historical Society



## **Businesses**

- Mulberry's Grocery
- Kehilla Synagogue
- Ace Hardware
- Graff Architects
- Jarvis Architects
- John Malick & Associates

## **Realtors**

- · Compass Real Estate
- Ellwood Commercial Real Estate
- Pacific Union Real Estate
- Heafey Commercial
- Highland Partners Real Estate
- The Grubb Co. Real Estate Agency

### <u>Civic Leaders, Elected and Appointed Officials</u> Various

Property Owners Various

## Summary and Feedback

The following is a summary of input received from the five focus group meeting participants, as well as written feedback. Comments are listed in no particular order and, unless otherwise noted, being listed below not indicate group consensus on any topic or recommendation. The responses are organized by topic: Housing Needs, Fair Housing, Housing and Development Constraints, Site Inventory, Policy and Program Suggestions, and Other Topics which captures important comments that don't fall under any of the categories.

### Housing Needs

- Housing in Piedmont is very expensive, this impacts the population by limiting who can live in Piedmont. Many people cannot afford to live in Piedmont, such as young adults who grew up in Piedmont, people who work in Piedmont, and families who have children that attend school in Piedmont.
- There is an interest/need in housing including:
  - housing for employees that work in Piedmont (City staff, teachers, education administrators, teachers, police, firefighters, etc.) and others that serve the community
  - more affordable and mixed-use housing development
  - more housing for seniors
  - smaller homes (less than 2,000 sq. ft.)
  - apartments attractive to families
  - small units (400 sq. ft.) to accommodate students, single parents, and young professionals

### Fair Housing

• Housing Element should consider multiple sites to promote mixing types of housing and avoiding housing segregation.



- Concern that development is disproportionately 'packed' into certain areas of Piedmont rather than being spread across neighborhoods (e.g. Housing is located on Grand Avenue corridor rather than in upper Piedmont where there are larger properties and more space).
- Need to change negative perceptions and assumptions about affordable housing, low-income residents, density, neighborhood change, etc.
- Desire of some residents for more political will and to promote more progressive housing policy.

Housing and Development Constraints

- Developing apartments with uncoupled parking (consensus that these apartments will rent/sell; as did the Irving-Gil apartments).
- The cost of land and housing is a significant constraint to housing access and future development.
- Limited properties available to accommodate multi-family housing units under current zoning.
- Current zoning at 20 du/acre is specifically designed to maintain low density and prohibits development of affordable and moderate units.
  - 408 Linda Townhomes (for-sale product) sold for over \$2 million each because there is so much demand and the current zoning only permitted 7 units on site.
- Currently, the only viable multi-family zoning areas are along Grand Avenue and Highland Avenue.
- Housing stock has low turn-over, (25% of the population is not moving); partially due to rising housing costs and an aging population living in houses with multiple bedrooms.
- For-sale properties are affordable to only a very affluent demographic and are going for much more than asking price.
  - However, some market trends are showing many large homes and estates in Piedmont are vacant and selling for less than the expected price per s.f, indicating these homes may be too large

#### Site Inventory

- Geographic opportunities to be considered for multi-family housing include:
  - Blair Park
  - Dog Park on Linda Avenue
  - East Bay MUD (EBMUD) Reservoir
  - Coaches Field on Moraga Avenue
  - Upper Piedmont
  - City Center

#### Policy and Program Suggestions

- Partner with neighboring and regional organizations (land trusts, non-profit housing developers, and others).
- Include voices outside of Piedmont, as historically excluded voices that represent population in need of housing should be included.
- Add a parcel tax on top of the property tax to fund affordable housing.
- Incentivize Accessory Dwelling Units (ADUs) and Junior Accessory Dwelling Units (JADUs).
   JADUs could potentially satisfy RHNA low-income requirements.
- Incentivize multi-family construction through the following policy changes:
  - Modify or eliminate parking requirements, particularly off-street, covered parking.



- Revise the review process (no longer requiring oversight from the Planning Commission).
- Remove minimum lot and frontage size requirements.
- Re-evaluate zoning to match that of surrounding neighborhoods, with a minimum of 35-40 du/acre
- Reduce minimum buildable lot size to 4,000 sq. ft.
- Reevaluate the minimum lot size required for lot splits.
  - Currently 10,000 sq. ft. is minimum lot split, but average lot size is 4,00 sq. ft, and median is 3500 sq. ft.
- Promote an increase in housing/ density by describing the benefits can bring, e.g. more vitality and street life.

• In order to accommodate ground floor uses, commercial code in Piedmont would need revision

- Follow the Portland, Oregon model and incentivize the renovation of large estates and singlefamily homes into multi-unit apartment buildings or condos with ADUs.
- Develop City buildings in Piedmont Center to accommodate housing.
- Consider donating/subsidizing land for multi-family development.
- Adopt Objective Design and Development Standards to remove personal bias and interpretation from design and development process, and provide more predictability in the design review process.
- Engage real estate firms and developers that have DEI training.
- Provide public outreach and education to message:
  - Benefits that come from density
  - What is affordable housing and who does it serve
  - Diversity is a community benefit
  - Climate-responsible development (re-evaluate parking, electric charging stations, walkability, etc.)
  - The importance of sharing community resources

#### Impacts on School Systems

- Schools may have limited capacity to accommodate more students.
- What is the potential impact of additional housing units on (schools) capacity? Benefits?
- Current Piedmont student population is in decline.
- PUSD has shifted from a closed school district to an open enrollment district.
- Most of the students and staff at private schools in Piedmont live in Oakland.

#### Conclusion

All comments received are a useful and key component to understanding needs, opportunities, and constraints to housing development in Piedmont. The City and Consultant Team will refer to this input when drafting the Housing Element, although not all recommendations may be incorporated into the Housing Element due to a variety of factors including logistics, conflicts with other City policies or priorities, not consistent with State law, or budget constraints for implementation. There will be additional opportunities for participation, including meetings and digital engagement tools, throughout the Housing Element Update process. Please visit Piedmontishome.org to subscribe to news updates and access meeting materials and documents as they are available.

# Section E.2

#### City of Piedmont 6<sup>th</sup> Cycle Housing Element Update Joint Planning Commission/Housing Advisory Committee Public Hearing #1

Wednesday, September 29, 2021, at 5:30 pm Zoom Webinar

#### Introduction

On September 29, 2021, the City of Piedmont hosted a virtual joint Planning Commission and Housing Advisory Committee (HAC) meeting, the first of a series of public meetings for the 6<sup>th</sup> Cycle Housing Element Update project. The meeting was opened by Rani Batra, Chair of the Planning Commission, who explained the process for members of the public to provide their comments during the hearing. Chair Batra introduced City staff and David Bergman, Director, and Kathryn Slama, Senior Associate, at Lisa Wise Consulting, Inc. (LWC), who presented on the following topics:

- 1. Housing Element Basics
- 2. Piedmont 6<sup>th</sup> Cycle Housing Element Update
- 3. Public Engagement Process
- 4. Next Steps for the Piedmont Housing Element Update

The presentation included the purpose of the Housing Element, components of a Housing Element, and the project timeline. The presentation also provided discussion of the Regional Housing Needs Allocation (RHNA) for Piedmont broken down by income group, as set by the Association of Bay Area Governments (ABAG).

The Planning Commission and HAC had open discussion on each segment (1 through 3, above). At the end of the meeting there was time for public comment and questions about the Housing Element update process. The City encouraged attendees to remain active in the update process, including attending future public workshops and hearings and visiting the City's Housing Element Update website, Piedmontishome.org.

#### Format

The joint study session was facilitated by City staff, with a presentation from LWC. Due to COVID-19 conditions, the meeting was held virtually via Zoom. Public participants were able to access the meeting by computer or by phone. Participants were encouraged to provide feedback on the presentation and Housing Element document verbally at the meeting or by sending written comments. There were four community members who provided verbal comment during the hearing and three community members who submitted written comment in advance of the hearing.

The City prepared a public meeting notice that was published on the City's website, sent through the City's email newsletter, as well as on Piedmontishome.org (see below).

CITY OF PIEDMONT	Adjalim
Planning Commission and Housing Advisory Committee	In the planets will be Area to an exit Deal Block AS Equitived backs as Attend to participant of a reacting program. See In Car Dealers, 512–503,000, Institution as participant and planets providing the media will be attend to Car to men- matication and providing the constraints of the media of the Car Section 2016 of the Car Section 2017.
Special Study Session Agenda Wednesday, September 29, 2021	in accustance with G.F. Sher. MARKA Explore induce with spends were provided in the Chyl (all included incard and have in the Product Police Operations) on Production (77, 2021)
5;30 p.m.	
Virtual Meeting by Teleconference	
COVID-18 NOTICE 1	
Comparison with Francisco Declary No. 25,220 and No. 16,26/20 (trees the Declary Declary Declary and the Declary of Colleving, Declary Teaming Commission and Howing Advances / Committee (HoRA) status averands with as the principal years to this packs and Planning Commissionmis and IAR2 Members will be takecontenensing into the method year access histopact status and the status and the status and the take and the status	
To making a public which with all manufulning is amagement with authorized in the public analytication in the meeting in second were: Grandware and an end of the second second second second second second second second second Computer or were of second code and the second s	
To participate in the merging by providing public comment, meniple of the public may use the 200M partition to make view, what public comments. To apart both the Commans and ARC, clock the Raw Your finds' tubich where the liven or which public walfield to commit a credit if type the committed in the mening by phone, please dait 'I. When it is your time to calculate the Common and ARC. Also from your the subscription of the term of the term of the term of the subscription of the phone transmission. Beside the mening in the term of the address the Common Real HarC. Also the address the mening of the mening in the term of the term of the term of the address the common start in a calculate the mening in the term of the term of the term of the term of the address the term of the term of the term of the term of the term of term of the term of term of term of the term of term of term of the term of te	
Any intervent of the solice who needs accommodations should amat the City Clerk at <u>Conscription-Intervention</u> or ad (810) 523-532-64 who will make the total defice the provide anomalie accommodatives to provide an much accommodity as muscles while the markatings public addity in accommodative explorations of envelopmentary manufactus accommodation responses. Indemadors about resonance with the City provide of envelopmentary manufactus accommodation responses. Indemadors about resonance accommodations is seeking on the City variable at <u>disputedment for acco</u> .	
Calito Order	
Study Session Agenda	
<ol> <li>Shudy Session Regarding the General Eederal and State Requirements for Housing Element. Upbaloe.</li> </ol>	
And the second se	

The meeting was recorded and posted on the City's Housing Element Update <u>webpage</u> so it may be viewed at any time. The staff report and presentation were posted on the same webpage prior to the meeting. The City's project contact information was included in the presentation to facilitate additional comments or questions being provided at any time via phone or email.

#### **Summary of Comments**

The following is a summary of questions and discussion during the public meeting. This includes questions generated both from Planning Commission and Housing Advisory Committee members, as well as questions from members of the public.

- How do the new housing laws affect this housing element update process? The new housing laws recently signed into law impact the timeframes that apply to the City's Housing Element update, although the impact of some laws on housing production assumptions is not yet known. Cities are now required to circulate a draft Housing Element for public comment before the document is sent to HCD. The City already accounted for this in the schedule, so there is no impact. HCD now has 90 days to review the first draft, so the City will adjust the timeline to account for the additional time.
- Does the fact that recent housing legislation impacts timeframes necessitate that Piedmont reconsider its originally proposed timeframes? No, the City has been proactive and started the Housing Element update process early, so staff does not see issues with the City's ability to complete the Housing Element update process within all State-mandated deadlines.

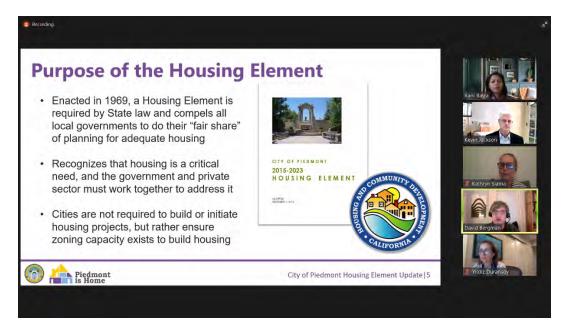
- Are there other impacts from the new legislation that will impact Piedmont? This is not known at this time. New laws do not mandate lot splits or building additional units, although that is an option under certain circumstances. Because these laws are new, there is no precedent to how the legislation may or may not increase the numbers of these types of requests. HCD does provide official guidance regarding the implementation of new housing laws from time to time, so the Team will be alerted to any new guidance provided by the State, and will inform legislative and appointed bodies, and the public, accordingly. In addition, some of the new housing laws may be litigated, and so could change.
- Does the State allow timeline extensions for the housing element update? Not technically, but the State does allow for a 120-day grace period. The City's deadline is January 31, 2021, but if the City were to adopt its housing element within 120 days from that date, the City would still be in compliance (although recent legislation sets stricter criteria for adoption).
- Can the City include sites that were identified in previous housing element updates but were never built out in its current sites inventory? There is some allowance, under various criteria, to use previously identified sites. The City must show that reused sites don't have unnecessary constraints and can realistically develop. For example, vacant lots can be used. For nonvacant sites, the City must demonstrate that market pressure and trends are such that the site may redevelop with residential, develop additional units, or an accessory dwelling unit.
- How does the City make room for housing for families in its site analysis, given the lack of vacant land in Piedmont? The City will conduct a screening process to analyze sites that may be underutilized, given possible entitlements that may be allowed by the zoning code. It is likely that the City will require a nuanced, parcel-by-parcel approach to find realistic opportunities. The housing element update will include additional programs to provide incentives to help meet stated housing goals.
- When can the public expect to participate in further engagement activities? The City plans to release videos toward the end of October with information regarding housing element basics, the Regional Housing Needs Allocation, and Housing Element components. The PiedmontIsHome.org website is the central platform for information for this project and interested persons can sign up for email updates. Interested persons can also email Planning Division staff with questions. Lastly, the City will host a virtual community website on December 2, 2021, in which the team will provide information on analyses on housing constraints and needs assessment.
- When must the City have the zoning capacity to support its housing plan? The City
  has three years from the date of adoption to modify zoning regulations (if needed) to
  ensure adequate capacity for the RHNA. The sites must have already been identified by
  the time of adoption. (note: recent legislation may impact deadline for rezoning, if needed)
- How will SB 9 impact our student-to-teacher ratio in our public schools? This is something that will be considered, but the State does not allow cities to disapprove

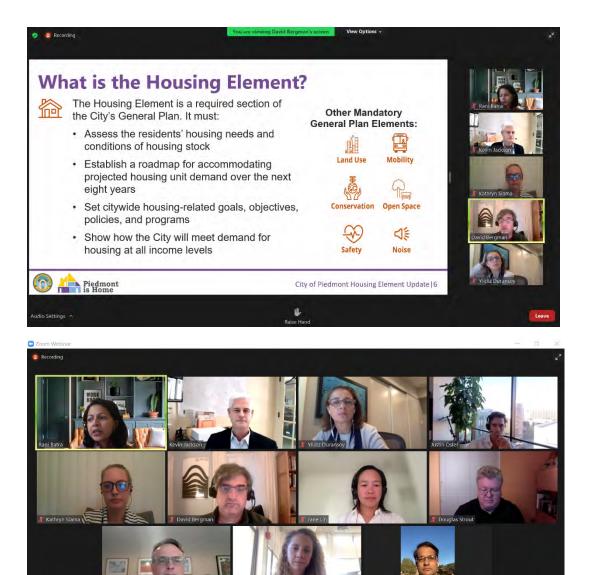
housing projects or to decide not to allow for additional housing capacity through zoning because of concerns to school classroom sizes.

- What are we going to do to engage people that want to live here but can't afford to? The City has plans to identify nonprofits or others that can give feedback. This includes real estate professionals, who are in contact with people both looking to buy and rent in Piedmont. Also, the City sent out a fair-housing survey targeted to employers and urged them to distribute them amongst employees, especially employees who may not live in Piedmont.
- Will Measure A-1 be addressed in the implementation plan? The City is looking at many different funding streams through its Housing Element update efforts.

#### Screenshots

Screenshots from the Public Meeting are included below:





This page is intentionally blank

# **COMMUNITY WORKSHOP #1 SUMMARY**

Format: Zoom Virtual Meeting | December 2nd, 2021, 5:30-7:00pm

The purpose of the Housing Element Update Community Workshop #1 was to provide an overview of the Housing Element process and the components of a Housing Element, share background information and preliminary findings from housing needs and constraints assessments, and gather questions/comments from meeting participants about critical housing issues, and needs and goals for housing in the City of Piedmont. Feedback received will inform the content of future outreach events and will guide the preparation of the Housing Element Update.

The community meeting was held virtually via Zoom on Thursday, December 2nd, 2021 from 5:30-7:00 pm and was facilitated by City staff and the consultant team (Lisa Wise Consulting, Inc. and Plan to Place). All materials were made available and posted on the project website prior to the meeting. Approximately 55 members of the public attended. The meeting agenda is outlined below:

- 1. Welcome & Introductions
- 2. Housing Element Overview
- 3. Frequently Asked Questions (FAQs)
- 4. Community Engagement Overview
- 5. Summary of Initial Findings
- 6. Participant Q&A
- 7. Small Group Discussion + Report Back
- 8. Closing and Next Steps

Following the Community Workshop, an online Feedback Form was available for members of the community who could not attend the workshop to provide feedback on issues discussed in the meeting. This online feedback form was made available until January 15, 2022 and results are incorporated in this summary. The slides from the December 2 workshop presentation are included as an appendix to this summary. This summary is organized by the feedback from each of the agenda items listed above.

#### ATTENDANCE

Meeting participants: approximately 55 attendees

#### **City Staff**

- Kevin Jackson Planning and Building Director
- Pierce Macdonald– Senior Planner

#### **Consultant Team**

- Lisa Wise Consulting, Inc. David Bergman, Kathryn Slama, Stefano Richichi
- Plan to Place Dave Javid, Paul Kronser



#### WORKSHOP SUMMARY

Dave Javid from Plan to Place, Kevin Jackson, and Planning Commission Chair Rani Batra opened the meeting by welcoming attendees, introducing the team, giving an agenda overview, and opening the demographic live poll (results provided below). After the poll closed, Kathryn Slama from Lisa Wise Consulting, Inc. (LWC) gave a presentation on the Housing Element process which included the purpose and history, state requirements for Housing Elements, and an introduction to the Association of Bay Area Governments (ABAG) and Regional Housing Needs Assessment (RHNA). After the presentation, Kevin Jackson addressed several frequently asked questions regarding the RHNA appeals update, barriers to housing development, and City Council authority. The following is a summary of the live demographic poll that was administered at the beginning of the meeting and responses from the online Feedback Form made available after the meeting:

#### Demographic Poll (full results in the appendix)

#### 1. Where do you live? (select one)

- 97% live in Piedmont
- 2% live in Alameda County but not Piedmont
- 2% live outside of Alameda County

#### 2. Where do you work? (select one)

- 32% work In Piedmont (including remote work)
- 10% do not work Piedmont, but in Alameda County
- 24% work outside Alameda County
- 27% are retired
- 2% do not work or are looking for work
- 6% do not work and are not looking for work
- 3. Which of the following describes why you decided to attend tonight's workshop? (select all that apply)?
  - 37% want to know more about the Housing Element update process.
  - 2% want to know more about obtaining housing in Piedmont
  - 37% want to support more housing development in Piedmont
  - 24% are concerned about more housing development in Piedmont
- 4. Have you participated in other Housing Element events?
  - 48% yes
  - 52% no



#### 5. What is your current housing situation?

- 93% own a home
- 3% rent a home
- 3% live with family/friends
- 1% other

#### 6. What type of housing do you live in?

- 98% live in a house
- 2% live in an apartment

#### 7. Please indicate which of the following do you identify with (select all that apply).

- 5% Hispanic or LatinX
- 9% Black, Indigenous, or Person of Color
- 5% Single-parent household
- 5% Household with 5+ persons
- 29% Person of age 62 or older
- 3% Veteran
- 34% Don't identify with any of these categories
- 10% Prefer not to answer

#### 8. Which bracket best describes your household income?

- 3% Less than \$41,000
- 1% \$41,101 to \$68,500
- 6% \$68,501 to \$109,600
- 10% \$109,601 to \$150,700
- 79% \$150,701 or more

Dave Javid then gave a brief presentation on the community engagement process and strategy, which included community input to date and upcoming activities for the public to participate in. Next, Kathryn provided a summary of initial findings of analysis of housing needs and housing constraints, followed by an opportunity for any clarifying questions from the meeting participants.


Following the presentation portion of the workshop, Dave Javid guided workshop participants through an online live poll to gather feedback on housing in Piedmont. This provided attendees a preview of the topics to be covered in the small breakout rooms (see the Appendix for the poll results).

Prior to breaking into small groups, Dave Javid gave an overview of the Zoom software's meeting room logistics and then opened the rooms into which participants were randomly assigned. A facilitator and note taker from the project team were assigned to each breakout room.




#### SMALL GROUP DISCUSSION SUMMARY

The remainder of the meeting was devoted to gathering input from meeting participants through facilitated small group discussions. Feedback was recorded in three breakout rooms on a virtual whiteboard (see snapshot below) in response to the discussion prompts, provided below. The summary below provides a high-level overview of themes that emerged from the small group discussions and open-ended responses submitted through the online Feedback Form. The numbers in parenthesis indicate the number of times the referenced comment was expressed in the small groups and through the online feedback form.

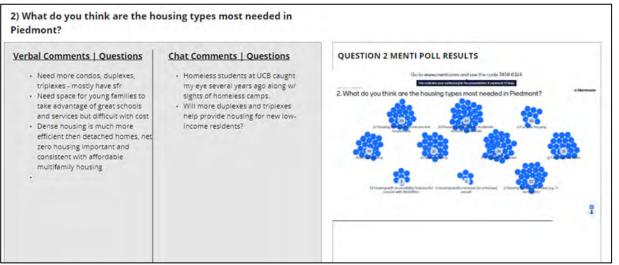


Example of notes taken on virtual whiteboard during the small group discussion. Results from the Menti poll (shown as blue dots, above) are provided in the bar graphs in the Appendix, starting on page 7.



Example of notes taken on virtual whiteboard during the small group discussion. Results from the Menti poll (shown as blue dots, above) are provided in the bar graphs in the Appendix, starting on page 7





Example of notes taken on virtual whiteboard during the small group discussion. Results from the Menti poll (shown as blue dots, above) are provided in the bar graphs in the Appendix, starting on page 7

#### **Small Group Discussion Prompts**

The following discussion prompts were used to facilitate the discussion with meeting participants in the small groups.

- 1. What do you think are the most critical housing issues in Piedmont?
- 2. What do you think are the housing types most needed in Piedmont?
- 3. When assessing new housing development that might be built in Piedmont in the next 8 to 10 years, what should be the City's most important considerations?
- 4. Is there anything else that you would like to share about why you are here this evening? Any questions, comments, or additional housing opportunities we should be aware of?
- 5. Do you have any suggestions for how Piedmont might solicit additional feedback on the Housing Element Update and encourage participation?

#### Main Takeaways

What do you think are the most critical housing issues in Piedmont?

- School enrollments continue to decline due to lack of affordable housing. (7)
- Concerns that there isn't enough affordable housing for seniors, schoolteachers and people that serve the community. (3)
- A current limitation in Piedmont is the lack of variety of housing types and price points. (2)
- The housing element should address more than just the housing crisis, including homelessness, racial segregation, and wealth inequality. (2)
- Lack of new housing being built due to physical constraints including lot size and availability. (2)

What do you think are the housing types most needed in Piedmont?



- Desire for dense housing other than single-family units, including apartments, condos, duplexes, triplexes, and accessory dwelling units. (7)
- Affordable housing located close to transit opportunities is highly desirable and will create more opportunities where daily car use isn't necessary. (3)
- Allow more density throughout the single-family zones. (1)
- Senior housing is needed as the population moves into those categories. (1)
- Housing location and access to amenities and services is an important consideration. (1)

# When assessing new housing development that might be built in Piedmont in the next 8 to 10 years, what should be the City's most important considerations?

- Provide affordable housing for those in the service industries including firefighters, City staff, and teachers. (5)
- Prioritize a housing stock that brings diversity to Piedmont including young families attracted by the schools. (3)
- With limited available space, there is an interest in redeveloping and rezoning existing, under-used retail/commercial areas to be residential mixed use (2)
- Think outside the box and evaluate how the existing built space can be used differently to increase the housing stock by converting large single-family homes into multiple units. (1)

# Is there anything else that you would like to share about why you are here this evening? Any questions, comments, or additional housing opportunities we should be aware of?

- Leave existing open spaces as they are, and prioritize housing in areas already designated for housing. (3)
- When planning for family housing, consider the different types and needs. (1)
- There are many mixed-use opportunity sites throughout the city that could be utilized for workforce housing, reducing the need to commute from surrounding Cities. (1)

# Do you have any suggestions for how Piedmont might solicit additional feedback on the Housing Element update and encourage participation?

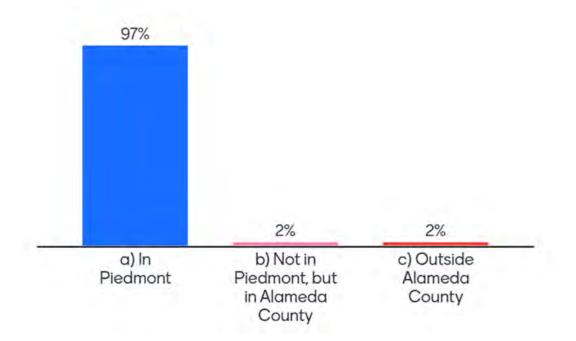
- Consider reaching out to the youth, middle and high school students through classroom discussions, programs, and clubs. (1)
- Find ways to reach out to surrounding areas where people don't live in Piedmont but would like to. (1)
- Establish a group of Housing Element ambassadors to provide outreach in neighborhoods. (1)
- Mail letters to all homeowners in Piedmont. (1)



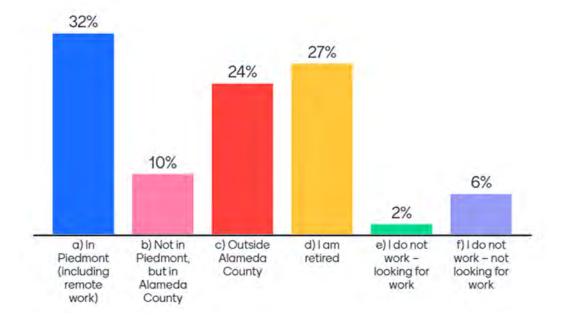
# <u>Appendix</u>

# **DEMOGRAPHIC LIVE POLL RESULTS**

# 1. Where do you live?

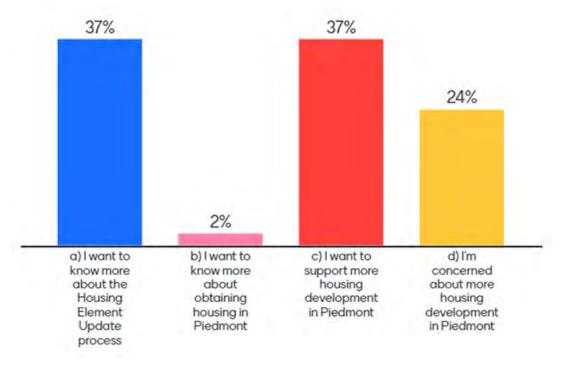


# 2. Where do you work?

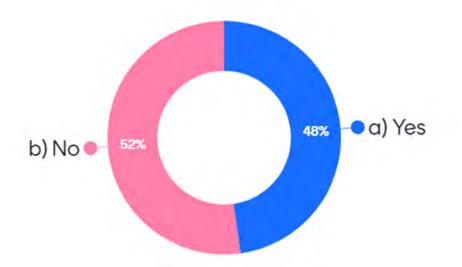




3. Which of the following describes why you decided to attend tonight's workshop? (select all that apply)

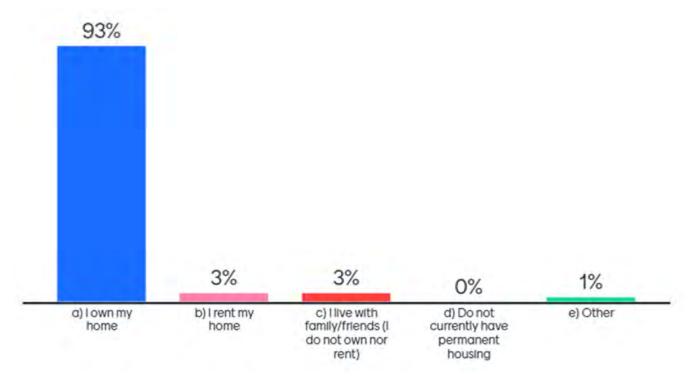


# 4. Have you participated in other Housing Element events?

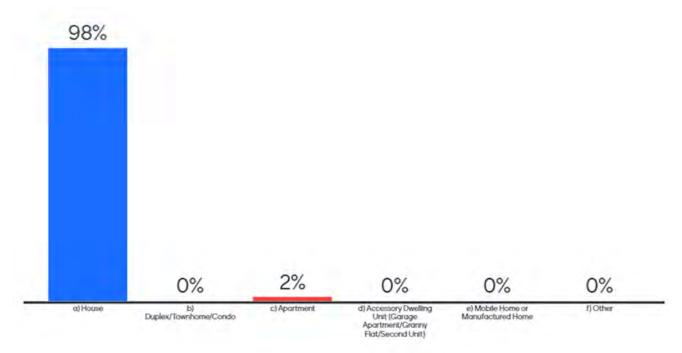




# 5. What is your current housing situation?

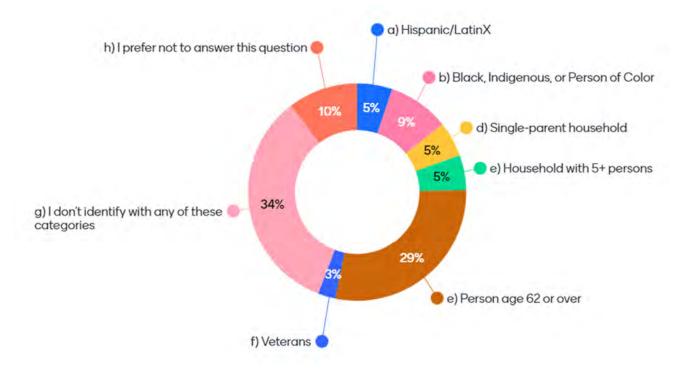


# 6. What type of housing do you live in?

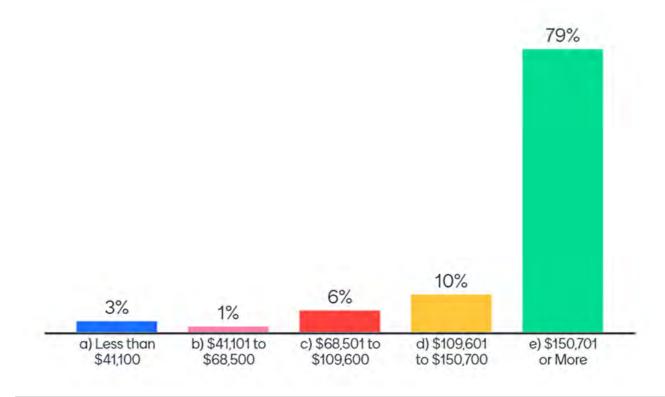




# 7. Please indicate one or more of the following categories with which you identify.



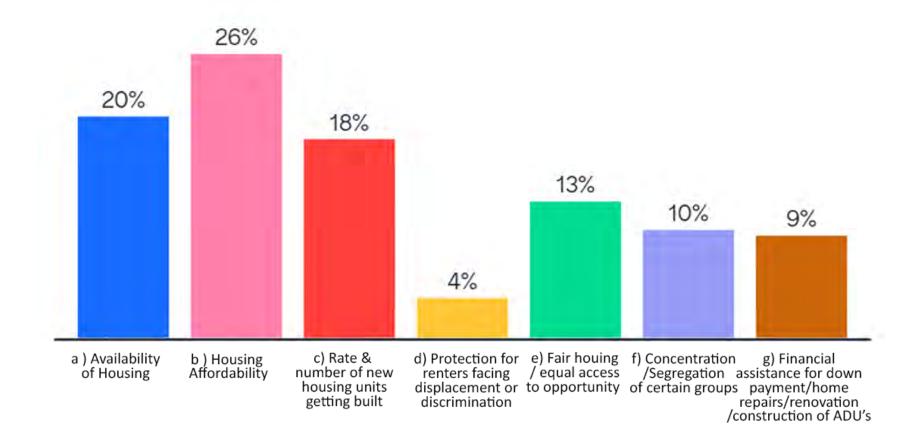
# 8. Which bracket best describes your household income?



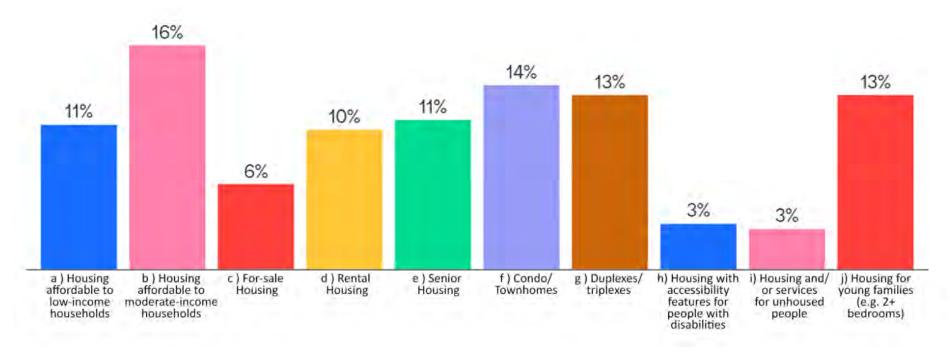


# HOUSING IN PIEDMONT LIVE POLL RESULTS

# 1. What do you think are the most critical housing issues in Piedmont?





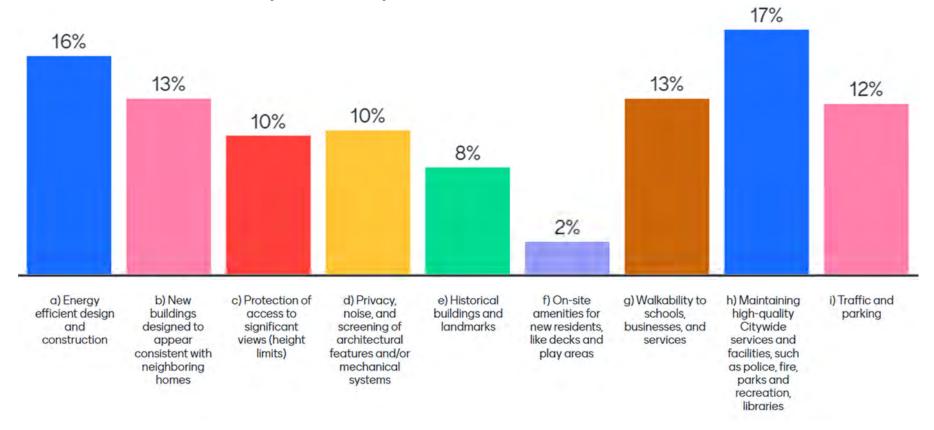


# 2. What do you think are the housing types most needed in Piedmont?



HOUSING ELEMENT UPDATE | 12

3. When assessing new housing that might be built in Piedmont in the next 8-10 years, what should be the City's most important consideration?






## **MIRO BOARDS**


#### ROOM 1 - MAIN ROOM

Facilitator: Kathryn Notetaker: Dave


















HOUSING ELEMENT UPDATE | 16 Page E-28

#### MIRO ROOM 1 VERBAL AND CHAT COMMENTS

## 1) What do you think are the most critical housing issues in Piedmont?

## Verbal Comments | Questions

- First three noted as most critical as all seem related. +1
- What's missing is housing choice and variety of housing types, leads to homogenous population
- Not a lot of new housing being built and therefore not a lot available
- Lost of people want to live here and places are high
- Grand Ave and near gas station are sites that will work well for multi-family
- Reducing parking req per unit will help incentivize more housing
- Allow to build right up to lot line, more realistic given size of parcels
- Contradiction between those actual buying and those taking surveys or providing info

### Chat Comments | Questions

 What is the cause of the availability of housing issues in Piedmont?



# 2) What do you think are the housing types most needed in Piedmont?

## Verbal Comments | Questions

- Need more condos, duplexes, triplexes - mostly have sfr
- Need space for young families to take advantage of great schools and services but difficult with cost
- Dense housing is much more efficient then detached homes, net zero housing important and consistent with affordable multifamily housing

## Chat Comments | Questions

- Homeless students at UCB caught my eye several years ago along w/ sights of homeless camps.
- Will more duplexes and triplexes help provide housing for new lowincome residents?



3) When assessing new housing development that might be built in Piedmont in the next 8 to 10 years, what should be the City's most important considerations?

## Verbal Comments | Questions

- Work in Piedmont but not able to live in the City. Services that the City provides and school district is a draw, important to highlight as a motivation to move to Piedmont.
   +1 - schools second to non
- Wish there was more diversity +1
- Struck by trends in Piedmont, with combo of low growth and aging population. Best was to preserve the quality of services, vibrancy and schools is to allow for more housing. Doing nothing will have the most harmful effect without working age population and families with kids the things we love (schools, services, etc.) will erode
- Provide housing for those in the service industries (firefighters, City staff) and others to allow them to be part of the school population.
   Provide opportunities, or additional aid.
- What type of housing will bring the type of diversity we are wanting (e.g., ADUs may not bring young families).
- And there is a capacity issue in the schools so we need to consider those impacts with increased housing.

## Chat Comments | Questions

- Interesting that aesthetics were not valued among this crowd.
   What do they mean by aethetics?
   Landscape? Trees. Parks? Scale?
   CAME THROUGH CHAT TOWARD THE END OF THE MEETING
- Question do you know what percentage are single family homes in piedmont are not marked as the owners primary residence? - CAME THROUGH CHAT TOWARD THE END OF THE MEETING



4) Is there anything else that you would like to share about why you are here this evening? Any questions, comments, or additional housing opportunities we should be aware of?

## Verbal Comments | Questions

 When considering families they could be in many different forms and live in different housing types, have to keep that in mind.

## Chat Comments | Questions

• Type Here

# 5) Do you have any suggestions for how Piedmont might solicit additional feedback on the Housing Element Update and encourage participation?

<u>Verbal Comments   Questions</u>	Chat Comments   Questions
• Type Here	<ul> <li>You could consider getting feedback from high school students in civics class</li> <li>people will get involved when we stop talking in the abstract and start discussing actual sites and actual policy changes</li> <li>How to solicit feedback: To Nicole's point, there are people who would love to live in Piedmont but can not. When we're talking about creating new housing, it's for people who don't live here yet, so we need to consider how to get *their* input.</li> </ul>
	<ul> <li>start discussing actual sites and actual policy changes</li> <li>How to solicit feedback: To Nicole's point, there are people who would love to live in Piedmont but can not. When we're talking about creating new housing, it's for people who don't live here yet, so we need to</li> </ul>



#### **MIRO ROOM 2 VERBAL AND CHAT COMMENTS**

## 1) What do you think are the most critical housing issues in Piedmont?

#### Verbal Comments | Questions

- RHNA number is aggressive, as the City's housing stock would increase 10 percent. Need to consider impacts to schools. I moved here for the quality of the schools. Also impacts to the aesthetics of the community and community feel. High rises don't make sense in most spots
- Districts are having trouble recruiting teachers
- We have a regional and statewide housing crisis. I would like to be a part of a community that responds to that crisis. Businesses go out of business because they can't keep staff because of cost of living issues. Homelessness, racial segregation are all issues that we should address, especially as one of the most affluent communities in the Bay Area
- Age in place considerations are important. Seniors may be interested in downsizing
- We have almost no affordable housing in Piedmont. I have two kids in school. I think that a more diverse community is beneficial for the educational experience
- I agree that we're very comfortable and have a moral duty to help with the crisis

#### Chat Comments | Questions

agree strongly with Ellen Greenberg. I want to live in a community that is part of the housing solution. I also feel that allowing more households to live here will help support the schools, not pose a detriment.

 I can't chat to our whole group, so I thought I would send my comments just to you.



- What about the illegal second units in town? Can we go through an amnesty program to legalize these?
- It feels like Piedmont is taking a technocratic approach when we are inundated in a massive inequality problem. We are the hoarders in a big picture sort of way. Oakland was redlined to help Piedmont develop. We need leadership to appeal to our better natures since in our system, only charity is allowed in the way of redistribution. Piedmont needs to step up and agree to start taking on our responsibility in this wealth and inequality problem. Housing is a sliver. Let's convert 100 SFRs into triplexes. It's tie to give back. I see BLM signs in the windows. Let's put our money where our mouth is
- The concern about the tower in Seaview is legitimate but we can still have missing middle housing. Duplexes, fourplexes that could be sensitive to the community. It doesn't have to be towers or SFRs
- I moved here for the schools as well. School enrollment is declining. We have opened up our schools through inter-district transfers. We need economic and racial diversity.



## 2) What do you think are the housing types most needed in Piedmont?

#### Verbal Comments | Questions

- I think we need to pursue an all of the above approach. We need gentle density in our SFR zones. 2, 4, 6-unit buildings. We need to add more density along Grand Ave and look to our publicly owned sites to meet the needs of our lowest income band in the RHNA allocation. 587 units (the RHNA) is going to tough. I don't think we need any towers. We need 3, 4, 5 story buildings in certain locations. Let's enhance our community through diversity
- We need affordability by design (smaller/more dense units) and we need affordability restrictions in certain cases. Let's not be too picky on design because that will increase the price of the units.
   People have a sense of design.
   Some rules (ODS) are good, but let's not overregulate

#### Chat Comments | Questions

Type Here



# 3) When assessing new housing development that might be built in Piedmont in the next 8 to 10 years, what should be the City's most important considerations?

## Verbal Comments | Questions

- We're not just talking about new units through new construction, but we need to think about using the built space we have differently
- I think historically we had larger households in upper Piedmont. This was originally built for a larger population. Today we might have a single person or a couple living in 4k square foot home. We can convert that into denser housing. I'm not against new development but we are limited in terms of sites
- I look at empty storefronts and see that retail space is not as lacking in our community as housing is. Let's look carefully at what kind of mixed use makes sense. We don't want a storefront that doesn't contribute much in lieu of homes
- Let's welcome new residents and voters. A lot of school funding is discretionary. Let's welcome folks that will value the schools and support the taxes that go into the schools. The mix of housing will influence the type of voters that live in our community
- We need to think out of the box. Conventional formulas are not working. All of these out of the box thinking is exactly what we need to make progress on this issue.

## Chat Comments | Questions

Type Here



# 4) Is there anything else that you would like to share about why you are here this evening? Any questions, comments, or additional housing opportunities we should be aware of?

## Verbal Comments | Questions

- I would echo what's been said on mixed-use. We have 3 or 4 banks that would be great for teachers and city workers that could make better use of that area. The priority should be on supporting the local population and not have people commute from Antioch or Tracy. If we can support those commuters here in the community that will strengthen everyone
- We do not need banks in our downtown

#### Chat Comments | Questions

Type Here



#### **MIRO ROOM 3 VERBAL AND CHAT COMMENTS**

# 1) What do you think are the most critical housing issues in Piedmont?

#### Verbal Comments | Questions

- These are not mutually exclusive goals, these can be done through other measures as well.
- Housing production is an important component.
- Assumed an element that needs to be changed, but a critical element could also NOT want to be changed.
  - Change needed for the addition of 500+ units, looking how best the change gets implemented and occurs. Some City services could not change.
- Responses positive or negative?

#### Chat Comments | Questions

 It would be nice to integrate low, moderate and upper income groups throughout the neighborhoods.



## 2) What do you think are the housing types most needed in Piedmont?

## Verbal Comments | Questions

- With aging population, senior housing would be beneficial to explore as the population moves into those categories
  - Group homes (don't count as housing units) - looking at ways to accommodate seniors as they age.
- For sale units?- not much of a change (occupied by owners)
  - MF vs. Condos (owner occupied.
- To meet low income of RHNA focus on affordable multi-family housing throughout town - with support from City.
  - How can we add more housing in the current landscape? Ideas?
- Survey results put into context of zoning and distribution widely or concentrated near mass transit.
   Perspective needs to be raised and asked - some may want it spread widely and some would want it concentrated (depends on types of housing).
  - State wants to avoid concentrated affordable housing in zones, but more spread out throughout the community.
- ADUs and how do they fit in?
  - State will only accept a certain number of ADU's. Need to meet current supply (make up part of the 587 units). Same thing with Duplexes. Cant be the only

## Chat Comments | Questions

- · Co-housing?
- Allow large parcels to be subdivided.



- Seems in past RHNA production of ADU's made us successful (A ranking). Flexibility in interpretation on how we can include more ADU's with them as affordable housing units. The way of interpreting things, and how ADU's can be leveraged.
- Sites transit is a huge component and lends itself to a big opportunity - corridor like Grand walkability, housing that doesn't create a situation where using a car for every trip.
- Parcels availability has that work been completed? Soon we'll hopefully see some of the best parcels to develop on.
  - March/April time period next year.
- · ADU's that come online?
  - 30 or so in 2021 alone
- Other City's that have similar demographics/housing issues that have come up with creative solutions? Can we get an idea of how many parcels there are?
  - We are looking at other City's down in the LA region
  - For available parcels, we need to



### 3) When assessing new housing development that might be built in Piedmont in the next 8 to 10 years, what should be the City's most important considerations?

<u>Verbal Comments   Questions</u>	Chat Comments   Questions
• Type Here	<ul> <li>I think energy efficiency is pretty well-handled by state requirements</li> <li>Landscape - less urbanized surfaces. Scale is important, looking at ways to maximize trees and articulation of the facades.</li> </ul>

### 5) Do you have any suggestions for how Piedmont might solicit additional feedback on the Housing Element Update and encourage participation?

<u>Verbal Comments   Questions</u>	<u>Chat Comments   Questions</u>
<ul> <li>Charrettes would be great - all day sessions where folks from the community come together to problem solve.</li> <li>Discussions at the High School - make it part of the classroom discussion.</li> <li>Clubs at HS and Middle school, parent community, church (appealing to other communities)</li> <li>Find some ambassadors to get the word out, door knocking to neighbors.</li> </ul>	• Type Here



#### **IN-MEETING CHAT COMMENTS/QUESTIONS**

- Can the public engagement include open-ended questions to capture input from people who do not have a position on housing issues?
- Can the City, LWC and Plan to Place share the link to the article on the Bay Area's scorecard for housing?
  - Response: Chair Batra provided in chat: <u>https://www-presstelegram-</u> com.cdn.ampproject.org/c/s/www.presstelegram.com/2021/11/28/report-card-shows-howbadly-california-is-failing-on-affordable-housing/amp/
- Can one of the team members explain how "income" is evaluated and whether it recognizes household assets (including real estate) and savings?
  - Response: The income data that is used in the housing element is sourced from the US Census, American Community Survey or ACS. These figures are derived from an annual survey and averaged over a five year period. The data reported comes from the 2019 ACS data release which is the most currently available data. Income in the ACS is defined as being made up of the following components:
    - 1. Wages salaries, bonuses, and tips from all sources
    - 2. Self-employment income form both farm and non-farm sources. This also includes income from partnerships
    - 3. Interest income, dividends, rents, and royalties
    - 4. Social Security or railroad pensions
    - 5. Supplemental security income (SSI)
    - 6. Cash public assistance
    - 7. Retirement income, pensions, or disability survivor income
    - 8. Unemployment, child support or VA payments
- How does affordability look when evaluating based on median income given likely extremes in income difference may make the average pretty meaningless?
- Given most people are older / retired and own home outright, how does the income / affordability picture look if exclude income from homeowners who own outright their residence?
  - **Response:** Net assets are not used in calculation of area median income.

#### TRANSCTIPT OF ONLINE FEEDBACK FORM RESPONSES

The following is a transcript of the responses received when the online feedback form was made available on the 'Piedmont is Home' website. This feedback form was intended to take participants 7-10 minutes and provide the project team with insight into key housing issues in Piedmont. Followed by each question in parenthesis, is the number of responses received for each question. In addition, electronic correspondence received via the project email address was included.

#### What do you think are the most critical housing issues in Piedmont? (20)

Cost

Affordability. Lack of diversity.

There are many secondary units in Piedmont that are rented out but not recorded with the city and not counted in the low-income housing count. These units provide housing to low- income people, but also cause parking and



congestion issues. How about a moratorium on listing these with the city, like bringing back overdue books to the library without a fine. We all would benefit from the city taxes that are not being paid on these units.

Overcrowding, existing housing is sufficient

Housing for people who serve the community.

More housing of all types, easier ability to do infill housing through lot splits and duplexes

None

Affordable housing close to transit

How to provide more entry-level housing opportunities for the community

Integration of housing into a City " Master Plan" that includes parks, transportation, , "downtown, parking and traffic flow, especially the build-out of the new Pool Complex and completion of the new School Theater.

None it has always been an affluent area and unfortunately is just not affordable for a lot of people including a lot of our loved ones who have chosen to live outside of Piedmont

#1 - (mis)perception. The issues are global, national, state and county, but I would not say there is an "issue" in Piedmont except in perception

Don't believe they're critical

Affordability

Affordability and diversity

Building more affordable housing and making good use of underused spaces.

Equity! Our family has lived in Piedmont since the late 1960s. The population of Piedmont peaked in 2017 at 11,400 and is now down to 10,900. IN 1960 the population of Piedmont was 11,100. Our racial demographics when compared to other cities in Alameda county and the state of California is appalling because it is so high in white residents when compared to other races.. Why is our town so segregated? This needs to be addressed immediately.

Diversity of citizens and diversity of housing types.

#### What do you think are the housing types most needed in Piedmont? (20)

Apartments	
Smaller homes for small families or seniors.	
We need dense housing near transportation hubs, to discourage reliance on cars. Piedmont is not a hub.	transportation
NONE	
Single family homes	
Multifamily housing, denser housing of any type	
None.	

Townhouses, condos, small multi-family buildings (8 units or less)

More apartment style housing located in areas that have a good public transit access, for example the center of town, Grand Avenue

Density in certain areas, including Blair Park.



None

Exactly what is already here. Piedmont does not 'need' high-rise or other high-density units that are better off in dense urban areas close to the job (please, this is covered in urban planning 101)

No low cost housing!! Piedmont is an old, fully developed community!!

Multi-units, townhomes, homed

Subsidized affordable multi-unit housing

Multi-family, middle income housing. Duplexes, triplexes, quads, etc.

Multi-family housing. Demographically, Piedmont needs more families. Our population pyramid shows that we have many adults over 65 in comparison to young people under 18. We need families because our schools need more students and when we don't have enough students, Piedmont loses funding. We are under enrolled and losing money. In addition, there is a missing middle in terms of population in Piedmont, there is hardly any residents who are in their 20s and 30s in comparison to other age groups. We need young families in Piedmont to create a healthy and diverse community in our city.

Smaller, less expensive options.

## When assessing new housing development that might be built in Piedmont in the next 8 to 10 years, what should be the City's most important considerations? (20)

More housing

Look at Blair Park. If it is only the occasional dog walker who uses the "park", as access is poor, build housing. But improve access too, so the new residents can walk.

There seems to be very little focus on bigger picture of what a change in housing code in Piedmont would mean in terms of the traffic, parking, and demand for services, like schools. The surveys ask specifics about what new housing might look like, but do not ask us to think about how many extra cars there will be or young children needing schools.

NOT OVERCROWDING!

Impact on neighborhood - people who have to live near it.

Maximizing how much housing can be built

We shouldn't have any new housing at the expense of eliminating open park space.

Affordability, but we should not forget the aesthetic. I heard one person say that the housing should not be too "cute." I believe that is a condescending attitude. People of all incomes wants to leave in attractive, safe environments. We shouldn't warehouse people.

Make sure to build on piedmont high Loveland planning and design excellence

Use to integrate parks, Blair Park, density in certain areas, development of the Grand Avenue corridor.

Not losing the character of a small-town, great community

Land use - do not give up the few open spaces in Piedmont to accommodate a perceived need for affordable or high-density housing that actually does not existing Piedmont.

Not degrading the value of existing housing

Affordable. Middle class can't buy in Piedmont

The city should ONLY allow affordable housing to be built at this point because it's so built out.

Utilizing under-used properties such as Blair Park, the city center, the reservoir, etc.



We need young families who may not have the resources to buy a home in Piedmont. Our schools are good, but they are suffering because they need more students and a more racially and ethnically diverse student body. All Bay Area private schools work hard to build a diverse student body because they are selling a good education and that is one of the components.

Smaller, less expensive options...and the related urban design considerations.

## Is there anything else that you would like to share about why you are here this evening? Any questions, comments, or additional housing opportunities we should be aware of? (17)

I would like more retail besides a bunch of banks

I support ADU's, but they should be small with height and dimension limits. They should not impact the homeowner, not the neighbors. Build close to the house not the back property line. Go below ground to keep height low on inclines. Make sure drainage issues are addressed during building and once built.

Better public transportation and bike accessibility should come before an increase in housing, not the other way around. Piedmont is still very car dependent. If there were a grocery store bigger and more general than Mulberry's in the center of town that would be a step to less reliance on cars. Bring back the Key line streetcars so we could take a trolley to Berkeley or Oakland. The added cars from a lot more housing would be detrimental to everyone living in Piedmont.

Leave existing open spaces alone.

I am very concerned that planners, architects and the like who stand to benefit from these changes are moving the conversation forward rather than non-planning/non-housing professionals that will have to live near any new development.

Please don't prioritize protection of rich people's views and 'architectural features', it's racist.

Please don't dump new housing in Blair Park (on Moraga). We need open space. Let's find other options for additional housing. The state requirements for Piedmont are absolutely ridiculous.

I am concerned about the possible development of housing in Blair Park or the reservoir location on Scenic Avenue. The additional traffic and parking issues seem insurmountable.

I care deeply for our community. I come from a diverse background and believe I have a good understanding of what people are looking for in affordable housing. I am realistic.

Use this to complete a meaningful City Master Plan. Use the Housing Demand to build a sense of place that enhances Piedmont.

There is no space unfortunately for low-income housing

As much as I am a proponent of ADUs, I would strongly fight (NEPA and CEQA on my side) the real impact of increase density development on Piedmont.

There should be far more existing community input.

I think adding more affordable housing could be one way to increase diversity in Piedmont. I support changes to our zoning and building code that will bring more affordable housing to Piedmont, and urge that action be taken soon. I also urge that the city think creatively about how they foster affordable housing on their own publicly owned property.

I would like to see the City use the Housing Element as an opportunity to create opportunities for families of diverse backgrounds to live in our community. The high cost of housing and limited range of housing types is a major barrier to our city becoming more diverse and equitable. I support changes to our zoning and building code that will bring more affordable housing to Piedmont.

Housing is a social determinant of health. Resources need to be more equitably distributed from high resource areas to low resource areas.



I believe housing cannot be resolved independently of other planning issues: surrounding commercial, retail, & public uses. The (welcome & necessary) major housing changes require a model and vision for each neighborhood, and in fact the entire city.

#### Do you have any suggestions for how Piedmont might solicit additional feedback on the Housing Element Update and encourage participation? (7)

Make sure all citizens are informed what new "affordable

Go door-to-door, schedule meetings during times that work for the most impacted. Respect family time, meal times, and holidays when scheduling meetings.

Continue to do what you are doing and encourage neighbors to bring in other neighbors.

Create an open book, competition of ideas from planners, architects and private developers (under planning supervision, fast)

Mail letters to all of the homeowners of Piedmont

Piedmont has generally an older generational makeup. Don't put their property values at risk

More outdoor distanced events.

Dear Kevin,

I want to congratulate you and Pierce on Thursday's Virtual Workshop. It was well planned, well executed and very informative. I would congratulate Rani Batra as well but do not have her email. Of the public zoom meetings about housing that I have attended, this meeting was by far the best. You should also be commended by your public outreach prior to the meeting. I have been to most of the meetings including City Council sessions and see mostly the same people at each event. Thursday, I saw neighbors that I had not seen before. Along the same lines, Claire Parisa's suggestion of holding a charrette planning meeting is an interesting one, particularly if it would attract a larger, more diverse audience. As Rani Batra, said at the beginning of the meeting, these are not going to be easy discussions. We should expect differences of opinion. Since the decisions made in the next year or so will effect Piedmonter's for decades, they should not be taken lightly and not without the widest range of community participation.

With respect to the use of ADUs, I think they can play an important part of Piedmont's housing strategy. The City has done a good job in encouraging both rent restricted and non rent restricted units. Unfortunately, the State removed one of the most powerful incentives for rent restricted units by eliminating the need for parking. Without the City's use of this incentive, I feel it will be much harder to convince homeowners to build low income units with a ten year deed restriction. I agree with PREC's Andy Madeira's opinion that it is more efficient to build a low income apartment probably on rezoned City land. At the end of the day, I suspect that the site will be Blair Park. There are access issues. As I recall, neighbors also filed a law suit about it's use several years ago.

The State is forcing Piedmont to plan for 587 units in a city that is virtually build out with the exception of parks and City buildings. Presuming that a low income apartment will be built somewhere, either Blair Park or other City land, there are still a lot of units to plan for including 92 moderate and 238 above moderate. It is with these units that I feel ADUs can play a large part. The City already has what I consider very attractive ADU sample design plans. In looking at my meeting notes, I wrote that the City has 30 ADU applications which would total 300 over the ten year projection. If this is the case (my notes may be wrong), it is a strong indication that they will be built and should be used to meet part of the above moderate component. The Piedmont community seems to be accepting ADUs as part of the housing mix, probably more than a new proliferation of fourplexes and duplexes throughout the City. Historically, Piedmont has always had ADUs, they just haven't used that term. As one drives through the City there are a number of units built above garages or attached to the main house as part of the original construction. Actually, some of these units could be included in the plan if they were identified and owners contacted to rent them. We need to think outside the box in order to meet the State mandates.



My opinion is that Piedmont should fulfill the RENA requirement with the least disruption to the City's existing housing stock while building community support. Using an accepted housing type that has been part of the City for one hundred years is one way of approaching this goal. Again, thank you for presenting such a well run and informative workshop. Sorry I didn't win the raffle.

Best,

Here are a couple of concerns I would like to see considered:

1) Will ADUs and JADUs add affordable housing to the city? How will this be ensured, to avoid them becoming simply Airbnb's or granny flats? How will building requirements take this into account (eg. high cost of new building vs manufactured units)?

2) What about parking? There are already neighborhoods grappling with parking congestion and overflows from nearby districts. Is the plan considering the parking needs generated by a) ADUs, b) changing a SF lot into a 2 plex or 4 plex, or c) building larger apartment buildings in our more commercial areas. It would be nice for the neighborhoods to know these things are being taken into consideration. That doesn't mean every ADU needs a garage, but what about ensuring the lot has enough parking area in a driveway before allowing still more driving adults to be added? Will approaches to parking requirements depend on proximity to transit, so we don't assume just because Piedmont is seen as a transit accessible high opportunity area that transit is a realistic option in all parts of the city.

3) I would like to see as much new housing as possible added to the Grand Ave area and the Highland commercial area, so that we are not accommodating all of our RHNA through ADUs and JADUs.

Thanks,

Can this affordable housing be restricted to Piedmont teachers and Piedmont City employees? A 2-bedroom apartment cannot accommodate a family. Currently, Piedmonters pay high taxes to support our own Police, Fire, other city services, etc. and, particularly, our excellent schools. How will these renters pay their fair share for these services?

I live on Moraga Ave. It already has buildings two deep.

Why not build in the land near the corporation yard, where the goats cleared the grass?

I just lost two oak trees- one 150 years old because of building over roots. Once you start housing in the old trees you are setting up either direct or indirect deforestation.

Street parking is impossible on Moraga and there really is no good public transit for Piedmont, especially for the elderly.

At this time in my life , I vote for the trees and high rises in the center of Piedmont so all Piedmont shares the consequences.

Mary Louise Morrison

PREC responded via the project email address and the full PREC document is included below:





### Policy Recommendations for Furthering Fair Housing in Piedmont

### I. <u>Executive Summary</u>

The City of Piedmont should take bold, creative action to enable a diverse population to call the city home. In order to affirmatively further fair housing and remedy our past and present exclusionary policies, the City's housing and zoning policies should be changed to further racial and socio-economic diversity. The City should encourage the construction of a variety of housing types, accessible to families of varying socioeconomic backgrounds and individuals at different stages of their lives.

Our zoning proposals can be summed up in three main concepts: *more density, more affordability,* and *everywhere*. In other words, Piedmont needs to change its zoning laws to make room for more housing, and to make affordable housing viable in all the different zones.

- Regarding *density* changes: the City should change its zoning regulations to create incentives and enable more housing, at a higher density encouraging "missing middle" or "gentle density" in the residential zones (A and E) and higher densities in the multifamily, commercial/mixed-use, and public zones (C, D and B, respectively).
- Regarding *affordability*, the City should promote housing affordability and diversity by allowing multifamily affordable housing throughout the different zones, and in private and publicly-owned land. This goal can be accomplished by *tailoring the policy to the different zones*.
- In the residential zones (A and E), the City can create incentives such as granting small-scale density bonuses or relaxing parking requirements to achieve units that are smaller, simpler (therefore "affordable by design"), or restricted to moderate income families.
- In the multifamily, commercial/mixed-use and public zones (C, D, and B, respectively), a similar goal could be accomplished by creating inclusionary housing requirements, or facilitating the construction of affordable housing developments, particularly in Zone B.

### II. Introduction

The PREC Housing Committee is a group of Piedmonters working with the wider community to embrace more inclusive housing in Piedmont. We believe that more housing can bring positive change to our city while contributing to alleviating the Bay Area's housing shortage.

We believe the City needs to reform its zoning regulations to create more housing opportunities, in general, and more affordable housing opportunities, in particular, throughout the City. This urgency stems from the need to meet our obligations under state law to

affirmatively further fair housing (AFFH) and adopt a Housing Element that the California Department of Housing and Community Development (HCD) certifies as compliant with state law. AFFH is a duty that:

"must be taken with the utmost diligence and cannot be ignored by any of us if it is to be successful. Together, we must ameliorate past actions that led to inequity. As decision-makers we must create land-use and funding policies to increase affordable housing in high-resource neighborhoods that have often been exclusionary and bring additional resources to traditionally under-resourced neighborhoods."<sup>1</sup>

In order to have a Housing Element that complies with state law and meets our Regional Housing Needs Allocation (RHNA), the City needs to create the conditions to produce substantially higher amounts of housing than in past cycles. Specifically, under its new RHNA, the City needs to identify sites where a total of 587 new housing units can be built - of which 163 need to be targeted to very low income households, 94 to low income households, 92 to moderate income households, and 238 to above moderate income households.<sup>2</sup> Failure to do so could subject the City to significant penalties and liability.

Beyond our obligations as a City under state law, zoning reform is also a moral obligation that stems directly from the city's past actions that enshrined and perpetuated racial segregation:

"Housing policy, program guidelines, and regulations were essential in creating current inequities, and they are equally important in both preventing further segregation and concentration of poverty, as well as increasing access to opportunity.<sup>3</sup> In order to ameliorate past actions that led to inequity, decision-makers must create land-use and funding policies to increase affordable housing in high resource neighborhoods that have often been exclusionary (explicitly or in effect of costs and zoning policies)....<sup>\*4</sup>

Piedmont has acknowledged this obligation, in Resolution No. 60-2020, approved on August 3, 2020, in which it pledged to address "historical racism in Piedmont and to examine existing systems through an anti-racist lens," including a commitment to "review and revise its

<sup>1</sup> California Department of Housing and Community Development, <u>Affirmatively Furthering Fair Housing</u> <u>Guidance</u>, p. 2.

<sup>2</sup> See <u>https://www.piedmontishome.org</u>

<sup>3</sup> Numerous studies have shown how restrictive and exclusionary housing policies have led to residential segregation and increased inequality, at the national, regional, and local levels. For example, see Richard Rothstein, *The Color of Law: A Forgotten History of How Our Government Segregated America* (2017); University of California Othering and Belonging Institute, *Single-Family Zoning in the San Francisco Bay Area: Characteristics of Exclusionary Communities* (2020)

https://belonging.berkeley.edu/single-family-zoning-san-francisco-bay-area and Racial Segregation in the San Francisco Bay Area (2020) at

<u>https://belonging.berkeley.edu/racial-segregation-san-francisco-bay-area-part-5</u>; Nick Levinson and Marta Symkowick, *After Dearing: Residential Segregation and the Ongoing Effects on Piedmont*, at <u>https://piedmontexedra.com/2020/10/after-dearing-residential-segregation-and-the-ongoing-effects-on-piedmont</u>

<sup>4</sup> California HCD, <u>Affirmatively Furthering Fair Housing Guidance</u>, p. 6.

policies, procedures, ordinances, values, goals, and missions through an anti-racism lens to foster an unbiased and inclusive environment."<sup>5</sup>

We offer these policy recommendations to help the City meet our RHNA, to advance fair housing, and, in the spirit of Resolution No. 60-2020, to make Piedmont's policies and regulations more inclusive.

In a nutshell, we believe the City needs to embrace more housing, and make affordable housing viable, everywhere. We need bold and creative action and a multi-pronged approach to housing in Piedmont, to allow a diverse population to call Piedmont home. Specifically, to affirmatively further fair housing, remedy our past and present exclusionary policies, and meet the spirit of Resolution No. 60-2020, City policies should, first and foremost, further racial and socio-economic diversity. In addition, the City should encourage the construction of a variety of housing types, accessible to families and individuals at different stages of their lives – such as youth, single adults, young couples, families, the elderly, the disabled, etc.

At the same time, we believe that this is possible while *preserving the character of our community, its amenities and quality of life.* We can do this through thoughtful, context-appropriate and nuanced zoning reform, and the use of objective standards and regulations to foster housing development that, while denser, is still compatible with the surrounding area, and maintains design quality.

#### III. Proposed Zoning Changes

**A. General goals:** Enact changes to the Planning Code to enable the construction of more housing, and specifically, more diverse and affordable housing, throughout the City. The City should promote housing affordability by allowing multifamily affordable housing developments *both on privately owned and city land*, by encouraging "missing middle" or "gentle density" housing types on residentially zoned lots and housing that is affordable by design. In addition, the City should use policy tools to promote diversity and affordability, including exploring the creation of an inclusionary housing requirement for larger multifamily projects.

From HCD's <u>AFFH Guidance, "Examples of AFFH Actions"</u>: "New Housing Choices and Affordability in Areas of Opportunity means promoting housing supply, choices and affordability in areas of high opportunity and outside of areas of concentrated poverty. Examples include: Zoning, permit streamlining, fees, incentives and other approaches to increase housing choices and affordability (e.g., duplex, triplex, multifamily, accessory dwelling units, transitional and supportive housing, group homes) in high opportunity areas....[and] Inclusionary requirements." (p. 72).

**B. General vision / strategy**: Assuming the City chooses to keep its current zones, we think it should **consider changes to permitted and conditional uses within** all of the existing zones, amend the zoning controls throughout the City to permit **higher density**, and craft

<sup>&</sup>lt;sup>5</sup> <u>https://www.ci.piedmont.ca.us/common/pages/DisplayFile.aspx?itemId=16929873</u>

nuanced zoning controls, to incentivize more housing to be developed, and *especially more affordable housing*.<sup>6</sup> Specifically:

- Allow for "gentle density" in Zones A and E, by changing the minimum lot sizes in these zones to ~4,000 sf and ~10,000 sf, respectively, and by allowing ~2–6 and ~4–8 dwelling units per lot<sup>7</sup>;
- 2. Permit affordable multifamily residential uses in Zone B;
- 3. Increase the allowed density of multifamily residential uses in Zones C and D to make building multifamily housing financially feasible, and remove the conditional use requirement for multifamily housing in Zone D;
- 4. Explore adopting inclusionary requirements for multifamily housing developments in Zones C and D;
- 5. Explore incentives to create housing that is "affordable by design" or restricted to very low, low and moderate income households in Zones A and E.

#### C. Proposed Zoning Amendments, by Zone:

- 1. Zone A Single Family Residential (Division 17.20).
  - Change the name from "Single Family Residential" to "Residential";
  - Reduce minimum lot sizes from 8,000 to ~4,000 sf, or less<sup>8</sup>;
  - Allow ~2–6 units as principally permitted uses, depending on:
    - Lot size and characteristics (for example, corner lots or "through" lots have more street frontage and access, and therefore may be more suitable for more units), and depending on incentives to achieve desired results, such as:
      - The creation of smaller, "affordable by design" units: implement a sliding scale floor area ratio (FAR), or allow

<sup>&</sup>lt;sup>6</sup> This proposal focuses on amending the zoning controls in all the different zones, to achieve these goals. An alternative approach would be to create an Affordable Housing Overlay, to create incentives for affordable housing throughout the City, and pair it with other amendments to increase density. For an example of a recent affordable housing overlay, see Harvard University, Joint Center for Housing Studies, *What Can We Expect From Cambridge's New Affordable Housing Overlay?*, <u>https://www.ichs.harvard.edu/blog/what-can-we-expect-cambridges-new-affordable-housing-overlay</u>

<sup>&</sup>lt;sup>7</sup> Please note that all numeric standards proposed in this document are necessarily approximations, since we have not had the time or resources to do exhaustive research on this. However, they are informed suggestions, based on comparable uses in neighboring jurisdictions.

<sup>&</sup>lt;sup>8</sup> Given that 78% of lots in Zone A already are less than the minimum lot size, a change to this requirement would in practice serve to "clean up" the Code to better reflect current conditions, and effectuate a moderate change on physical development on the ground.

increased heights, to achieve creation of smaller units (as in Portland and Cambridge)<sup>9</sup>;

- Make sure that objective design standards do not impose excessive costs on homeowners, and instead facilitate housing production and affordability;
- The creation of permanently-restricted affordable units: include incentives for affordable housing such as increased height allowances and density bonuses. For example, allow up to 6 units if a certain percentage of the units are affordable (as in Portland and Cambridge).
- Allow subdivisions of current single family homes to multi-unit buildings consistent with the number of units permitted by the zoning (~2–6, per the bullet point above);
- Consider enabling lot mergers to allow small multifamily developments (~12 units) in some sites. Consider conditioning the mergers on the incorporation of affordability parameters in the development either "affordable by design" units or **inclusionary housing**; see below.
- Increase maximum allowable height from 35 to ~40-45 feet, to provide flexibility to build new multi-unit buildings.

#### 2. Zone B – Public Facilities (Division 17.22).

- Change name from "Public Facilities" to "Civic Facilities"<sup>10</sup>;
- Allow affordable multi-family residential uses. Note that single-family residential uses are already allowed (see section 17.22.020.A) and that emergency shelters, supportive housing or transitional housing are already allowed (see section 17.22.020.F), so this is just an intensification of currently permitted uses;
- Adopt density and building limits sufficient to facilitate the development of affordable multifamily housing projects.

<sup>10</sup> The State has enacted a series of laws to encourage local jurisdictions to consider affordable housing uses in public sites. See, for example, California Department of Housing and Community Development, *Public Lands for Affordable Housing Development*, at

<u>https://www.hcd.ca.gov/community-development/public-lands-for-affordable-housing-development.shtml</u>; Metropolitan Transportation Commission, *Affordable Housing Opportunities on Public Lands*, <u>https://mtc.ca.gov/planning/housing/affordable-housing-opportunities-public-lands</u>

<sup>&</sup>lt;sup>9</sup> See The Terner Center, *Past Webinar, The -Plex Paradox: Writing the Code to Undo Single-Family Zoning*, at

https://ternercenter.berkeley.edu/blog/upcoming-webinar-the-plex-paradox-writing-the-code-to-undo-singl <u>e-family-zoning/;</u> see

https://www.jchs.harvard.edu/blog/what-can-we-expect-cambridges-new-affordable-housing-overlay

#### 3. Zone C – Multi-Family Residential (Division 17.24).

- Reduce the minimum lot size to ~5,000 sf.<sup>11</sup>
- Increase the height to ~65 ft.
- Permit lot mergers to enable bigger developments, considering:
  - Whether the project includes a diversity of units and units that are "affordable by design" and
  - **o** Whether the project includes affordable units.
- Increase density from 12–21 units / acre to ~54–72 units / acre, at a minimum.<sup>12</sup>
- Explore including a requirement that developments over a certain size include a certain percentage of permanently restricted affordable units. (See below, **Inclusionary Requirements**).

#### 4. Zone D – Commercial and Mixed Use (Division 17.26).

- Currently the controls for Zone D that are applicable to residential uses are more restrictive than Zone C. Only single-family residences are principally permitted, and all other residential uses are subject to a conditional use (CU) requirement, and at a very low density.
- These controls should be substantially amended to reflect current best practices in mixed use, infill development.
- At a minimum, we should remove the CU for multifamily housing in these districts, and change the density controls to permit as much density as in Zone C, with a proposed height of 65 feet and a proposed density of ~52–74 units / acre, at a minimum, as described above.
  - o Permit lot mergers to enable bigger developments, considering:

<sup>&</sup>lt;sup>11</sup> For comparison, consider that in San Francisco lot mergers resulting in lots greater than 5,000 sf require a CU.

<sup>&</sup>lt;sup>12</sup> 12-21 units / acre is the density currently permitted in Zone C. It is the equivalent to minimum density of "1 unit per each 3,600 sf of lot area and not to exceed one unit per 2,000 sf of floor area." (See Section 17.24.020.B). The proposed density of 54-72 units / acre is the equivalent of a density of 1 unit for every 800 sf of lot area to 1 unit for every 600 sf of lot area. This recommendation was derived from low and moderate density multifamily residential units in San Francisco. (See San Francisco Planning Code, Section 209.2, especially RM1 (Residential, Mixed Districts, Low Density) and RM1 (Residential, Mixed Districts, Moderate Density)). It is also similar to well-accepted density estimates used by regional agencies when they research housing reform, for example MTC, in *Affordable Housing Opportunities* at p. 2. However, we note that *Piedmont's Draft Multifamily Standards and ADU Incentives* has tested a density of 80 du/acre, which is slightly higher. PREC supports a higher number, and believes the City should embrace a figure that makes projects financially feasible, including evaluating the feasibility of adding an inclusionary fee to multi-family housing in zones C and D.

- o Whether the project includes a diversity of units and units that are "affordable by design" and
- o Whether the project includes affordable units.
- Explore adding a requirement that developments over a certain size include a certain percentage of permanently restricted affordable units. (See below, **Inclusionary Requirements**).

#### 5. Zone E – Estate Residential (Division 17.28)

- Consider changing the name and intent.
- Change the minimum lot size from 20,000 to ~10,000 sf.
- Allow ~4–8 units as principally permitted uses, depending on:
  - Lot size and characteristics (for example, corner lots or "through" lots have more street frontage and access, and therefore may be more suitable for more units), and depending on incentives to achieve desired results, such as:
    - The creation of smaller, "affordable by design" units: implement a sliding scale floor area ratio (FAR), or allow increased heights, to achieve creation of smaller units (as in Portland);
    - Make sure that objective design standards do not impose excessive costs on homeowners, and instead facilitate housing production and affordability;
    - The creation of permanently-restricted affordable units: include incentives for affordable housing such as increased height allowances and density bonuses. For example, allow up to 6 units if X% of the units are affordable (as in Portland).
- Consider enabling lot mergers to allow small multifamily developments (~16 units) in some sites. Consider conditioning the mergers on the incorporation of affordability parameters in the development – either "affordable by design" units or inclusionary housing; see below.
- Increase height from 35 to ~40–45 feet, to provide flexibility to build new units.

### IV. Other Legislative and Policy Changes

A. Identify, make available, and entitle a municipally-owned site for the development of a multifamily 100% affordable housing development using Measure A1 funds. See our article, <u>"Piedmont Should Tap Its \$2.2 Million Allocation of County Bonds for</u> <u>Multifamily Affordable Housing</u>" in the *Piedmont Exedra*.<sup>13</sup>

From HCD's <u>AFFH Guidance, "Examples of AFFH Actions"</u>: "Developing multifamily housing opportunities." (p. 72)

#### B. Consider adoption of an Inclusionary Housing Ordinance.

- The ordinance would apply to multifamily housing developments over a certain size threshold (~15 units?) and would require that a certain percentage of the units be affordable. Ordinances of this kind are used throughout California and there are many models to draw from, and many years of experience to learn from.
- These units would be restricted under a long-termNotice of Special Restrictions recorded against title.
- The City would have to create mechanisms to administer the units created by this ordinance establish affordability thresholds, application processes, etc.
- Owners would have the ability to pay a fee instead of building the units on site this "affordable housing fee" would be paid to the City and maintained by the City in a separate account, for the purposes of creating more affordable housing units in the City.

## C. Form a Piedmont Community Land Trust or partner with an existing local land trust.

• Using funds from the inclusionary housing program, work with a community land trust to acquire and redevelop ~10 homes into -plexes or homes + ADUs to create permanently (deed-restricted) affordable rental and homeownership opportunities, with the goal of converting a certain percentage of Piedmont's 3900 units to 2-4 affordable units.

From HCD's <u>AFFH Guidance, "Examples of AFFH Actions"</u>: "Encouraging collaboration between local governments and community land trusts as a mechanism to develop affordable housing in higher-opportunity areas" (p. 72-73).

D. **Create a Piedmont Housing Trust Fund** that is funded through the affordable housing fees and private and public contributions to support the development and operation of affordable housing.

From HCD's <u>AFFH Guidance, "Examples of AFFH Actions"</u> in High-Opportunity Areas: "Target housing creation or mixed income strategies (e.g., funding, incentives, policies and programs, density bonuses, land banks, housing trust funds)." (p. 72)

<sup>&</sup>lt;sup>13</sup>https://piedmontexedra.com/2021/08/commentary-piedmont-should-tap-its-2-2-million-allocation-of-coun ty-bonds-for-multifamily-affordable-housing

From <u>California HCD</u>: "A Local or Regional Housing Trust Fund is required to be a public, joint public and private, or charitable nonprofit organization organized under Section 501(c)(3) of the Internal Revenue Code, which was established by legislation, ordinance, resolution (including nonprofit articles of incorporation), or a public-private partnership organized to receive specific public, or public and private, revenue to address local housing needs. The key characteristic of a Local Housing Trust Fund is that it receives Ongoing Revenues from Dedicated Sources of funding sufficient to permit the Local Housing Trust Fund to comply with the requirements of the Program. Local and Regional Housing Trust Funds must comply with requirements set forth in the regulations and guidelines in order to be eligible to submit an application."

See also: <u>https://housingtrustfundproject.org/</u>

- E. **Enact housing preservation measures** to deter the conversion of multi-family housing to single-family housing. For example, this could entail requiring a conditional use permit to merge units or requiring a significant fee to merge units.
- F. **Change Parking Requirements in all the zones**, from requiring a minimum amount of parking per development, to requiring maximum parking ratios. This would lower the costs to develop housing, and help create units that are more affordable, or "affordable by design." Many jurisdictions have transitioned to parking maximum requirements, thus gradually shifting towards less parking, and a more efficient use of the public right of way. Furthermore, this aligns with the state's and the City's climate goals, as expressed in the Climate Action Plan, and helps promote safe use of the city's streets for all modes of transportation.

### V. <u>References</u>

California Department of Housing and Community Development, <u>Affirmatively Furthering Fair</u> <u>Housing: Guidance for All Public Entities and for Housing Elements (published April 2021)</u>

California Department of Housing and Community Development, *Public Lands for Affordable Housing Development*, at

https://www.hcd.ca.gov/community-development/public-lands-for-affordable-housing-development.shtml

City of Piedmont, Piedmont is Home, https://www.piedmontishome.org

Harvard University, Joint Center for Housing Studies, *What Can We Expect From Cambridge's New Affordable Housing Overlay?*,

https://www.jchs.harvard.edu/blog/what-can-we-expect-cambridges-new-affordable-housing-ove rlay

Levinson, Nick, and Symkowick, Marta, *After Dearing: Residential Segregation and the Ongoing Effects on Piedmont*, at

https://piedmontexedra.com/2020/10/after-dearing-residential-segregation-and-the-ongoing-effects-on-piedmont

Metropolitan Transportation Commission, *Affordable Housing Opportunities on Public Lands*, <u>https://mtc.ca.gov/planning/housing/affordable-housing-opportunities-public-lands</u>

Rothstein, Richard, *The Color of Law: A Forgotten History of How Our Government Segregated America* (2017)

University of California, Othering and Belonging Institute, *Single-Family Zoning in the San Francisco Bay Area: Characteristics of Exclusionary Communities* (2020) <u>https://belonging.berkeley.edu/single-family-zoning-san-francisco-bay-area</u> and *Racial Segregation in the San Francisco Bay Area* (2020) at <u>https://belonging.berkeley.edu/racial-segregation-san-francisco-bay-area-part-5</u>

The Terner Center, *Past Webinar, The -Plex Paradox: Writing the Code to Undo Single-Family Zoning*, at

https://ternercenter.berkeley.edu/blog/upcoming-webinar-the-plex-paradox-writing-the-code-to-undo-single-family-zoning/

This page is intentionally blank

## **COMMUNITY WORKSHOP #2 SUMMARY**

Format: Zoom Virtual Meeting | March 24, 5:30-7:00pm

The purpose of the Housing Element Update Community Workshop #2 was to provide an update on the Housing Element process and next steps, introduce the Balancing Act tool, and provide a forum for community participants to ask questions and give feedback on user experience and functionality of Balancing Act. The main meeting focus was a hands-on interactive experience for the public and an overview of the general considerations and trade-offs associated with creating a balanced housing plan. Feedback received will inform the further development of the tool and help guide the preparation of the Housing Element Update.

The community workshop was held virtually via Zoom on Thursday, March 24, 2022, from 5:30-7:00 p.m. and was facilitated by City staff and the consultant team (Lisa Wise Consulting, Inc. and Plan to Place). The meeting agenda and presentation were posted prior to the meeting. Approximately 75 members of the public attended. The meeting agenda is outlined below:

- 1. Welcome & Introductions
- 2. Recap of Community Workshop #1
- 3. Housing Element Progress Updates
- 4. Balancing Act Overview and Activity
- 5. Conclusion and Next Steps

The slides from the March 24th workshop presentation are posted to the project website: <u>piedmontishome.org</u>.

#### ATTENDANCE

Meeting participants: approximately 75 attendees

#### **City Staff**

- Kevin Jackson Planning and Building Director
- Pierce Macdonald– Senior Planner

#### **City Officials**

- Teddy Gray King Mayor
- Rani Batra Chair of Planning Commission, and Chair of Housing Advisory Committee

#### **Consultant Team**

- Lisa Wise Consulting, Inc. David Bergman, Kathryn Slama, Stefano Richichi
- Plan to Place Dave Javid, Paul Kronser, Rachael Sharkland

#### **Balancing Act**

• Chris Adams



#### WORKSHOP SUMMARY

Dave Javid from Plan to Place, Planning Director Kevin Jackson, and Mayor Teddy Gray King opened the meeting by welcoming attendees, introducing the City and Consultant Team, giving an overview of the agenda, and opening the demographic live poll (results provided below). The following is a summary of the live demographic poll that was administered at the beginning of the meeting.

## Demographic Poll (Results based on participants at the meeting. Full results can be found in Appendix 1)

- 1. Where do you live?
  - 87% live in Piedmont
  - 11% live in Alameda County but not Piedmont
  - 3% live outside of Alameda County
- 2. Where do you work?
  - 44% work In Piedmont (including remote work)
  - 13% do not work Piedmont, but in Alameda County
  - 16% work outside Alameda County
  - 27% are retired

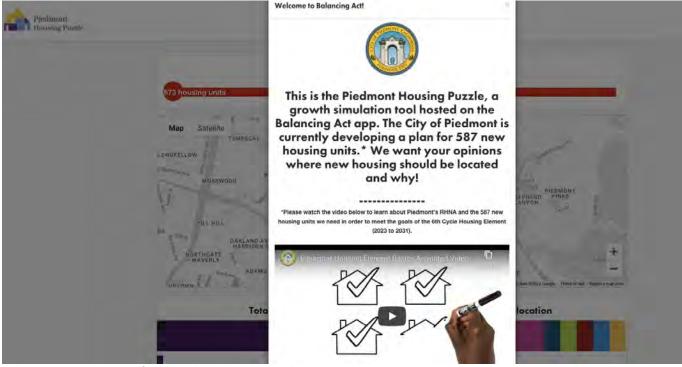
#### 3. Which of the following describes why you decided to attend tonight's workshop?

- 40% want to know more about the Housing Element update process
- 2% want to know more about obtaining housing in Piedmont
- 37% want to support more housing development in Piedmont
- 22% are concerned about more housing development in Piedmont
- 4. Have you participated in other Housing Element events?
  - 85% yes
  - 15% no
- 5. What is your current housing situation?
  - 91% own a home
  - 7% rent a home
  - 2% live with family/friends
- 6. What type of housing do you live in?
  - 96% live in a house
  - 4% live in an apartment
- 7. Please indicate which of the following do you identify with (select all that apply).
  - 6% Hispanic or LatinX
  - 12% Black, Indigenous, or Person of Color
  - 6% Household with 5+ persons
  - 44% Person of age 62 or older
  - 2% Veteran
  - 28% Don't identify with any of these categories
  - 2% Prefer not to answer
- 8. Which bracket best describes your household income?
  - 2% Less than \$41,000



- 7% \$68,501 to \$109,600
- 11% \$109,601 to \$150,700
- 80% \$150,701 or more

After the poll closed, Dave Javid gave a recap of the December 2, 2021 workshop, including a summary of the December demographic polling results. Kathryn Slama from Lisa Wise Consulting, Inc. (LWC) gave a brief presentation on Housing Element updates including a review of Housing Element components, schedule, and next steps. After the presentation, Kevin Jackson reiterated the intention of the workshop to explore community preferences and the functionality of the Balancing Act tool, and introduced Balancing Act Founder and President, Chris Adams. Chris gave a brief presentation on the background and purpose of the Balancing Act tool and then guided workshop participants through an interactive demonstration. The chat feature was open for the duration of the meeting. During the Balancing Act overview and activity, verbal and chat questions/ comments were encouraged. Notetakers from the project team recorded the verbal questions, comments and answers from the project team when provided.



Balancing Act Landing Page for the Piedmont Housing Puzzle

#### PUBLIC COMMENT AND QUESTION SUMMARY

This summary below paraphrases chat comments and questions into major themes. City and consultant team responses provided during the meeting are in *italics*. A full transcript of the chat comments is included in Appendix 2.

#### **CHAT COMMENTS & QUESTIONS**

#### **Balancing Act Functionality**

- Does the tool differentiate between affordable and market-rate sites?
- How do you submit a plan?
  - In order to submit, a user must reach 587 housing units. You can share and save your work and come back to it.

#### Meeting format and feedback

- Desire for greater community engagement and participation.
- Desire for two-way communication between City staff and community.
- Will there be a later meeting at which results will be shared and discussed?
  - Yes, the results will be shared at the Planning Commission meeting in May.

#### Strategy and approach to site selection

- How is this not redlining?
- What is the unit size that was used in the unit/acre density examples?
- The residents of Piedmont with resources are pushing housing development into less resourced areas.
- How can a parking lot for a church and school be an eligible site?
  - The Housing Element would establish policies that, for example, would enable Zion Church or other religious institution to design a housing development that meets their needs.

#### VERBAL COMMENTS & QUESTIONS

#### **Balancing Act Tool Functionality**

- This is an extensive exercise, are we just learning about the tool at tonight's meeting?
  - Yes, you are just learning about the tool. The plan can be saved and completed after tonight's meeting.
- Is there a place to add comments in the tool?
  - Yes, and just a reminder this is not the only way to submit comments; the primary way is to leave comments on the draft Housing Element, once the draft is released in early April.
- How realistic are the unit numbers that the tool is assuming sites can accommodate?
  - If they are already built with a use that is a constraint, so in this exercise the City is looking at what could be accomplished with increased density. But the City recognizes that with this tool there is excess capacity, and you can add more units than what is needed for the Housing Element. The exercise is more about providing the user with an understanding of the challenges, trade-offs, and constraints.
- Can the Draft Housing Element be incorporated into this tool so we can have a realistic starting point?



• In terms of the tool's functionality, the City will determine if that's possible. The draft Housing Element Site Inventory incorporates considerations that aren't linked to the Balancing Act tool (such as income classification). Balancing act is intended to be a generalized simulation of the possible array of sites that have been considered. The City did not use Balancing Act to create the site inventory. The draft Housing Element will be ready for public review and comment in April

#### Rezoning

- Why aren't we considering rezoning?
  - The City Charter requires a ballot measure and vote to change zoning boundaries, although Balancing Act simulates unit counts that would require changes to development standards.
- Why aren't we considering more density in single-family (A&E) zones?
  - Rezoning means reclassification, which requires voter approval in Piedmont. It is possible to keep the boundaries the same, but increase density for residential areas, if consistent with the General Plan. Additionally, state law allows for the production of housing units on single-family properties without any rezoning. The sites shown in the Balancing Act tool were crowd-sourced and then "reality-checked" to reflect plausible alternatives.
- Is the City considering increasing allowable densities beyond SB 9?
  - In terms of increased density, the City is considering a variety of tactics. The City is rethinking how to accommodate the units and requirements in terms of what is realistic for specific sites.

#### Site Selection

- How can a parking lot associated with a school be used for housing?
  - The constraints of reusing a school parking lot would need to be considered and addressed with programs before a site was included in the sites inventory in the Draft Housing Element. City will be discussing the sites, and community identified constraints, more directly during the site inventory review, which is part of the housing element update (coming out in early April).
- Why isn't EBMUD being considered?
  - The City has been in conversation with the utility, and EBMUD will not make their sites available for reuse as housing during the 6<sup>th</sup> Cycle.
- Is it realistic to develop the proposed sites?
  - HCD feasibility determination isn't straightforward, and relies on regional trends in redevelopment into residential uses. HCD is not requiring a proforma to determine financial feasibility of redevelopment for site eligibility.

#### RHNA

- Does putting RHNA units in highly impacted areas comply with AFFH, especially regarding high opportunity sites?
  - The Draft Housing Element will include a section describing how the plan meets the City's obligation to affirmatively further fair housing (AFFH). Note that all of Piedmont is considered a High Opportunity area, and any housing in Piedmont would be placing households in areas of high opportunity.



#### **Housing Element Process and Implications**

- What are the tax ramifications of this process?
  - The City is not required to build housing, it is the City's obligation to put policies in place that facilitate the development of housing through the Housing Element. In general, the housing element anticipates that the private sector will provide the housing indicated in the plan. What is the fiscal impact on the General fund accounts? This will be part of future analysis. Keep in mind that whether it is a deficit or surplus depends on what type of units are produced. The break-even point in a typical California city is estimated to be \$450k per unit, but Piedmont is a high service city so the cost is likely more than that.
- When will we get a chance to talk about tangible results and outcomes of the Housing Element and if we'll be able to come together as a community?
  - The City has designed the next three months to be an iterative process; the draft Housing Element is coming out in April to keep things moving and so we can assess how realistic development is, considering all of the constraints. The April draft is preliminary, and it will be up for public review. Feedback from this Balancing Act tool will be analyzed concurrently with comments on the Housing Element Draft. We encourage comments on the draft itself, and there are 3 upcoming community events. Make your voice heard at Housing Advisory Committee, Planning Commission, and City Council meetings. All comments will be collected and considered in the City's revisions, which will then sent to the HCD for review.

Planning & Building Director Kevin Jackson and Kathryn Slama of LWC noted next steps and upcoming meetings including release of the draft Housing Element in April, the Housing Advisory Committee meeting on April 19, the Planning Commission meeting on May 12, and a City Council meeting in June 2022. All information received through Balancing Act will be compiled and provided in the Planning Commission staff report for the meeting scheduled for May 12, 2022.

Chair Batra gave closing remarks, noting that Housing Element discussions can seem abstract and technical, but interactive tools like Balancing Act can help community members break down complex issues. She noted, "...these visual and interactive tools are helping us understand what growth might look like in reality. I think the draft Housing Element update will bring this further into focus. We can all look forward to seeing the public review draft of the Housing Element and then being able to engage together on it at three different public forums." Chair Batra closed the meeting by thanking participants and urging them to help spread the word, stating, "It is going to take all of us to make room for more housing in Piedmont."





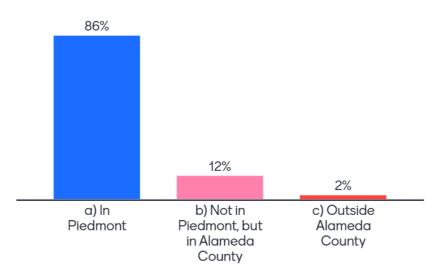
Piedmont Housing Puzzle Interactive Interface



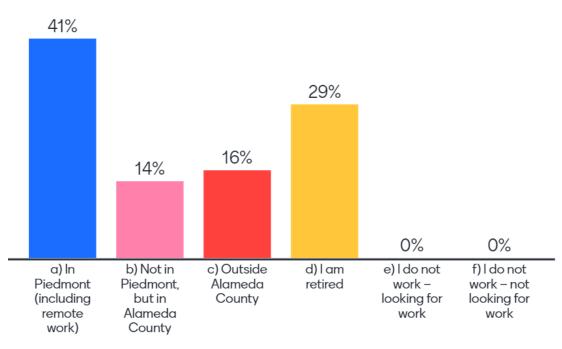
## Appendix 1

## **DEMOGRAPHIC LIVE POLL RESULTS**

### 1. Where do you live?

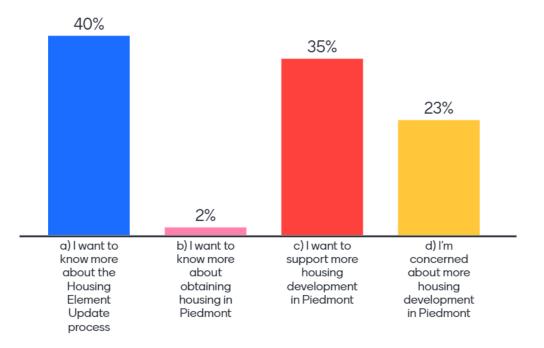


### 2. Where do you work?

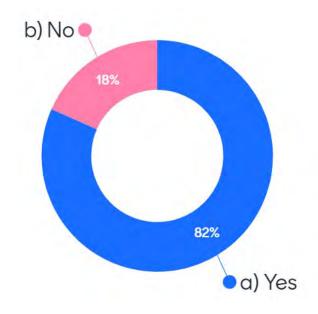




3. Which of the following describes why you decided to attend tonight's workshop? (select all that apply)

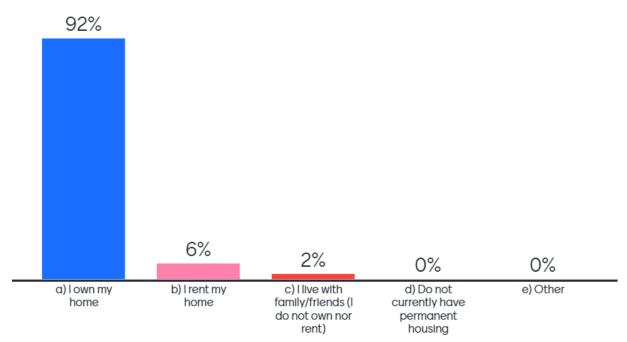


### 4. Have you participated in other Housing Element events?

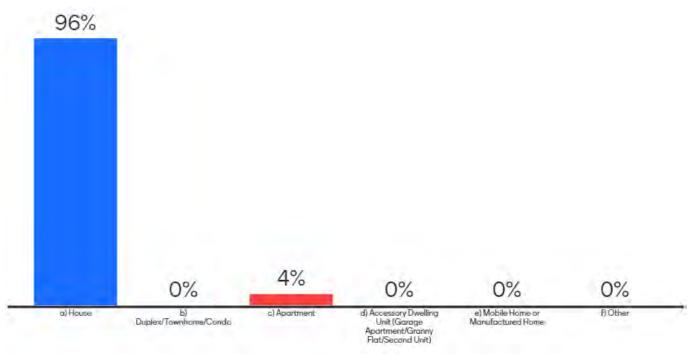




### 5. What is your current housing situation?

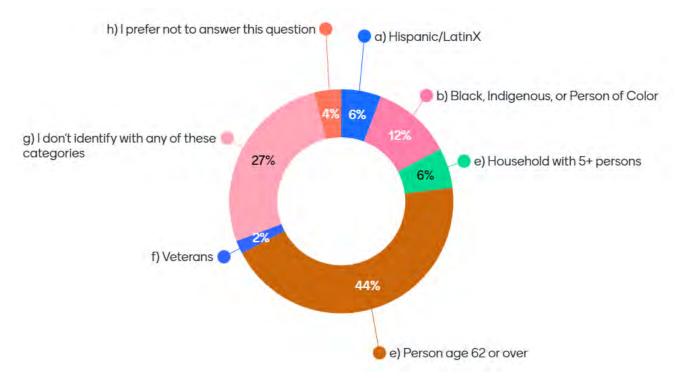


## 6. What type of housing do you live in?

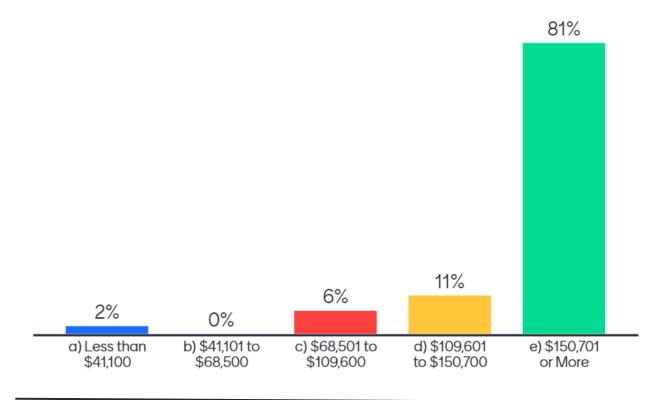




# 7. Please indicate one or more of the following categories with which you identify.



### 8. Which bracket best describes your household income?





## <u>Appendix 2</u>

### CHAT TRANSCRIPTION

City staff chat comments and City staff responses to participants' questions are italicized. Spelling/ grammar errors were corrected.

Dave Javid: Hi all, we'll get to verbal comments after the demo, if you have any questions now please feel free to use this CHAT function.

Can you explain how to access the tool? Also, does the tool differentiate between affordable housing development sites and market rate sites?

Pierce Macdonald: *They will give the link soon.* 

Hi! Why aren't we considering rezoning other areas?

Is there a maximum # at each location?

Doesn't seem active on my phone

Thanks for setting up this tool and meeting. I have to leave but have the link and will explore the tool over the weekend (I believe it says it's open until May 1?)

Does it block placement of puzzle pieces based on current density or is not capped?

Could you show the "i" icon for Corpus Christi please?

Will there be a later meeting at which results will be shared and discussed?

Est unit size to be considered a unit?

Pierce Macdonald: We don't have an estimated unit size yet. Are you referring to the photos of the building examples?

What is the smallest unit allowed to be considered a unit?

What is the unit size that was used in the unit/acre density examples you provided for illustrations?

Pierce Macdonald: It is a range of unit sizes. This is an important discussion point for the objective design standards.

Pierce Macdonald: Yes, the results will be shared at the Planning Commission meeting in May.

Zion Lutheran Church comprises a church a school and a parking lot that is used as the school playground. Where does the housing plan expect to build housing on that site?

Pierce Macdonald: The photos of the different building densities use a variety of unit sizes and number of bedrooms.

Pierce Macdonald: There are approximately 50 people using the app - that is great news!

Pierce Macdonald: *If anyone is having trouble accessing the Piedmont Housing Puzzle, please let me know and we can provide assistance.* 



Pierce Macdonald: *In order to submit, a user must reach 587 housing units.* You can share and save your work and come back to it. Save and share your work button is just below the "Submit" button.

Pierce Macdonald: Please take the opportunity to use the Piedmont Housing Puzzle and submit your housing plan and comments by May 1, 2022!

What document from HCD specifically prohibits counting future SB9 and ADUS from counting toward the RHNA? I have contacted HCD and was told that they're working on that question, also two other jurisdictions were contacted, and they did not know either.

Pierce Macdonald: Information about the HCD requirements for projecting future growth based on the average rate of production in the past will be discussed in the draft Housing Element later in April 2022.

Sorry, but I am looking for a document from HCD as the authority. Not from a local opinion.

Pierce Macdonald: The Housing Element would establish policies that would enable Zion Church to design a housing development that meets their needs.

BTW, there's no sb9 history



## <u>Appendix 3</u>

### **Community Feedback**

Dear Pierce and Kevin,

Thank you for hosting the Housing Element workshop last evening. I'm writing to request that future community engagement sessions on the Housing Element allow **greater opportunity for community dialogue and input.** While last night's event was very informative, by the time we heard the various introductions, did the online polling, and were introduced to the Piedmont Puzzle, there was about 15 minutes left for a handful of questions and comments from the audience--not enough time to allow for any meaningful exchanges among participants. I hope that future Housing Element workshops will allow significantly more time for open and robust community dialogue, even if it requires the events to be longer.

Additionally, I would like to add my support to one of the comments last night: I hope that the City's draft Housing Element will include a recommendation to **increase allowable density in Zones A to 2-6 units per lot (depending on the size of the lot) and in Zone B to 4-8 units per lot (depending on the size of the lot).** This does not seem to be a strategy contemplated in the Pledmont Puzzle assumptions, but it is among the key policy changes that PREC's Housing Committee presented in the <u>Housing policy recommendations</u> that we sent to you in November 2021.

Thank you for accepting this feedback, and for all your work related to the Housing Element.



## Section E.5

# HOUSING ELEMENT UPDATE HOUSING ADVISORY COMMITTEE #2 SUMMARY

Format: Zoom Virtual Webinar | April 19, 5:30-8:00pm

The purpose of the Piedmont Housing Element Update community event at the Housing Advisory Committee (HAC) meeting on April 19, 2022, was to present key findings and recommendations of the Draft 6<sup>th</sup> Cycle Housing Element and provide a forum for feedback and discussion from the members of the HAC and the general public. Feedback received will be considered by the Planning Commission and City Council in making their recommendation to submit the Draft Housing Element to the Department of Housing and Community Development (HCD) in this summer of 2022.

The HAC meeting was held virtually via Zoom Webinar on Tuesday, April 19, 2022, from 5:30-8:00pm. City staff and the consultant team (Lisa Wise Consulting, Inc. and Plan to Place) facilitated the meeting. The agenda was posted April 14, and the staff report was posted April 15, 2022, prior to the meeting. The presentation slides are posted to the project website: <u>piedmontishome.org</u>. Approximately 30 members of the public attended. The meeting agenda is outlined below:

- 1. Welcome, Introductions, & Housing Element Overview
- 2. Findings: Constraints Assessment
- 3. Overview of Available Sites Inventory
- 4. Fair Housing Goals, Policies, and Programs
- 5. Public Comment
- 6. Wrap Up and Next Steps

#### ATTENDANCE

Meeting participants: approximately 30 attendees

#### **City Staff**

- Kevin Jackson Planning and Building Director
- Pierce Macdonald– Senior Planner
- Mark Enea Administrative Assistant

#### **Housing Advisory Committee**

- Rani Batra Chair
- June Catalano
- Jane Lin
- Claire Parisa
- Justin Osler (not present)

#### **Consultant Team**

- Lisa Wise Consulting, Inc. (LWC) David Bergman, Kathryn Slama, Stefano Richichi
- Plan to Place Paul Kronser, Rachael Sharkland



#### WORKSHOP SUMMARY

Chair Rani Batra brought the meeting to order, welcomed public attendees, and explained the purpose of the meeting. The City moderator, Administrative Assistant Mark Enea, then gave an overview of the format of the meeting, including the protocol for the public comment section. Kathryn Slama (LWC) and David Bergman (LWC) began the presentation with a high-level review of the Housing Element, including background, components, document organization, a summary of public outreach to date, and project FAQs. Following the overview, the presentation was organized into three sections: 1) findings from the Constraints Assessment; 2) overview of Available Sites Inventory; and 3) Fair Housing goals, policies, and programs. After each section concluded, time was given to the HAC members to offer comments and ask clarifying questions. City staff and the consultant team responded to HAC questions. After the presentation, HAC accepted public comment. Speakers were allowed up to two minutes of comments, and there was not cut off on the number of speakers. Following the public comment period, members of the HAC were invited to make concluding remarks.

#### HAC COMMENTS AND CLARIFYING QUESTIONS

CONSTRAINTS		
Commentor	Comment	Responder/ Response
Claire Parisa	In regard to section 1F, What type of housing is allowed on public facilities sites in Zone B. To increase allowances, what is currently allowed and what is being proposed?	Kevin Jackson: In Zone B single family (SF) residential is permitted as well as emergency shelters and supportive housing as defined in state code; SF residential is permitted in every zone in Piedmont.
Claire Parisa	Can supportive housing be permanent? This could be a good opportunity.	Kevin: Yes, I believe supportive housing can be permanent.
Rani Batra	Regarding the constraints section, it strikes me over and over that prop.13 is a significant constraint. We see this dramatically in Piedmont with our uneven distribution of property taxes. It certainly is a limitation to production of affordable housing. How can we share the burden more proportionately across the population?	David B: Parcel tax would be an option.

The table below includes the HAC comments organized according to each section with responses to select questions from City Staff and the consultant team in *italics*.



#### SITES INVENTORY

Commentor	Comment
June Catalano	I am concerned about the concentration of affordable housing around the Corp Yard with all its noise and traffic. HCD wants affordable housing distributed throughout the City. I would request that the consultants take another look at that. Also, if Redrock Rd. can't be developed, we would go to Blair Park, and that would be 200 affordable units concentrated there. It appears that no other City has given up parkland to build housing. Is this setting up a concerning precedent that Piedmont, as well as other cities, would be expected to give up parkland?
Claire Parisa	<ul> <li>Thank you to the team, it is not easy to find a place for this many units. Kudos for creativity and detailed analysis. 1) While there are margins for all of the income levels, the margin is very thin for extremely low and low income. If we were to theoretically hit our targets, we would have to build out all sites, with the exception of 3 units. So I would encourage the City to take a look and have a bigger margin.</li> <li>2) City Hall and Piedmont Center for the Arts are cherished sites that don't seem likely to be built on. I believe we should be looking more closely at Blair Park. I don't think we should build on the entire site, but rather would propose improving some of the park areas, especially where it is an undeveloped field, and adding housing. There is an opportunity to do both. I would prefer that Blair Park is not a back-up, but is considered as a primary site. I understand this would require community input. 3) In the site inventory, the map is very hard to read. Can it be made larger and can there be zoom in on frames where there are clusters of sites?</li> </ul>
Rani Batra	I echo the discussion on Blair Park, I do think it's a site that we should look at within scope, because there are fewer feasibility constraints to developing here. I also share concern that we shouldn't pack in affordable housing on one site. I ask the team to look at what are the levers the community would have if we were to decide to develop Blair Park. It is on a high traffic thoroughfare, and we would like to have some say in how the development would occur, in order to mitigate impact on the broader community.
Claire Parisa	In response to the comments so far, I know it is hard to have affordable housing spread out because you usually need 40-,50-,60- units before you can put the financing together. The two sites where this could happen are the Corp Yard and Blair Park.
Rani Batra	There is a tension and lots of trade-offs that need to be made. We don't want to over-rely on ADUs, but this may be the best way to get affordable housing.



#### **GOALS, POLICIES, & PROGRAMS**

commentor	Comment
June Catalano	I do think the City should develop more detailed ways for ADUs to be affordable and incentivized and be tracked for how they are being used.
Claire Parisa	I want to express gratitude again. Such a robust set of programs and policies to tackle the housing issues from increasing supply to educating residents. I have a few specific comments: 1) The creation of an affordable housing fund (3E). This suggests that a fund could provide financial support for ADUs. Could we instead use this fund for the development of 100% affordable multifamily housing? BAHF/ could administer, if we don't have capacity as a City. In order to build affordable housing, most of the funding is public and comes from a locality, and so this fund could be a source. 2) Regarding rent-restricted ADUs, Linda Loper made a comment, I don't know how closely we monitor these rent-restricted ADUs. It shouldn't be overly onerous for owners, but the City could ask owners to self-repo once a year what it is being used for and how much rent is. Also the City could make an effort to educate tenants, make sure they understand what rents are eligible for ADUs that are rent-restricted. 3) I would encourage the City to commit some type of realtor education or a set of best practices that could be posted on the website about implicit bias, and how practices that we take for granted are contributing to an exclusive community. 4) Regarding 1L: I am hoping we will get affordable multifamily housing built. I would also love to see more specifics here ousing the Measure A1 funding we have as a City to build low-income multifamily housing, please link this to 1L. It would be interesting to think about the possibility of creating ownership opportunities for moderate income and below moderate income. I wouldn't want th to be at the expense of affordable housing.

Rani Batra	I commend the team and the breadth and depth and variety of policies and programs. Can you clarify the provision of 2D to condo-ize apartments? Is this stating a preference for apartments over condos? Would this limit the ability to turn a large single-family home into multiple units?	Kathryn: 2D is intended to mitigate a loss of affordable units for existing tenants in rental units; we are not eliminating the opportunity to condo-ize an apartment building, but rather are trying to have some measures to safeguard against losing affordable apartments. Kevin: It's a continuing policy from the past and current HEU - if we do lose a rental unit it needs to be made up for elsewhere.
------------	--	--



Rani Batra	Regarding Program 1N, what was the thinking behind a potential municipal tax increase for ADUs?	Kathryn: the intent of the program is to get an understanding of the relationship between increasing ADU production and maintaining the high quality of City services. This would be done in the context of not wanting to add additional constraints to housing development.
June Catalano	Re: Site map of the City-owned sites in appendix B, it would be helpful to show specific densities that are included in addition to the cross-hatch.	Kevin: City-owned facilities in the civic center area have been identified by the City by virtue of their size and terrain and whether the existing use could continue with additional housing development. The City isn't interested in giving up services. We also looked at where the City itself has needs to improve facilities, for example the corp yard could use a facelift and so this could be done in conjunction with developing housing. Similarly we are in desperate need of improvements for fire and police, similar to 801 Magnolia. These sites could possibly be developed with housing as well. Another example would be relocating the Tennis Courts to a roof.



#### PUBLIC COMMENT

The table below includes public comments in the order they were received.

Ellen Greenberg	Thank you to the Committee, the consulting team, and staff. The draft represents a commitment to looking at solutions that we haven't considered before. I would request more information on the quantified objectives. The RHNA number is enormous, and the quantified objectives table represents 235 units, how was this number derived? I am focused on getting housing produced in the near-term. Is the quantified objective a number that represents sites and projects we can deliver on? I also want to support what Kevin mentioned about the Civic Center, and the Corp Yard might just need some skilled site planners.
Sarah Karlinsky	I would like to compliment the staff, the draft is excellent. I would like to praise putting public sites up for consideration. Regarding the issue of the City charter, I am pleased to see it's addressed, we will need to take decisive steps for future cycles. Our charter which requires that any rezoning must go to City-wide vote is very unusual.
Elise Marie	Thank you. I wanted to talk about ADUs. David B talked about their importance given we don't have a lot of sites, how will these be rented to protected classes such as seniors etc? I am a caregiver here in Piedmont. How can we track and get aggregate data on who is renting these ADUs? How do ABAG numbers relate to the context of Piedmont? For example, our median income is twice that of Alameda County. So I worry that 70 ADU units built in the next few years won't be affordable.
Susie S	I live in Piedmont and thank you for a fantastic presentation. Regarding Zone C & D I am excited to see these listed. These are occupied by businesses, and many have buildings on them. Would these sites yield the units for these areas? Has the City contacted owners to see if they'd be interested in developing?
Andy Madeira	I am a long time Piedmont resident; I want to commend everybody's participation on this council, and the staff/consultant team. HEU work has gotten more complex, and hence has gotten more scrutiny. David noted that we don't need to build 587 units, but we want to see 587 units built, and I hope this HEU will be drafted realistically with programs that will make these do-able. Blair Park was not included, and I am surprised it was taken off the sites inventory. I would encourage it to be put back on. I support everything that Claire said, and we are trying to use A-1 funds.
Rob Lautt	I would like to see a vision-driven housing element, one that inspires the community; we should be more inviting for more folks of mixed backgrounds. We owe our privilege to historically racist laws and practices. I would like to see substantive anti-racist progress; there should be a greater proposal for affordable housing across zones A&E, and please consider policy K for small site affordable housing, so we can have smaller units, duplexes, and triplexes for affordable housing. I would like to give my email so folks can get together and discuss more, email me at: Piedmontjustice2022@gmail.com.



### City of Piedmont Page E-79 Housing Element Update

Randy Wu	This has been a really good dialogue. As housing experts, you know there are many obstacles for housing projects to overcome and only a fraction of what is planned will be built. Please offer your best advice to the Planning Commission and City Council. Do not leave the City's best player on the bench: Blair Park should be in the site inventory and developers should be offered to submit proposals. Strength in numbers.
Irene Cheng	<ul> <li>Hi, I am calling in from PREC, thank you, we will be submitting feedback in writing.</li> <li>Strategy seems to be to select publicly-owned and church and temple sites. I would like the HEU to incrementally alter zoning in A&amp; E to allow duplexes and triplexes.</li> <li>A&amp;E constitutes most of the land in Piedmont, and to increase zoning allows gentle and equitable density throughout the City. Single-family housing is now well-recognized as borne of racism to maintain exclusion. We shouldn't have these laws on our books. Oakland and Berkley are eliminating SFH, we should follow suit and the state has taken us half-way with SB9, etc.</li> </ul>
Alice Talcott	Thanks for the opportunity to provide some comments, I'm pleased with the direction of development. Our RHNA goals will only be met if creative methods are used. As an affordable housing developer, the City will need to use public land. A lot of these sites in the end may not be feasible. I would propose that the plan take a more expansive view of public sites and the Corporation Yard, and shouldn't exclude anything at this point. Put everything on the table, including Blair Park. Encourage a process that will allow us to take advantage of A1 funding.
Jill Lindenbaum	I am running a program for home-sharing, and am excited by the commitment in the current HEU to promote this. Very low-income housing needs are in tension if you are focusing on landlords that are also themselves low-income, as they are likely to ask for higher rents. Would like to see an expansion of the housing fund, so could for example fund home-sharing opportunities. Rental assistance needs and housing trust programs could be funded by grants and a city-fund. I would like also to see more studies of small sites.
Liz	I live in the neighborhood that surrounds the Corporation Yard, and I am concerned about all the new units in that place. I hope the Committee will look into spreading affordable units throughout the City. Will there be a sound study or study that looks at environmental impacts? How do we get informed about upcoming meetings?
Vincient Fisher	There is a disproportionate number of low-income units that are proposed on large sites (100+ units); I agree that we should distribute low-income units. Moraga traffic will be exacerbated. Make new members of the community integrated with the larger community.
Garrett Keating	Questions about ADU's incentives: every 2 feet you go up you get 2 feet back. With a 12' setback on a carriage house, what is the height limit? Is there a number of housing units converted - I wouldn't change the charter and don't encourage densities in Blair Park. I would go back to the drawing board on equitable distributions. There should be more private land to develop than public land. I advocate to staff to pose an idea and push the RHNA envelope.



Deepti Sethi	Looking at the map there seems aggregation of units and a direct impact on a small swath of the community. This doesn't reflect an equitable distribution. Look at what the City Council in 2021 encouraged, which was to equitably distribute low-income housing, what is the impact on residents? I agree that A&E zones should be considered. Please think critically that you are asking a few residents to bear the burden.
Eric Loucks	Thanks for all your efforts, I hope it comes to a greater good. I am concerned about putting low-income housing in one corner, the furthest from the schools where there is no transportation and it's not a safe walkable area and people are going to have to drive their kids to school. In addition, there are no sidewalks or curbs, and no way to get a firetruck in there without blocking one-way roads. Hope that it is looked at.

#### HAC CONCLUDING REMARKS

Jane Lin	The consultants have done a great job, I am very appreciative. I acknowledge all the speakers today and their visionary comments, this town has some very caring folks. I advocate for more bravery and to think about more options. I agree that we should support more thinking about where residential is allowed. East Bay cities are looking at the missing middle and looking at 2-4 units by right. Could some development look like SFH and fit into the existing fabric? I support more master plan studies that looks at the civic center as a whole and thinks about how this space works, also Coach's field and Blair Park. The housing that is being proposed feels at the edges and is in places that aren't residential now. We may lose these spaces as assets, so it is important to protect some of the commercial and civic lands. Can we make more efficient use of land in conjunction with housing? Can we consider densifying carefully? This would require revisiting the charter. I would like to see all zones considered eligible for more housing. I appreciate the public outreach, especially the banners! Visibility of the banners are effective without needing to do mailers. They are a great tool that inspires dialogue.
Rani Batra	We heard a lot of helpful comments, I would like to highlight a few: can we find ways to spread development throughout the community so that folks are integrated? How do we balance this with cost implications? A number of people flagged Blair Park as a site that should be in scope. We will consider all comments as we refine and update the element. I thank the community. We have such a wealth of talent and passion. Also, the Housing Element is only one tool, and we have other tools at our disposal including state legislation, which we will continue to parse as we move forward.
Clair Parisa	I am concerned about building affordable housing in certain areas of Piedmont and want to point us to the site inventory analysis. 211 units are outside of the ADU scope, 70 would be at the center of town and there are some sprinkled throughout town. We can't build small amounts of units due to finances. I heard concerns about having housing in one place, we should reframe housing as a benefit rather than a burden and consider that new housing might go to folks that already work in our communities (fire, police, teachers, etc.). I would encourage folks to put aside their preconceived notions about who is applying for affordable housing. Diversity of our community income, race, gender benefits our community.

	In response to Parisa, we do want to see diversity, but equity requires that housing
Jane Catalano	be spread throughout the community because that is the only way to achieve
	diversity. I think we can do better.



This page is intentionally blank

# HOUSING ELEMENT UPDATE-PARK COMMISSION SUMMARY

Format: Zoom Virtual Webinar | May 4, 5:30pm

The purpose of the Piedmont Housing Element Update presentation at the Park Commission meeting on May 4, 2022, was to:

- Communicate with Piedmont's civic leaders
- Provide sources for Housing Element information
- Provide an additional forum for public comment
- Highlight the opportunities and tradeoffs of new draft housing programs and sites inventory

Feedback received will be considered by the Planning Commission and City Council in making their recommendation to submit the Draft Housing Element to the Department of Housing and Community Development (HCD) in this summer of 2022.

The Park Commission meeting was held virtually via Zoom Webinar on Wednesday, May 4, 2022, beginning at 5:30pm. City staff and Lisa Wise Consulting, Inc. facilitated the meeting. The agenda and the staff report were posted on April 29, 2022. The presentation slides are posted to the project website: <u>piedmontishome.org</u>. The presentation outline is provided below:

- 1. Introduction, RHNA, and 5th Cycle Housing Element
- 2. New 6th Cycle Housing Element Requirements
- 3. Overview of Available Sites Inventory and Housing Plan
- 4. Fair Housing Goals, Policies, and Programs
- 5. Next Steps and How to Find More Information
- 6. Public Comment

#### ATTENDANCE

#### City Staff

- Pierce Macdonald– Senior Planner
- Mark Enea Administrative Assistant

#### **Park Commission**

- Amber Brumfiel Chair
- Patty Dunlap
- David Johnson
- Kimberly Moses
- Eileen Ruby (not in attendance)
- Tom Smegal
- Robin Wu



#### **Consultant Team**

• Lisa Wise Consulting, Inc. (LWC) – David Bergman, Kathryn Slama, Stefano Richichi

#### **MEETING SUMMARY**

Chair Amber Brumfiel brought the meeting to order, welcomed public attendees, and explained the purpose of the meeting. The City moderator, Administrative Assistant Mark Enea, then gave an overview of the format of the meeting, including the protocol for public comment. Kathryn Slama (LWC) and David Bergman (LWC) presented the topics as outlined above. At the end of the presentation, time was given to the Park Commission members to offer comments and ask clarifying questions. City staff and the consultant team responded to Park Commissioner questions. After the presentation, the Park Commission accepted public comment. Speakers were allowed up to three minutes of comments, and there was no cut off on the number of speakers. Following the public comment period, members of the Park Commission were invited to make concluding remarks.

#### PARK COMMISSIONER COMMENTS AND CLARIFYING QUESTIONS

The bullets below include Park Commissioner comments and questions. City staff and consultant responses are provided in *italics*:

- Blair Park is included as an alternate site. What does that mean?
  - The Specific Plan section of the Sites Inventory in the draft Housing Element describe potential capacity at the Corporation Yard. The State recognizes a deference towards parks and open space, whereas the Corporation Yard is an asset where a public-private partnership could develop.
- Please clarify the goal of energy and sustainability.
  - This means that development must comply with Title 24 and any City-specific policies, such as the reach codes and the Climate Action Plan, and also refers to jobs/housing balance and greenhouse gas reduction goals of AB 32, SB 375.
- How do the plans take into account the expansion of Coaches' Field? Also, there is a reservoir in that area that isn't being used by EBMUD that could be used for housing.
  - The City met with EBMUD and they were clear that that reservoir is important for our water infrastructure, and it is not included as a viable site. We are aware of plans to expand Coaches' Field. There has been a lot of thought that has gone into putting this into a specific plan (e.g., reconfiguration of Corporation Yard facilities, infrastructure, grading, etc.).
- If someone builds an ADU, is it ok for a family to live there?
  - Yes, this would count as a unit needed under RHNA.
- Why are there only 30 units in the mid-slope location at the Corporation Yard?
  - The steepness of the slope would require a lot of grading; that's why there would be fewer units there. Sites closer to Moraga Avenue are flatter and could accommodate more housing. But this would be figured out through the specific plan process subsequent to the Housing Element Update.
- Is that blue area on the map Zion Lutheran Church?
  - Yes, they're willing to consider housing there.



- Will the City have to develop below-market-rate units at City-owned sites? Would the City have to sell its land for that purpose?
  - Those details have not been worked out yet, but the Surplus Land Act sets the parameters by which public agencies sell land to the private sector. The specific plan would proceed under the Surplus Land Act.
- Will another EIR have to be done for future housing development projects?
  - The City is preparing a programmatic EIR to address the Housing Element. Future development could tier off of that EIR, but it would depend on the proposal.
- Why was Blair Park not on the table in terms of including it as a site?
  - The State (and City) have a deference to park spaces. Also, it could set a precedent for the City or for other cities in the Bay Area to develop park land.
- In Berkeley, the regional water quality control board would want to daylight creeks that are in culverts (where there was once a creek there). Where does that factor in?
  - The City's CEQA consultant, Rincon, is looking at hydrology through the EIR, but Piedmont does not have a requirement for creeks to be daylighted.
- We (the Park Commission) would like to have input on the plan in terms of elements that address habitat, open space, parks, and street trees.

#### PUBLIC COMMENT

Only one public comment was received:

• The Housing Element should cite sections from the General Plan, including the Sustainability Element. We need safe pedestrian and bicycle transportation, as we have a lot of undeveloped land, a lot of it near transit; the Corporation Yard and Blair Park require vehicles. We need to equitably distribute housing throughout our City and get creative with Zones A and E.



This page is intentionally blank

# SPECIAL PLANNING COMMISSION MEETING SUMMARY

Format: In-Person & Zoom Virtual Meeting | May 12, 2022 - 5:30pm

The purpose of the Special Planning Commission meeting on May 12, 2022, was to present key findings and recommendations of the City of Piedmont Draft 6<sup>th</sup> Cycle Housing Element and provide a forum for feedback and discussion from members of the Planning Commission and the general public. Feedback received will be considered by the City Council in making their recommendation to submit the Draft Housing Element to the Department of Housing and Community Development (HCD) this Summer.

The Planning Commission meeting was held both in-person and virtually via Zoom Meeting on Thursday, May 12, 2022, at 5:30pm. City staff and the consultant team (Lisa Wise Consulting, Inc. and Plan to Place) facilitated the meeting. The agenda, presentation and staff report were posted on the project website: <u>piedmontishome.org</u>. Approximately 50 members of the public attended. The meeting agenda is below:

- 1. Welcome, Introductions, & Housing Element Overview
- 2. Sites Inventory
- 3. Goals, Policies, and Programs
- 4. Next Steps
- 5. Public Comment
- 6. Planning Commission Recommendation

#### ATTENDANCE

Meeting participants: approximately 50 attendees

#### **City Staff**

- Kevin Jackson Planning and Building Director
- Pierce Macdonald Senior Planner
- Suzanne Hartman Planning Technician
- Mark Enea Administrative Assistant

#### Planning Commission

- Rani Batra Chair
- Jonathan Levine
- Tom Ramsey
- Douglas Strout
- Justin Zucker (Alternate)
- Yildiz Duransoy (not present)

#### **Consultant Team**

- Lisa Wise Consulting, Inc. (LWC) David Bergman, Kathryn Slama, Stefano Richichi
- Plan to Place Paul Kronser, Rachael Sharkland



#### **MEETING SUMMARY**

Chair Rani Batra brought the meeting to order, welcomed public attendees, and explained the purpose of the meeting. The meeting moderator, City's Administrative Assistant Mark Enea, then gave an overview of the format of the meeting, including the protocol for the public comment section which occurred both in-person and virtually. Kathryn Slama (LWC) and David Bergman (LWC) began the presentation with a high-level review of the Housing Element, including background, components, document organization, key findings, and project FAQs. Following the overview, the presentation was organized into three sections: 1) Sites Inventory; 2) Goals, Policies, and Programs; and 3) Next Steps. After each section concluded, time was given to the Planning Commission members to offer comments and ask any clarifying questions. After the presentation, the Planning Commission heard public comment where speakers were allowed up to two minutes to voice comments, and there was no cut off on the number of speakers. Following the public comment period, members of the Planning Commission led by Chair Batra asked City staff and the consulting team some of the frequently asked questions from the public comment period. Next, the Planning Commission members were invited to make comments, ask questions of City staff and the consulting team, prior to making a final recommendation. After comments and discussion between commission members, City staff and the consulting team, Chair Batra reviewed the proposed revisions to the Public Review prior to a motion to adopt the resolution as provided by staff with additional modifications and roll call vote. The motion passed 5-0 to send the Draft Housing Element Update to HCD.

#### PLANNING COMMISSION COMMENTS AND CLARIFYING QUESTIONS

For a summary of Planning Commission questions and discussion, please see the Planning Commission Meeting Minutes, available here.

#### PUBLIC COMMENT

The table below includes public comments in the order they were received.

Commentor	Comment
Beth Sala Covin	Lived in Piedmont - for 17 years we've lived in New Jersey, Princeton. They have affordable housing requirements, great town and on forefront of de-segregating their schools. One experience was at one point the hospital was outgrown and CEO demanded a new building and found cheaper land the one town over. They thought replacing a non-tax generating property by an apartment building that did generate taxes was a good idea. But they didn't do any economic feasibility. The schools were stretched to capacity. Housing prices didn't rise, lastly, I don't understand this plan and why Piedmont isn't seeking some type of exemption? Really the City plans to build more housing next to the hayward fault?
John Malick	Resident and architect, since 1982. Built a lot of homes in Piedmont, I believe we can commit to kinds of multi-family housing without overwhelming the City or diminishing quality of homes. There are examples of multifamily housing that live comfortable in our community and fit into the fabric of our City, so I visited 5 multi-family projects that you don't know where they are because they're built prior to 1945 and become part of the texture of the community. The fears that people have about density are not in conflict with what folks like about Piedmont, namely that it is walkable, the transit and services. I have confidence that in



### City of Piedmont Page E-89 Housing Element Update

Commentor	Comment
	Piedmont we can have density and won't diminish these qualities, that in fact density could allow us to have a coffee shop or restaurant. When this community was built it was for the car. I do have a question for consultants? What is the median lot size in residential areas? The consultant said SB 9 only applies to larger lots, but I believe would apply to all lots in Piedmont. See images below.
Demintri Magganis	What are the tax credits from the state? What is if any, are restrictions on public/private partnerships and what agreements can they make?
Kristen Harknett	Piedmont Resident since 2014; I am excited the community is thinking proactively to address affordable housing crisis; we should be taking leadership and removing barriers. We have a huge affordable housing crisis and I believe affordable housing will enrich our community, I want childcare providers, teachers, doctors to be able to live here. Make it easier to build more housing.
Dai Meagher	Regarding timeline, CEQA should have started: 1. Could someone discus why that hasn't started? 2. Housing grouped in income categories and how is that enforced, low income housing in a certain place that never developed. 3. When are the traffic studies going to be incorporated to accommodate new traffic 4. Clarify zoning that has to be passed in a certain amount of time and charter city zoning has to be passed with a majority vote.
Bob Eisenbach	Highlight use and purpose of 130 units on Corp Yard, Moraga Ave; please reconsider. Moraga has only two lanes, can't accommodate the building of this number of units from a traffic standpoint. Other issue, which is wildfire risk; that area is at heightened risk, prospect of intentionally building here, doesn't make sense. Not practical, realistic site. How would we get out of Piedmont if there is a fire? Instead suggest the kinds of units showed from Redwood City, Walnut Creek on City Center and on Grand Avenue where already mixed use.
Rick Raushenbush	Blair Ave. I appreciate everyone's effort on drafting this element. My interest is not just having Piedmont comply but have some affordable housing be developed. City owned land as a prime location. 172 units were to be developed don't suit where they are to be built and the City will be forced to consider other locations during CEQA. Blair Park should be considered not just as a backup site. Has good site characteristics (access, site, etc.) Staff report says it was excluded because of parkland needed and should be put into the inventory now.
Rob Lautt	Privilege to live here; some of privilege due to systemic biases, these are real and intractable. This is an opportunity to take a baby-step to address. 500 new units is the right thing to do, not whether, but how. Challenge City to inspire us! Remind us, we are in this together. Don't concentrate housing in places that can't be imagined. Enrich our city!
Naomi Stein	Represent synagogue - made up of 600 families and member of homeless action committee - aware of effects of housing crisis. Lend my voice to say that the synagogue is in support of affordable housing, remind us of civic, moral and spiritual responsibility and now is a time to address these historic wrongs.
Liz Lummis O'Neil	Really happy about full-hearted plan to welcome low and mid income families. We moved here because we get to see trees. Our property prices would go down if you build on the Corporation Yard. Infrastructure can't support increased density. Sound study, what would impact be with 130 units? Also privacy is a concern. Please plan for landscaping to maintain privacy. Consider Blair Park, much better site.



Commentor	Comment
Irene Cheng	Co-chair of equability in housing - what the state is asking us to do is a tall order and want to applaud the City/team. Piedmont has had a prior experience of up zoning on Grand Ave., and other techniques presented are all great ideas and worth pursuing. Not one of these strategies will be enough - we have to add new housing everywhere. Most land is privately owned and an obstacle to build new housing.
Sarah Karlinsky	Member of PREC and a mom, echo Irene, impressed with the work. Vision: should be positive, plan can be wonderful, rectify past ills, better community for all. There is declining enrollment in our schools. Fulfill moral and legal obligation to build more housing for all.
Hugh Louch	Resident of Oakland and chair of ped bike committee, thanks to staff and team and appreciate time and effort put in. Supportive so far what has been put into the housing element. Moral effort to bring affordable housing into the region. We need to do more than what is listed in the plan, not all will happen and need a nice buffer but to look beyond and add more sites. Piedmont has high rates of transit use and we're very close to the region. Go bigger on Civic Center site, big opportunity there to combine street space (e.g. Highland Bend) with Civic center sites.
Tyler Lopez	Specific to areas under consideration: concern around density in City yard and use of Blair Park. Specifically, around fire risk and traffic, how you would get in and out? Highly problematic site is the Highland Grassland strip. How would you get 10-20 units here? Advocate for removing sites that less suitable such as the median, which would dramatically alter the character of the City. I would ask that we consider the conservation of community and character.
Elise Marie Collins	Live at Sierra Ave. with my parents in their 90's. I want to address fair share of housing and eliminating barriers for construction from a health and equity perspective. Thank you for taking this on tonight. Grew up in Piedmont in 1960's, when population was majority white while Oakland was majority black. This was problematic and we didn't learn about this in school. My parents live in a high resource area and people in high-resource area live 15-20 years longer than those that live in other areas. Your zip code determines your life expectancy more than your genetic code. Really excited that Piedmont has the chance to change these invisible walls.
Ronna Kelly	Bigger picture: Bay area experiencing homelessness and housing crisis. Per capita income here is substantially higher here, time for us to stop living in our bubble and take responsibility for crisis. Be bolder and more creative. Show more leadership. All of the above approach, consider all strategies, Blair Park study more closely, feasibility plan. Blair Park is underutilized, also more inclusive vision in Civic Center. Cemetery? Increasing densities. Let's remember for people that are living in third world country conditions. Help address regional crisis.
Pam Hirtzer	30 year resident of Piedmont - a lot of my property extends into the canyon, several years ago the Piedmont soccer club proposed putting a field in Blair Park - previously addressed issued it would have caused. Proposal here is to have Moraga Canyon to carry the brunt of the units proposed and it doesn't have that kind of carrying capacity within the physical constraints of the canyon, because there were several studies. Canyon is a tinderbox and fire hazard is huge, loaded with people it will burn.
Garrett Keating	Incorporate more elements of General Plan update; won't get as many units as we've proposed. ADUs impact on our privacy. Incentives for ADU need to be scaled to Zone A. Stipulate a setback. AFFH - city council for equitable distribution, so why putting everything



### City of Piedmont Page E-91 Housing Element Update

Commentor	Comment
	in the canyon? As I understand the timeline, the deadline is January 2023, we should take some of those months now so more time for public feedback and analysis. I appreciate the effort of staff, this committee, and the consultant team.
Dan Saper	We all live here and will go to Piedmont schools - commend City Council. We are deeply committed to community. Broadly support this plan across all facets especially allowing people to build more if their lots can allow it. Build in meaningful ways even beyond what the plan proposes. Let go of our limiting beliefs, we can allow Piedmonters to build in tasteful ways to meet our housing needs. I was embarrassed to see the articles in the news that reported our population was 1% white 100 years ago and hasn't changed today. I don't want to see a City that is predominantly white but rather one that can become a beacon of light.
Deborah Leland	Question relates to how difficult it is to achieve affordability, best tools is allocation of A-1 funds; as we get ready to go to board of supervisors, it isn't clear how the Housing Element as drafted allows for the use of these funds within the timeline? Point I would like to make, this is a tough format with 2 minute snippets for understanding the Update, we would benefit from more direct dialogue, ask the City to have some housing round tables, forums where people can talk and can be facilitated. City is very full of smart folks.
Frances Fisher	Live on Fairview Ave, feel like from when I was a child it has become more exclusive instead of inclusive and appreciate ideas that have been put out there. ADUs being added is great but many adults aren't allowing for low income. Potential for changing residential zones to allow for duplexes/triplexes. We need to consider all sites in Piedmont, all need to take responsibility.
Deepti Sethi	Conversation led with no requirement for distribution. Tokenism in this community is insulting and concentration of housing in one area perpetuates segregation. Also concentration of housing negatively impacts the price of property. No acknowledgment of how impacts specific property owners, we put 20% down on our home and this will wipe us out.
Suzie Struble	Live here in Piedmont with 2 children - lot of opportunity and intel on community engagement around this and more of this can happen. Different format, smaller groups where people can have chats - similar to Pool project where we got creative about problem solving. Do more.
Jill Lindenbaum	Seeking vision from leaders, we need more community engagement. We should study all available sites for affordable land, we should look at all publicly-owned land. Specific focus on downtown area. Consider that we have an aging veteran's hall, why not rebuild and add an art center and having housing above. or put housing in parking lot? Site selection areas that rely so heavily on religious institutions? Also address the affordable housing fund, just don't want to see it tied to one program, such as the ADU. Should be available for all programs.
Claire Parisa	Member of the HAC. I commend City staff and consultants and developing a plan responsive to ideas. I wrote a letter; hope you have had a chance to review. I agree with others that A1 funding should be allocated to all affordable housing projects, not just ADUs. Please include a continuing education opportunity for real estate agents that share best practices regarding equity and access. Blair Park needs to be included as a primary site and is most obvious site in town with exception to park - better fire access and presents a real opportunity to develop for affordable and senior housing. Meaningful charettes for people in the neighborhoods to gather information.
Andy Madeira	Express appreciation to consultants and staff; thank you for information on AFFH. AFFH not a bar to developing affordable housing, it's a requirement, and the best way to do this is



Commentor	Comment
	through density. Pro-affordable housing, I felt more optimistic from a lot. Deb's question around A-1 funds, look for ways to use these funds toward affordable housing. Blair Park should be considered. I don't see any other site as feasible. Envisioning a future Piedmont that is diverse and welcoming, and redress racist policies of the past.
The Twins	Maria De Avila, one of less than 4% of Latinos in Piedmont. We are your neighbors; we live on Grand Avenue and we are just as valuable as others that live in Piedmont. We too are concerned with property values. Please don't concentrate housing and all of Piedmont must share responsibility - please consider Blair Park.
Alice Talcott	20 year resident; thank you, very thoughtful. Step up and address regional housing crisis. I work for affordable housing non-profit developer. Brooklyn Basin, we had over 550 applications for 130 units. The need for housing is overwhelming and we must help meet this need. I support sites and think Blair Park should be included. Think about the voices that aren't heard tonight, that have been excluded. Need to be welcoming.
Carol Galante	Address two points, agree with all commentary - I agree that this needs to be an all-of-the- above, need more housing everywhere in Piedmont. Plan does that generally. Blair Park site, questions whether should be called a Park, because it is essentially undeveloped, excess property that was never developed. So should be developed as residential as rest of the community around it. To my Moraga Canyon neighbors, I disagree with your argument that this plan concentrates housing in one area. It looks at sites throughout Piedmont. Think we should create an incredible Civic Center if we concentrate the Specific Plan in this area. Plan looks at all the areas of Piedmont and strengthens specific plan on that. Finally, you cannot say that building housing in the canyon is segregating. Adding multi-family housing to exclusionary single family zoning, cannot be considered segregating, and all areas in Piedmont are high opportunity and will compete well for funding. Please add Blair Park to the list!
Randy Wu	Thank you all, process hasn't been rushed, there have been plenty opportunity for public to participate. Our allocation is small compared to other cities. Oakland over 26,000. We are planning for our fair share of housing. We are in an affordable housing drought.
Vincent Fisher	Not going to praise consultants because weren't bold enough: putting all housing in one area is not visionary. Proposing housing in A and B would be bold and I think Blair Park and C Corporation Yard should be included. Put yourself in the place of the new people, we want people that work here being able to live here. Spread out a bit - try to be as bold as you can and share burden.
Catherine	Documents are heavy and long; see an environmental report at very least. Traffic analysis would be helpful. Property values being impacted.
Scott Mortimer	Live in northern Piedmont - thanks to staff and team for efforts - agree that this is an all of the above solution and big step forward. Written comments about downtown civic centers and concentration of housing and these can be best handled with time. Recommend that there be adequate time to make comments to the document and premature to submit to state. PC should pause at this time and not approve the plan as it stands so we can have time for community members to submit comment.
Mike Henn	Submitted a letter, please take a look and ask questions. Concentrate now, agree with Malick, we can be adding units and stay within the beautiful fabric of the City. This can be done through lot splits, ADUs, and duplexes. SB9 enacted to allow this to happen. HCD is receptive to SB 9 units being incorporated into Housing Elements. March 2022 HCD paper




Commentor	Comment	
	outlines how to do this. Unrealistic sites are included in the sites inventory including Ace Hardware, Schools etc. These sites are never going to happen. Blair Park is only viable site for large multifamily development. But I would want to concentrate on overall densification within the fabric of the community.	
Michelle Mazzeo	Teacher in PUSD - make a plug for teachers who can't live in Piedmont. Important that teachers have opportunity to live in the community they teach in. Increase affordable housing in Piedmont! Students with exposure to different kinds of folks have better sense of empathy.	















Submitted by John Malick, May 12, 2022







Submitted by John Malick, May 12, 2022



















# HOUSING ELEMENT UPDATE-RECREATION COMMISSION SUMMARY

Format: Zoom and In-person | May 18, 7:30 pm

The purpose of the Piedmont Housing Element Update presentation to the Recreation Commission meeting on May 18, 2022 was to:

- Informational report to Piedmont's civic leaders about the Housing Update
- Provide sources for information
- Provide a forum for public comment
- Highlight the opportunities and tradeoffs of new draft housing programs and sites inventory

The presentation slides are posted to the project website: <u>piedmontishome.org</u>. The presentation outline is provided below:

- 1. Introduction, RHNA, and the 5<sup>th</sup> Cycle Housing Element
- 2. New 6<sup>th</sup> Cycle Housing Element Requirements
- 3. Available Sites Inventory and Housing Plan
- 4. Next Steps and How to Find More Information
- 5. Public Comment

#### ATTENDANCE:

Council Liaison: Betsy Anderson Staff Liaison: Chelle Putzer City Staff: Kevin Jackson, Planning & Building Director Pierce Macdonald, Senior Planner

**Recreation Commission:** Dick Carter, Jenny Feinberg, Lisa Gardner, Rebecca Posamentier, Susan Terrill, Aamir Virani

#### **Consultant Team:**

Lisa Wise Consulting, Inc. (LWC): David Bergman, Kathryn Slama

Audience: 1 in-person and approximately 11 people on zoom.

#### **MEETING SUMMARY:**

City Staff introduced Kathryn Slama (LWC) and David Bergman (LWC) who presented the topics as outlined above. At the end of the presentation, time was given to the Recreation Commission members to offer comments and ask clarifying questions. City staff and the consultant team responded to Recreation Commissioner questions. After the presentation, the Recreation Commission accepted public comment.

#### **RECREATION COMMISSIONER COMMENTS AND CLARIFYING QUESTIONS:**

The bullets below include Recreation Commissioner comments and questions. City staff and consultant responses are provided in *italics*:

## • What criteria will be used to determine viability of a site? And what happens if the city of Piedmont is unable to accommodate?

LWC: The State of California has pushed the envelope in making communities think about the likelihood of development of non-vacant sites in this coming cycle. If the site is vacant and doesn't have any built improvements on it, there's not a lot that the state looks at. Non-vacant sites that require redevelopment, the state gives a little more attention to. And they are looking for evidence in the region that sites of that nature would, and could, and have been redeveloping for housing that is anticipated on those sites. So, if there is evidence in the region for sites converting from single-use commercial to multi-family mixed use or multi-family housing without mixed use. That's the threshold the state is looking for. The city is not required to conduct a financial feasibility analysis to assess market cost, construction cost, or any sort of pro forma analysis as part of the housing element.

Kevin Jackson (Planning & Building Director): The State has given us an allocation along with ABAG, so we put together a set of goals, and programs, and policies that we say will allow for this construction The Housing Element doesn't say that development has to occur on those sites, and it doesn't say that it can't occur elsewhere. It's just a demonstration that yes, indeed we have some sites, that given the policies and programs we're planning to implement it would perhaps occur during the next 8 years.

LWC: If the city is not able to demonstrate to the State of California that there is capacity to accommodate that need, the city would need to make modifications to the sites inventory and the Housing Plan to demonstrate compliance with state requirements. It is a state requirement to ensure that there is adequate capacity for the full RHNA at all income levels and if that can't be done the city would not be in compliance with state law, and there would be some penalty associated with that.

## • I heard the words 'aspirational' and 'realistic capacity'. Does the Housing Element have to get to 587 units or is it about showing the state we can get to 429? Is there any give and take?

LWC: The number 587 does have to be demonstrated as being met in the Housing Element. The city doesn't have to show that there is more capacity than that. A buffer is helpful in case a site doesn't develop as anticipated, but not a state requirement. The concept of realistic capacity is that it would be unrealistic to assume that every single site in the City of Piedmont develops at 100 % of its allowed potential. There are always some site-based constraints. We're trying to take a conservative approach to make sure there are some realistic expectations for development.

*LWC:* There are three interrelated but separate concepts. One is this question of 'realistic capacity'. The state recognizes that rarely are you able to build to 100 % of your entitlements; you have setbacks, codes, the geometry of the site. Developments often get less 100 % of their full building envelope, so the state requires us to show 'realistic capacity' based on the evidence from other developments to inform that estimate.

The next concept is 'non-vacant' sites; any sites that have improvements on them. That's pretty much all of Piedmont. New to the sixth cycle is the need to demonstrate that the existing use would not be an impediment for redevelopment over the eight years of the cycle.

The third concept is the finding of substantial fact that the city council needs to make when they adopt the Housing Element, that certifies that there is no reason the identified sites could not be used. Again, new to the sixth cycle is the requirement that you maintain enough capacity in your sites to meet the demand at all income levels.

• We're not the ones building the units? If we make proper allocations, hopefully someone will come in and build?

Piedmont is responsible for showing that it can accommodate 587 new dwelling units at different income levels from above market to low-income. The city responsibility is to show that it can fit, and that they are removing any constraints in the development codes that are unnecessarily preventing that housing from being developed. It's really about setting the table so that this housing can be produced by the private sector.

Increasing the number of units required in the Housing Element by ten times is fairly dramatic.
 I think the question is that if we do this for eight years, are we going to get hit with another tenfold increase eight years from now? If we develop the last remaining land in Piedmont for this cycle, what happens in the next one?

This is a complicated and sometimes elusive process. A lot of communities are feeling a lot of what the commission is feeling with respect to the significant increase in the allocations from the state. It's an extreme mathematics equation that is difficult to understand that has put a lot of focus on making up for the lack of supply and construction of the previous cycle, so it's very difficult to say what those future allocations may be for the city of Piedmont or the State of California, because there is a relationship of housing demand and the RHNA allocations at the state level to population increase. There are shifts happening in population in California. We're seeing declines for the first time in a long time so it's very difficult to say what may happen in eight years, so the focus is on accommodating the need now and that may help eliminate some of the pressure to have a higher allocation in the future.

Pierce Macdonald (Senior Planner): As part of this Housing Element, we have to do a review of the success of the last Housing Element, and we get to continue those effective programs. Because we have a track record, we can show they've been effective and we've produced housing at different income levels, so in this case we're able to use 140 ADUs to meet our RHNA, because we have a track record of producing up to 17.5 ADU a year over the last three years. When the next housing cycle comes around, we'll be able to show our production of different types of housing units and continue those programs if they're effective.

• We're being asked to update zoning and regulations in our city so that we can get 587 units. After that the private sector is supposed to take over. Is that right?

LWC: The push from the state is not to force everyone to change their zoning regulations. If zoning amendments are needed to demonstrate a capacity, that is one strategy. Or if zoning regulations are identified as constraints to accommodating that housing, then yes, but the ultimate goal is to demonstrate that there is capacity to build.

• People are fearful we'll be told to sell off community hall, build units there and have a minicommunity hall nearby. People think that's going to happen. How do you respond to that?

Kevin Jackson (Planning & Building Director): That's not the way it works. In the sites inventory you'll see that for affordable housing the state wants to see affordable housing sites that are greater than ½ acre and less than ten acres. In Piedmont, that is very limiting, and we also recognize that for affordable housing and multifamily projects to pencil out, generally that needs some donated land. So, we've identified some city owned land including what we're on here at city hall and recognizing that the facilities here are underbuilt. We need better public safety, fire, and police facilities. We need better office space and more office space in city hall. Thus, we recognize that in working with a developer, the city can get better facilities and also accommodate some housing. We're not forced to do that, just like any private property owner who is not forced to do anything that's not in their best interest, the city is not forced to do anything that's not in its best interest, so it would have to be a win-win for that to occur. But we recognize there is the possibility for that to come to fruition given the right circumstances.

#### • What happens in eight years if we don't hit the 587 number?

LWC: The city has to demonstrate through the Housing Element that there is space to accommodate this number throughout the planning period. As projects are built, that shows progress toward that number, so that number starts to go down. If the city does not have that much development over the next eight years, as of now that is not a non-compliance issue. It is maintaining adequate capacity for the need through the eight years. That is the requirement. If there is no private or non-profit sector interest in developing housing, that is how things go and the city could evaluate why things didn't change. There is not a requirement to see that number come to fruition.

Every year the state requires an annual report on this progress towards RHNA. There's constant reporting back up to the state as to how many units are being built and that information should inform the next cycle state forecast as to how much everybody needs to accommodate. Compliance is your plan meeting State Law. Separate, but related, is a requirement that communities that haven't met their low-income housing goals are required to allow ministerial approval of affordable housing projects. • So, it's that the plan must demonstrate capacity to achieve additional housing units? It's not a requirement that over the next eight years the 587 units actually be built. Is that correct?

That's correct.

• Is there anything in the plan we should be aware of or relates specifically to recreation?

*Kevin Jackson (Planning & Building Director): Not necessarily, except for the city-owned sites and how they might affect our facilities that relate to recreation.* 

• Potentially the use of Blair Park for housing rather than recreation?

*Correct. Right. Or if 801 Magnolia is identified and we replace the all-purpose room there with somewhere else, so we still have the capacity to have all the programs recreation currently has.* 

• One of the things about Piedmont is that we actually don't have enough parkland for the population, so we're already in a scarcity situation. Does part of the Housing Element address increasing the open space as we are increasing the density of housing?

Pierce Macdonald (Senior Planner): We've heard that comment a lot about services in general including recreation services. And so, the draft Housing Element includes some programs to assess an appropriate impact fee that development should pay in order to continue the high quality services the community has. We're not really in the position to annex more land, but we could standards and we could collect this impact fee to expand recreation programs or create new multipurpose spaces and keep up with our growing population.

#### THERE WERE NO PUBLIC COMMENTS

This page is intentionally blank

# **TOWN HALL MEETING SUMMARY**

Format: Zoom Virtual Meeting | June 7, 2022 6:00-8:00pm

The purpose of the Housing Element Update Town Hall meeting was to provide an opportunity to answer common, recurring questions from Piedmont residents about the Draft Housing Element and to provide a forum for any additional questions. As such, the first hour was dedicated to a presentation addressing frequently asked questions the City had received throughout the public review process prior to the meeting, and the second half was dedicated to answering questions received during the Town Hall meeting itself. City Staff and the consultant team also directed public participants to the Housing Element Update website, <u>piedmontishome.org</u>, for additional FAQs and project resources.

The Town Hall meeting was held virtually via Zoom Webinar on Tuesday, June 7, 2022 from 6:00-8:00 pm. City staff and the consultant team (Lisa Wise Consulting, Inc. and Plan to Place) facilitated the meeting. The presentation was posted prior to the meeting to the project website and the prepared questions and answers are available on the FAQ section of <u>piedmontishome.org</u>. 63 members of the public attended.

The meeting agenda is outlined below:

- 1. Welcome & Explanation of Town Hall Intent
- 2. Prepared Questions and Answers
- 3. Response to live question submissions

The slides from the June 7, 2022 workshop presentation are posted to the project website: <u>piedmontishome.org</u>.

#### ATTENDANCE

Meeting participants: approximately 63 attendees

#### **City Staff**

- Kevin Jackson *Planning and Building Director*
- Pierce Macdonald– Senior Planner

#### **Consultant Team**

- Lisa Wise Consulting, Inc. David Bergman, Kathryn Slama
- Plan to Place Rachael Sharkland



#### WORKSHOP SUMMARY

During the first half of the meeting, Planning and Building Director Kevin Jackson presented answers to 27 questions selected from the over 550 comments and questions the City received at various engagement events and by means of various media throughout the Housing Element Update process, including:

- Community Workshop #1 (12.2.21)
- Community Workshop #2 (3.24.22)
- Direct comments submitted via email or Piedmontishome.org
- HAC #1 (9.29.21)
- HAC #2 (4.19.22)
- Piedmont Housing Puzzle Online Submissions
- Park Commission Meeting (5.4.22)
- Planning Commission Meeting (5.12.22)
- Recreation Commission Meeting (5.18.22)

The full set of questions and answers can be viewed on the piedmontishome.org website.

During the second half of the meeting, Senior Planner Pierce Macdonald selected questions from those submitted live using the Zoom Q&A tool during the Town Hall for the City staff and consultant team to answer. In selecting questions to read, Ms. Macdonald chose questions that had not been previously asked and she consolidated similar questions into one. The table below captures these questions and responses.

Question/ Comment	Response
What is the process to implement the programs in the Housing Element (HE)? For example, how will SB9 be applied?	SB9 went into effect on January 1 <sup>st</sup> 2022; it is in the City's best interest to modify regulations to comply with SB9. This will be part of a public process and any modifications to the zoning code would go to the Planning Commission (PC) and the City Council (CC) for approval.
Regarding the Sites Inventory (SI) What is being considered regarding the conversion of Grand and Linda Avenue buildings?	The City began with consideration of every parcel in Piedmont, and then narrowed down the SI to parcels in the City that had the greatest potential for mixed use or multifamily development. Not every parcel in zone D was included, because the City could develop enough capacity without identifying every single zone D site. Note that sites that aren't identified in the SI may be developed and residential development is not limited to the sites identified in the HE. There are requirements from HCD for including non-vacant sites, for example existing uses may be an impediment to developing housing, for example, gas stations. Often these sites have covenants that the gas companies put on these parcels to limit their environmental liability.
When will the EIR be published?	Fall 2022.



How is the HE consistent with other General Plan (GP) policies, such as wildfire and pedestrian friendly design? Is there an analysis of how they are consistent?	Both documents and sets of policies are required to be internally consistent. The City will be doing an analysis to ensure the policies and programs are consistent with other elements of GP, and any changes to the GP and/or HE would go through a public approvals process.
How does the HE consider elderly family members and special needs populations?	Appendix A provides an analysis of how the HE programs address the requirements of the City's special needs population. Appendix A focuses on identifying which groups are in need and HE section 4 identifies programs related to meeting these needs. Senior households have special needs in Piedmont; ADUs are a great example of a program that can help house seniors and other special needs groups.
What are the next steps? For areas where large numbers of housing units are proposed, will residents have input?	Development on large parcels in Moraga Canyon is expected to occur through a specific plan process. Once that plan is finished the City would seek developers which would have to implement the approved plan. These sites in Moraga Canyon are City owned, so the City is the decision maker. The City is also working on finalizing objective design standards (ODS) by September 2022, which will provide guidance for new projects. ODS give the public a chance to see what might come down the pike if projects go to ministerial oversight.
Have any developers expressed interest in developing large parcels?	No.
In Section 4, there is mention of 157 extremely and very low units, where are these planned and do teachers qualify?	The state allocated RHNA is broken into 4 categories; there is an understanding that there is a fifth category: extremely low, for which no number is allocated. 50% of very low units are available to extremely low-income households. The City has identified sites that would be eligible for any of the low-income classes. Eligibility for these categories is not determined by occupation, but rather depends on household income compared to the County median income. So for example, in Alameda County, a four person household would be considered a low income household) if it had an annual income of \$109,600. There is some indication that elementary teachers would qualify.
How will Piedmont pick future low-income residents?	Piedmont won't pick because Piedmont won't own or develop the affordable housing. This housing is typically created by private development. Access to vouchers for low-income housing is administered at the County level. Fair Housing comes into play in determining eligibility, i.e., income and combined household income. Typically, non-profit housing agencies will work with a private developer to set up a process by which units are distributed. Developers determine whether units are

	rental or for sale. The HE incudes programs to encourage affordable housing and mixed-income development.
Are ADUs that are considered under review included as pipeline projects in the HE?	Yes, all ADUs permitted in 2021 have been included in the HE
Does the team have examples of other cities proposing to build on City-owned land, tennis courts, or community halls?	If the City does develop these sites, it doesn't necessarily mean the existing functions would cease, rather they would be incorporated and updated in the new development. There are examples of City Halls being developed on a lower floor with people living behind and above. Redevelopment does not imply complete replacement. Piedmont is difficult because there aren't a lot of vacant sites, so the City was compelled to consider a variety of sites. There are precedents: 1) San Jose, Mabuhay Way Court developed by Bridge Housing for seniors. 2) City Center Plaza in Redwood City.
Is the City considering incentives or requirements for rent restricted ADUs to ensure they are rented to low- income tenants?	More than a decade ago the City developed an incentive program, which offered homeowners the opportunity to develop a deed restricted ADU for 10 years that didn't require the unit to have a parking space. Each year the owner was required to document who the tenant was. That program was seen as successful. These units contributed to the City's inventory of the City's affordable units in the previous RHNA cycle.
Will enhanced building heights over 20 feet be considered for ADUs in the HE? Will new incentive programs be referenced in the HE update?	Yes, the City is incorporating this work around ADU programs into the HE so all ADUs are subject to the same vetting process and EIR analysis. For more information refer to program 3F "Incentives for rent restricted ADUs" on pp. 51 of the document.
Regarding SB2 (Objective Design Standards) and the ADU incentives program: didn't the City Council (CC) pass a resolution with guiding principles saying that low- income housing should be distributed throughout the City? What civic center sites is the city considering for extremely low- and low-income housing? Has the City Council decided that the state designation of all of Piedmont as a high resource area overridden the current policy of equitable distribution of units across the City?	own programs in order to meet new the new RHNA obligation. The City, through the HE needs to affirmatively affirm fair housing. There is not a wide distribution of sites that are suitable for low income. The criteria for low-income sites require an area of between

Many of the questions ask about environmental impacts.	The EIR is not the subject of this town hall. The development of the HE doesn't include mitigation measures. The State requires the City to create programs and identify sites in the HE for potential housing regardless of environmental impacts. The EIR then is meant to understand potential environmental impacts and propose mitigation measures. Traffic is not considered an environmental impact and so is not necessarily included in EIR.
Regarding sites around Maxwelton, were views and fire hazard considered?	The SI includes all vacant sites, so all vacant parcels in zones A & E are considered for at least one unit in the site inventory.
A site is not necessarily determined by the City but by prior subdivision and being recorded by the County, correct?	The consultant worked from what was currently considered an individual parcel or site and did not consider subdividing or creating new properties. The SI identifies sites and the EIR then analyzes potential impacts. The HE doesn't contain programs to modify entitlements on parcels.
Does the EIR address sound?	Sound is a CEQA category.
Regarding the EIR and HEU programs: what happens if a specific plan or the environmental review says units aren't feasible, will the capacity be redefined?	Regarding development feasibility, the EIR studies the potential impacts if all proposed sites are developed. CEQA would identify impacts and mitigate or eliminate sites. In the instance that there are unavoidable impacts, it would be the responsibility of the CC to adopt the HE with a finding of overriding considerations.
How do programs in the HE verify housing need? Many young people are income rich but asset poor, many elders are asset rich, but income poor.	Ultimately, the City doesn't determine the need for each household income classification, that is what the Association of Bay Area Government (ABAG) assigns based on the State of California requirements. These income classifications are based on Annual Median Income and how each household reports their income. The City also doesn't determine who is eligible for housing.
If the ADU projection for the next 8 years based on past needs, is this accurate given impact of COVID?	HCD does not require that changing conditions from year to year (such as a pandemic) are part of how future projections are determined. The City hasn't seen a slowdown in ADU applications, rather we have seen an increase.
What is the next step to provide comments at the June 20 <sup>th</sup> [City Council] public hearing?	The best way is to send an email to City that will make its way to CC. There will be public notice in tomorrow's (6.8.22) public post and The Piedmonter on Friday, 6.10.22. Other opportunities: once the City submits a draft HE to the state for their review, the likelihood is the HCD will have comments and the document will need to be revised. Based on HE processes in other cities, this is likely to happen twice so there will be many more

	opportunities to have your voice heard.
How will the HE incorporate feedback regarding the Corp Yard site and Blair Park after input from the last CC, Parks and Recreation Meeting??	Written response in Staff report and on the website.
How much of the civic center would be converted into affordable housing?	The State defines criteria by which a site is determined to be eligible for low-income housing: the site needs to be between 0.5-10 acres and allow a density of at least 30 dwelling units per acre. This is intended to allow for an economy of scale to effectively develop below-market rate units. The City isn't required to build this housing but is required to identify sites that meet this eligibility requirement. The City can then seek proposals from a developer that in the case of the Civic Center sites for example, would update facilities in conjunction with the development of housing. Because housing can be configured in a variety of ways, the overall density determines the capacity of the parcel.



# HOUSING ELEMENT UPDATE HOUSING CITY COUNCIL MEETING SUMMARY

Format: In-Person & Zoom Virtual Meeting | June 20, 2022 - 5:30pm

The purpose of the City Council meeting on June 20, 2022, was to present the City of Piedmont Draft 6<sup>th</sup> Cycle Housing Element and the proposed changes to the Draft Housing Element, and to provide a forum for feedback and discussion from members of the City Council, Piedmont residents, and the general public. Feedback received will be considered by the City Council in making their recommendation on whether to submit the Draft Housing Element to the Department of Housing and Community Development (HCD) with or without additional changes.

The City Council meeting was held both in-person and virtually via the Zoom virtual meeting platform on Monday, June 20, 2022, starting at 5:30pm. City staff and the consultant team (Lisa Wise Consulting, Inc. and Plan to Place) participated in the meeting. The agenda, presentation, and staff report were posted on the City website and project website: <u>piedmontishome.org</u>. Approximately 60 members of the public attended. The meeting agenda is outlined below:

- 1. Housing Element Overview
- 2. Sites Inventory
- 3. Goals, Policies, and Programs
- 4. Next Steps
- 5. Public Comment
- 6. City Council Direction

#### ATTENDANCE

Meeting participants: approximately 65 attendees

#### City Council

- Teddy Gray King Mayor
- Jen Cavenaugh Vice Mayor
- Betsy Smegal Andersen Councilmember
- Conna McCarthy Councilmember
- Jennifer Long Councilmember

#### **City Staff**

- Sara Lillevand City Administrator
- Kevin Jackson Planning and Building Director
- Pierce Macdonald– Senior Planner

#### **Consultant Team**

- Lisa Wise Consulting, Inc. (LWC) David Bergman, Kathryn Slama, Stefano Richichi
- Plan to Place Paul Kronser, Rachael Sharkland



#### **MEETING SUMMARY**

Mayor Teddy King welcomed public attendees, and the meeting moderator, John Tulloch, gave an overview of the format of the meeting, including the protocol for the public comment section which occurred both in-person and virtually. Kathryn Slama (LWC) and David Bergman (LWC) began the presentation with a high-level review of the Housing Element, including background, components, document organization, key findings, community outreach and noticing, and common public comment topics. Following the overview, the presentation was organized into three sections: 1) Sites Inventory; 2) Goals, Policies, and Programs; and 3) Next Steps. After each section concluded, time was given to the City Council to offer comments and ask any clarifying questions. After the presentation, the City Council heard public comment. Speakers were allowed up to three minutes to voice comments, and there was no cut off on the number of speakers. Following the public comment period, members of the City Council were invited to make comments, ask questions of City staff and the consulting team, prior to giving direction. After comments and discussion among the Council members, City staff and the consulting team, the City Council requested City staff to make revisions to the draft Housing Element, conduct additional analyses, and return to Council with information for consideration at a future date.

#### **CITY COUNCIL COMMENTS AND CLARIFYING QUESTIONS**

For a summary of City Council questions and discussion, please see the City Council Meeting Minutes, available <u>here</u>.

#### PUBLIC COMMENT

The table below includes public comments in the order they were received.

Commenter	Comment
Winston Street	Live in town and grew up here; if you implement HE is it lawful? Our City charter says any changes in zoning needs to go to a vote. I would comment that the town halls and the maps didn't allow for negative comments. Who is doing the EIR? Fire LWC, their one-size fits all approach isn't working. Need to reach for Olmsteads.
Pam Hirtzer	I live on Scenic Avenue. Most of my property is on Moraga Canyon - you are going to kill people with the proposal to put 150 units in the Canyon; it is endangering over 200 families. Realistic capacity has been incorporated into that proposal, 200 apartments translates to 600 people and 300 cars and I can't see people living in Moraga Canyon. It is so dry, so fire danger is high. You are offering low income families an education at Piedmont schools but have not thought out how those people would get to school. Mitigate Blair Park traffic. Children crossing from Blair Park and building a bridge over a street is not feasible, instead they dart across the road. Consider the consequences of families living in the Canyon.



Jill Lindenbaum	The goal is to produce more housing, I would like to address the issue of affirmatively furthering fair housing (AFFH) and segregation. I and other community members want to bring more affordable housing and want to bring more attention to environmental justice and how higher opportunity neighborhoods influence someone's life expectancy. Building more densely can mitigate this issue. Takes economy of scale for projects to be feasible. All of Piedmont is a high opportunity area so we should be supporting all housing on all sites. We should stop arguing where it should go within our City borders.
Ted Kinch	I would like to speak up against rezoning the civic core area. I have safety concerns for our children going to school and the amount of congestion created by the new housing. In the early 2000's we put in a similar project and parking becomes a problem, getting out of the city becomes an issue. Elementary, middle, and high school are all within a block of what we are thinking of developing. That being said, there are opportunities to develop other areas such as Blair Park and other areas that are easy to get in and out of the community. Once we rezone, if there is a viable offer from a developer, the state bonus of density would be applicable, which means development would be potentially 50% over what was proposed within the specific area.
Christina Maybaum	I know you have attempted to engage the community; many of us have just learned about it in the last month. Take a little more time to engage the community.
Lawrence Siskind	When we started this proceeding, we spoke eloquently about Juneteenth. The plan proposes a disproportionate number of people being segregated in and around Moraga Canyon and the safety issues involved in that. Our daughter/husband were injured on that road and children that would have to cross the street would add to that danger. Issue of segregation and putting a disproportionate number of people in one area who would feel segregated and we need to do a better job of integrating.
Liz O'Neill	This has not felt like an inclusive process. There were only banners on Highland. Notices and emails would be useful. Property values are impacted if low income housing is segregated and concentrated. What are the two units on Maxwelton? We feel targeted. I hope that sound impacts will be included in EIR.
Marsha Lane	Thank you for your work. I learned about this about 10 min ago and feel there has been lack of outreach. I was born and live in Piedmont. I have not heard about the details of the proposal until today. Regarding the civic center, I can't leave my house because of schools, and it does not seem feasible to put high density housing there. This should go to a City vote. Lived through the 1991 fire, and it took my father 1 hour to get from there to the freeway. So if they are going to build those units, where would we get out?
Ellen Greenberg	PREC: Echo Jill, supporting production of additional housing in the community. Deeply concerned about housing affordability and our housing crisis. Blair Park should be considered for an affordability project that takes advantage of A1 funding. Support civic center becoming mixed use, including housing and public uses. I would encourage the City to propose a car-free civic center as a response to citizen's safety concerns for young people. Wildfire comments: we are a community with access to resources, and our cities allow us to live more sustainably.



Catherine Rongey	Reality is we are missing moderate builds, the task is to find this. Low income homes impact housing values, so the City should look for dispersing density by evaluating ADUs and project ADU numbers more than what you have in order to increase density. Qualitative analysis - mentioned full name of public participant in report; this needs to be redacted. Not in favor of high density builds, better for centers with existing commercial uses. Our civic center is not equipped for large, dense builds.
Rajeev Bhatia	Providing an economic analysis is moving in the right direction; SB9, if we show sites that are viable, ask Veronica Tam. Share examples of density that we can get if we add 1-2 more stories to proposals, we don't need to go to the civic center.
Christine Brozowski	I am disappointed that the proposal of 587 new housing units has never been put on a ballot. I saw a banner which was the first time I've heard about it. We are not excited to have a parking lot turn into housing. Easier to get on board if we were voting on this. Encourage this to be put on the November ballot, or ask for a reduction/exemption. Stick it on a ballot
Georgina Russell	Anxiety around fire in 1991. How can we obtain an exemption? What will happen if we don't comply? Examples of projects that include towers to accommodate 500 units.
Moira Chapman	Thank you council and commissioners, I lived in town for 7 years. Grew up in Marin, Tiburon. Piedmont has not been a city that has been welcoming to different populations to live here. I support more housing for more income levels. HEU regulations came to be to promote civil rights for all. I support an option to explore other options. As the climate crisis continues to worsen, new development needs to be built with solar and regenerative landscaping.
Brett Snyder	I am an architect and resident supportive of affordable housing, we should leverage all our resources. One site to consider is the skate park, this site is underutilized, not designed well.
Max Davis	Speaking as a member of East Bay for Everyone, and would like to comment on the buffer on sites - 12% for above minimum and HCD recommends 15%, would recommend pushing to 30% to build for better housing. Seems you were backed into the sites. Many single0family homes are split across two lots. Take some of those sites off. A lot of civic sites don't seem proposed to be built on, go big. Any housing not built in Piedmont will be built out further away.
Rebecca Posamentier	Complicated issue. The City has pushed out lots of information in lots of different ways. Piedmont Puzzle was very eye opening and revealed some of the process. Difficult to engage folks, and I applaud the City. There are no good sites, some better than others. City of Berkeley has examples of civic uses with apartments above. Civic center is unsafe now, a great design could make things more safe for our kids. We are just identifying opportunities we aren't actually building at this time.
Elise Marie Collins	Voice my support for building affordable housing. It's scary how the government conspired with realtors in the past - read up on history, we are part of the Bay Area. Piedmont was segregated in the past. Our population is down about 600 people, and we shouldn't worry about population going up. Older, higher income people can live in Piedmont. We need younger families and more children.



Michael McConathy	Voting issues. HEU proposes low and very low should be located in Zone B park and municipal lands, Coaches Field and Blair Park (342 units, not residents). That plan violates City charter. Proposed HEU says the City can make changes and ignores the charter that requires a ballot measure. Classification of MU parcels, and allow C and D lands, how is that not a reclassification under the charter? City needs to follow its own rules.
Naomi Stein	I represent the synagogue and am concerned about the homeless population. We appreciate the City undertaking this HEU. Less than 2% of Piedmonters are black. We're discussing what role the government has in developing more housing, not developing the housing itself. What are we doing with our resources in our city?
Ray Catalano	This is not new business, but a continuation of a meeting from a century ago where the City directed an African American family out of the community. History has also repeated itself, and the proposed locating all of the 215 low income housing in the Blair Park neighborhood. Putting low income housing in Blair Park, this would be stigmatizing.
Carol Galante	This is not a segregation issue. There is no housing being proposed in Piedmont that is segregating people. and we believe in dispersing of housing. If not here, where? We're not going to solve our moral obligation to housing exclusively through ADU's, which don't go to people of lower income. We need to look at public sites and plan to build on multiple sites. New housing and new families are an asset to Piedmont.
Deborah Leland	I've seen how beautiful affordable housing can be. Concerned that Moraga Canyon may meet the letter of law, but does not enable housing development for our community. Proud to have affordable housing in our neighborhood. New development would provide better pedestrian access and safety.
Marjorie Blackwell	Considered consequences of building in certain sites such as Blair Park, Moraga Canyon. Moraga Avenue carries heaviest traffic and fastest moving cars. No place for safe crossings. Environmental Hazards chapter of General Plan lists out changes of hazards. Blair Park made of filled land. Construction in Blair Park could trigger landslides. Stated goal in General Plan is to restrict development on unstable sites.
Rick Schiller	SB9 fact sheet states HEU law allows cities to utilize projections. SB9 signed into law a half a year ago. Embracing SB9 is a realistic approach to meet the needs.
Garrett Keating	Questions about two items: 10: other affordable housing types, could you elaborate on that? 17: Short term new housing construction - new units quickly. What are these two items about, what would the new housing look like? Online survey needed to get public opinion. Add abstract of the Draft Housing Element plan. 877 survey responses. GP update had over 1200. Civic center sites were put in the Draft Housing Element document to meet a number.
Andrea Ruiz-Esquide	Made a lot of progress. Climate action, we need to put more people in urban centers. Piedmont can grow reasonably. Implement SB9 sooner - law has been in effect, and there are applications everywhere. City shouldn't lag behind much more. Subdivide housing into more units rather than SB9 lot split. Continue to investigate civic center sites. Don't remove tennis courts.

Claire Parisa Andy Madeira	<ul> <li>Include multifamily housing and pair local money with County AT funds. Move Blair Park out of the SP and put A1 funding to good use there.</li> <li>I work in affordable housing and development. Yes, we need a housing element to be approved by HCD but more importantly we need affordable housing. Developing in Blair Park is not segregation.</li> <li>Spreading density throughout the town. SB9 on its own won't get us far, only feasible for a small portion of lots. Doesn't fit Piedmont in a way - converting to duplexes but not triplexes. HCD doesn't want to count SB9 units. Need to tailor</li> </ul>
	Moral issue, equating the inclusion of Blair Park to what happened a century ago is inaccurate. To preclude the possibility of housing would lead to segregation. These arguments are distracting us from the core issues of building housing in Piedmont. Include multifamily housing and pair local money with County A1 funds. Move Blair
Dan Saper	I speak to principles, and this is the right thing to do. We have an obligation to add more housing. We need to do our part. Seeking any sort of exemption would put us on the wrong side of history. More important to support triplexes done in a nice way. We can add a lot more housing in Piedmont.
Meghan Bennett	Appreciate all the signs and all the communication for this. Love to see more affordable housing. There is a lack of students and low income seniors in Piedmont. Grand Avenue doesn't have a problem with traffic. Rare instances of earthquakes and fires. Piedmont will always be changing.



# HOUSING ELEMENT UPDATE CITY COUNCIL MEETING SUMMARY

Format: In-Person & Zoom Virtual Meeting | August 1, 2022 – 6:00 pm

The purpose of the City Council meeting on August 1, 2022, was to address several items discussed at the June 20, 2022 City Council meeting, including:

- Feasibility of Use of Civic Center Sites
- Issues Concerning the City's Ability to Regulate Development on City-Owned Sites
- Alternatives to Civic Center Sites
- Questions Related to Specific Plan

In addition to addressing the above topics from the June 20, 2022 City Council meeting, at the August 1, 2022 meeting, City staff:

- Sought Council direction on removing the Civic Center sites from the Sites Inventory, and including all City-owned sites located in Moraga Canyon to the Sites Inventory, pending further investigation on feasibility
- Provided information related to increasing ADU and SB 9 production in the 6<sup>th</sup> Cycle Housing Element
- Provided clarifications regarding the City Charter
- Provided clarification regarding the submission timeline to HCD

#### ATTENDANCE

#### **City Staff**

• Kevin Jackson – Planning and Building Director

#### **City Officials**

- Teddy King Mayor
- Jen Cavenaugh Vice Mayor
- Betsy Anderson *Councilmember*
- Conna McCarthy *Councilmember*
- Jennifer Long Councilmember
- Sara Lillevand *City Administrator*
- Michelle Kenyon *City Attorney*

#### **Consultant Team**

- Lisa Wise Consulting, Inc. Kathryn Slama and David Bergman
- Economic & Planning Systems, Inc. Ashleigh Kanat

#### **MEETING SUMMARY**

Mayor Teddy Gray King brought the meeting to order and stated the purpose of the meeting. City Administrator Sara Lillevand stated that the meeting was largely informational and sought to address questions from the June 20<sup>th</sup> Council meeting, clarifying that staff was not requesting a vote to authorize submittal of the Draft Housing Element to the California Department of Housing and Community Development (HCD) at this meeting. City Administrator Lillevand then gave an overview of the basics of the 6<sup>th</sup> Cycle Housing Element, the City's Regional Housing Needs Allocation (RHNA), and discussed Civic Center sites, sites on City-owned land, alternatives to City-owned sites, and the specific plan proposed for Moraga Canyon.

Subsequent to City Administrator, Lillevand's presentation, Ashleigh Kanat of Economic & Planning Systems, Inc., gave a report regarding the Civic Center sites at 120 Vista Avenue and 801 Magnolia Avenue, concluding that affordable housing in the Civic Center area might be feasible, given the preparation of a Master Plan. Planning and Building Director Kevin Jackson then gave a presentation about the possibility of relocating housing units from the Civic Center sites to Zone D along Grand Avenue, at the parcels at 1221 and 1337 Grand Avenue. Consultants Kathryn Slama and David Bergman of Lisa Wise Consulting, Inc., City Administrator Lillevand, and Director Jackson variously answered questions from the City Council. After questions, City Administrator Lillevand requested City Council direction to:

- 1. Expand the Moraga Canyon Specific Plan Area to include all City-owned property along Moraga Ave including Blair Park and initiate the planning process before the end of 2022.
- 2. Conduct analysis required to relocate from Civic Center City-owned sites contained in the Sites Inventory as follows:
  - a. 74 lower-income units to 1221 and 1337 Grand Avenue
  - b. 18 moderate-income units to parcels in Zones C and D.
- 3. Conduct analysis required to relocate above-moderate income units from 1221 and 1337 Grand Avenue as needed.
- 4. Within HCD guidance, maximize total and lower-income ADU count.

#### PUBLIC COMMENT:

The table below includes public comments in the order they were received.

Commenter	Comment
Eric Sullivan	Thank you for all the hard work. You guys have been working on this for years and the carefulness and deliberation shows and it is appreciated by lots of people in the community. Then, secondly, I want to thank the community because one of the things I've been proud of is how through this process there's been no NIMBY-ism. Everybody recognizes the need to do what is required by the State and everybody is trying to figure out what's best for the community both existing community members and the new community members that will come once these new units are built, so I'm grateful for what I've heard in talking to people. Lastly, I want to say

	that I read the background paper that City Manager Lillevand published today on the website, and I was grateful because I finally understand it, actually. And I'm really impressed with the direction we're going. When I was here a couple weeks ago, I talked about the need no to bring more density into the school zone. The fact that we've got 1400 kids plus everyday meandering around here and now I realize that there's broader issues. I didn't realize that the fire department and the police department, that the entire community relies on, was crumbling. I appreciate that you guys have been so artfully able to plan for that and plan for the rejuvenation that is needed in those buildings and how that will require us to pivot a little bit and it all the more makes the point that you guys have really done your homework and put it high-quality planning and effort to make sure that we keep our kids safe and we keep our community safe with the police and fire upgrades that are needed so thanks for that. I think when I hear the discussion about Moraga Canyon, we're lucky one of the most beautiful parts of Piedmont is available in the State supports developing there. I think that between the Moraga Canyon availability and what you guys been talking about today there's a solution that will work for everybody and provide wonderful new homes to all the people we look forward to welcoming in this community so thank you.
Michael Gardner	My name is Michael Gardner and I've been a citizen of Piedmont for a very
	long time. And I've had the great pleasure of living in Lower Piedmont,
	Upper Piedmont, and central Piedmont. Every one of these neighborhoods
	has distinct differences. Nobody knows what it's like living in somebody
	else's neighborhood unless you actually live there yourselves. With that, for
	37 years, I've lived in the center of town on Bonita Ave, right across from Haven School. I've attended countless City Council meetings, commission
	meetings over the years. I've written tons and tons of letters, all opposing
	development in the center of town. It's very important to me as a citizen,
	and I think you know, in reading all of the letters that you received and the
	online things I saw and so forth, everybody wants to keep the small-town
	character of Piedmont. Everyone knows that if you want to remodel your
	house, the City has very strict, requirements all to maintain the look and
	the feel of our small-town community. Recently our neighborhood has been
	developed with two new high school buildings and the construction of the
	new Aquatic Center. It's very dense already. Our neighborhood already
	supports such community benefits as the Arts Center, the Recreation
	Center, the tennis courts, City Hall, Veterans Hall, schools, businesses and more. And I think it's time that it's enough. All of my years and with the
	help of the City efforts of protecting Piedmont, the reward was that during
	COVID people came from all over Piedmont and they walked, they sat in the
	parks, they social distanced, they had picnics. They even picnicked on the
	tennis courts; you know the grass at 801 Magnolia. I mean, this is where the
	action was in Piedmont. People walked down the middle of the streets.
	There were cars parked everywhere. It was really something and it was
	quite beautiful. So, in closing, I'm asking you to find an alternative that will

	not impact any residents' homes, whether it's in lower Piedmont, Upper
	Piedmont or central Piedmont. Thank you for your time.
Megan Bennett	First I want to thank Council and everyone your time for being here. I know it's long and you've been here a lot. I graduated in the class in 1998 from Piedmont High and I'm with a large majority of the next generations for four affordable housing and people. I don't want to waste more of your time waving my multi-generational flag here in Piedmont because many of
	us do. One can look at the plethora of newspaper articles using legit sacks or even a week of the blotter that paints negative image of Piedmont's visceral fears of outsiders. These outsiders are now past generations of Piedmont that can't afford to live here. Many people's children and grandchildren, people that were just speaking who were in my class, can't afford to live in Piedmont. I would love to have more teachers, childcare providers, senior citizens, afford to live here. Nevertheless, some of my parents' classmates can't afford to purchase their own home and have written lengthy emails to the Council to show their disapproval of
	affordable housing. I know quite a few to see their citizens here, empty nesters in Piedmont today that would have difficulty purchasing their own homes in market rate without the help of Prop 19. Similar to the naysayers, I don't have a perfect solution, but I'm willing to sacrifice my overpriced home value in Zone D for more affordable housing. I'm probably going to be living in Piedmont the next 40 years. I'm for it. I want to work with everyone and have more affordable housing. My only question to the
	Council is when we do get approved plans, how long would it take actually build? Eight years? Ten years? 20 years you know? So, thank you for your time, I appreciate it, thank you.
Dave Dorroge	It's nice to be here. I appreciate your work. I appreciate politicians who are willing to consider compromise. I appreciate hearing some numbers, but I'd like to talk about concepts. Maybe I'm taking a step back. Call me old fashioned and it's been a while since I took, 50 years as matter fact, political science and I worked in Washington DC, which by the way has a height limit on buildings. It's called the Washington Monument, it's had 100-year-old zoning limitation on the height of buildings allowed there. But I believe in democracy. I believe in self-determination. I believe in majority rules, but with rights protected and guaranteed to minority voters as well as majority voters. Vote Vote Vote. I was never offered any opportunity to vote on this
	matter. I wasn't offered a chance to vote by the State of California on what was referred to here, I think as the State mandate or the California mandate. I must say I don't like the word mandate. I know I've never voted in any California election to allow California to change cities, zoning laws unilaterally without a vote, and for political reasons, and let's admit it's political reasons. Thirty years ago, I voted with my feet and moved from downtown or central San Francisco to here where I bought a home and I think most of the people here in Piedmont, living in Piedmont, even renting from Piedmont, homeowners similarly voted to live in a small town. We

	voted with our moving vans OK? So, I implore Piedmont City Council members to not without the urging and votes of more than half of or 2/3 of Piedmont citizens take it upon themselves or upon any other Commission members to suddenly change Piedmont's zoning laws. Character, history, schools, population density, pollution, traffic problems, crucial electrical grid, sewage and water needs; all of which would suffer under the proposed plans. I know your proposed plans include compromise and bless you for trying to compromise, but I think it's still time that we should fight this takeover of zoning laws by the State of California. There are probably a half dozen legal ways to fight this, according to some people, some of whom are from the audience who have mentioned a few possibilities to mine Now, are there enough lawyers around? There's a lot of lawyers in Piedmont and I'm willing to bet that several Piedmont attorneys, maybe citizens of Piedmont who might volunteer to work pro bono.
Don Chandler	Hello, my name is Don Chandler and I live at 17 Bonita, been a resident for about 45 years and I'm a retired architect with extensive experience in major projects. I'm going to take a curmudgeonly approach here and I'm very happy with it. I follow on the same line as the speaker, I believe strongly that the Council and staff need to take a strong approach here to reject this 587-unit requirement. The State auditor audited, and the State auditor is a neutral body and you may know all of this. But the State auditor audited the HCD process and found significant problems with it to the point that there might have been significant number of overcounting of the of the requirement. Now we're talking about 2,300,000 units in all of California that were part of the 587. OK, HCD, before the Senate Bill 828, and this is kind of getting wonky here, but before our friend, Senator Wiener, and or assemblymen Wiener passed Senate bill 828 the HCD requirement for the number of units was like a million three. It's now two million three. It was as a result, as from what I understand, and the attorney here can kick in on this if possible, but it was because of that senate bill. Now, are we planning units in California on as-need basis, on a pure basis, or is it political? I would say if you double your number based on some Senate bill then it's somewhat political and I would stay on this gentleman's coattails here that the Council should look at the options of, how do I put it? I don't want to say file lawsuit but contesting in all possible ways, this number of 587 units. I have not seen 1 presentation here that shows where the 587 units are. We should know, we should know. It seems like it's kind of mysterious and we've got the Grand Ave things, we've got the central city things, we don't have a plan. I don't think we have a plan, and now we're going to do a specific plan on Moraga Avenue. I personally know what a specific plan is and I'm appalled that it's being brought up now. At this point you have been mayor, you have been on

Mike McConnathy	Hey everybody, Mike McConnathy. Scenic Ave. At the last planning meeting on July 11th, I raised some legal concerns with using dedicated park land in like Blair Park for housing. The City Attorney responded on page eight of your report, in my opinion, I think those conclusions are a little bit unfounded. Firstly, the report says that the Park Preservation Act Can be ignored since Piedmont is not actually acquiring land for the Housing Element, but this conclusion completely misses the point of the law. The PPA applies not because Piedmont is buying up land, but because it is offering up its dedicated parks for the Housing Element. The statutes prevent a city from transferring park land without a vote to itself or to a quasi-government mental agency, for like, say, a public private housing coalition with Piedmont. This is public resources code 5401A. Secondly, the staff report finds that the Park and Playground Act is inextricable because Piedmont is a charter city. Didn't cover that last time, I only get 3 minutes, don't have time to give you a whole brief, but the charter city certainly can manage its municipal affairs. The report cites the Wiley case, which the court let Berkeley build a Firehouse on Parkland because the process involved local control, 60 years old case, 80-year-old case. But Piedmont General plan, City charter, municipal code all champion the protection and preservation of its parks. Either way, Piedmont currently has no process to abandon, sell, or donate its dedicated parks so nothing preempts the park and Playground act at least as of today. If the City wants to enact laws to
	all be changed without any public opinion despite the plain wording of those documents. This is not going to be an easy fight. Particularly if you want to please everyone, by the end of 2022 as was stated earlier tonight. And what a message this sends to the State. Piedmont will be the first
	municipality to give away its dedicated parks for housing. We'd be the poster town for the HCD and for Scott Wiener. Do you care how other cities will respond to such a precedent and when HCD comes calling for the next
	Housing Element? Dracaena, Crocker; guaranteed they're going to be on the radar. With that, I would just ask that you make efforts to protect the character of Blair Park in the Moraga specific plan. Thank you.
Marsha Lane	I'm Marsha Lane. I live on Bonita Ave. I respectfully request that the City Center sites be removed from the plan. Basically, on the fact that the City is already quite developed in our neighborhood. We have the schools, all
	three of them which account for a lot of traffic in the mornings. The parking situation in our neighborhood is already fairly dire. My own family can't visit without getting parking tickets, and that to hear that one of the
	opportunities for a developer to trade a lower allowance for parking would greatly impact the neighborhood. Additionally, we are expecting quite a lot of construction which we've already had to deal with for the past year and in the future with both the pool and the future high school buildings and
	then up next most likely the middle school. It's lot to deal with; cars beeping at 5:00 o'clock in the morning to think that we're going to spend

and on r	10 plus years with development in the neighborhood, on and on nakes living in the neighborhood extremely uncomfortable,
develop The nois to Piedn children units of	y with small children. Personally, I used to live in the recently ed housing on Piedmont Ave. That is why we moved to Piedmont. e of a high-density housing is extremely unbearable and we moved nont specifically for a small-town quiet neighborhood to raise our and go to school and to think that you could put another 40 plus housing in a one block area with all of the major schools in the City little unthinkable in my opinion.
bring ou crisis. I t that we' a housin good, im Civic Cen drew fro I have he insurmo inventor everywh removin harder e physical attentio get hous message message don't ret integrat even if y associat who live to me th from tha perspec where a driving t so much get hous	bu all for all of your hard work and I really appreciate your efforts to r community along and do our fair share to meet regions housing hink one thing that we can all agree upon throughout this process we learned is that getting housing built is hard. That's why we have g crisis, and I think that the questions that you asked in June were uportant questions to ask, particularly about developing the City's iter sites and I'm a little disappointed with the conclusion that you im having the answers that you came up with, because nothing that eard or seen or read about those answers point to any untable problem with choosing City owned sites to be in the City y. What it says is that it's hard, but guess what, it's hard ere. It's hard to build housing everywhere, and particularly g those City Center sites from the sites inventory makes it so much verywhere else. I think for several reasons. First, obviously y when you need to squeeze that many units in elsewhere, it's y difficult to accommodate, but the thing I want to bring to your n is and to me more importantly is it becomes so much harder to ing built anywhere if you take out those City sites because of the that you are sending to the community if you do that. That was really two things. One, you're sending the message that you ally believe or are committed to the important principle of ng new housing throughout the City. It becomes a fringe issue. And ou commit to a master plan, if you don't have any numbers ed with that in the City sites that feels to me and I think to others outside of the City Center, like an empty promise. Secondly, it says at if a neighborhood raises enough of a stink that you back away it even when that is what makes the most sense from a planning ive, in that, if you're adding housing in Piedmont, if you add it II the jobs and transit and schools are, you don't have people hrough. People are going to be able to walk to do that, so it makes senses. So, I just want to in closing; there is a path forward here to ing built in the City, but i

Reed Settlemire	Hello councilmembers, thank you for your help with this, I know it's a very
	challenging problem and I want to say as I was listening tonight and I really
	greatly appreciate the staff and the council's plan to sort of reconsider and
	look at alternatives to the downtown area and the group of people I've
	surveyed, 50 people I would say, 45 people, do not want the housing
	downtown, so I really appreciate you guys taking the time and looking at
	that and sounds like you've listened to what we said. I've spoken to many
	you and it's really great that you guys, I think you guys have listened. The
	RHNA process is kind of difficult and it's un unfair process. And it seems like
	a real cram-down by the State, as some of these people have said, to just
	cram housing down on people in places where it isn't available. It really
	doesn't really fit anywhere here, and another problem is that I don't think
	anybody really understands the process as I'm listening to this, I'm seeing a
	lot of questions. Nobody really understands the whole process. I'm a
	developer. I'm a real estate developer contractor. I don't totally understand
	it. Very complicated, and we're putting together a million-dollar proposal to
	put something and I don't think we really all understand and the outreach, I
	know there was outreach. It's really difficult to do outreach. On my projects
	it's hard to get people to know what's going on. Normally they wait till the
	hearing and then everybody shows up and you know; pitchforks and
	pitchforks and torches and go after you guys, so. The outreach was
	probably would was not that effective. I think we're getting a lot of
	outreach now, you're getting a lot of a lot of play here. A lot of people are
	getting involved as you, as you're seeing here so I really think, this is me as
	a developer, I go and talk to cities, states, counties and push back. I
	negotiate with them. I think we're being crammed down. I think we really
	need to push back on this thing. I know there's 20 or 30 lawsuits on this
	thing. I think this whole thing may change before we get to January and
	then I know there's a deal in May. I mean I've never had a city ever meet a
	deadline they ever promised me in 20 years of doing what I do, right? So, I
	don't think they're going to meet the date on this to get back to you Kevin. I
	don't think they're going to get back, Sarah, they're no getting back to you
	in 90 days. I don't think they're going to make their times. I really think we
	should slow down the process. I think we come up with the right plan that's
	a well vetted plan that it's got more input from the City, which we're
	starting to get now, we've got a lot of momentum now. We can really get
	some input. We've got six months to submit this thing. I'm not a fan of
	hurry up and get it there. I'm a fan of waiting. I think the lawsuits are going
	to push this thing out. Huntington Beach wins, the whole thing changes.
	There's lots and lots of legal stuff going on that could certainly change this
	thing. You know, another concept I hate to bring a crazy concept like this,
	but why can't we put some of this in Oakland? Why can't we put it half a
	mile away in Oakland? I mean like why can't we buy it and do it there?
	Maybe that's a crazy idea. I know the City is not going to like something like
	that. There's a lot of other places that have a lot more space and we, I
	appreciate you guys. I know it's a tough, tough complex. Thank you guys for

solution together, unified solution.Dan LuskinMy name is Dan Luskin. I've lived in Piedmont for six years now. I own a house at 53 Wildwood. My kids go to school, two of them have just graduated from Beach. I know Teddy from doing Beach review, chaperoning with her. There you go, so I'm also a member of the Piedmont Racial Equity campaign. Some of the other speakers, including Deborah Leland are members as well and I just wanted to echo one thing she said that we should all be doing our fair share. Like of course you know 587 units it's just a little part of what the whole state needs to do and so we should do our part. Everybody else should do their part too. We can do ours. Also, just as a more broad point. I think a lot of people love to go to Paris on vacation. I sure do. It's beautiful, and so I think we should imagine instead of being scared of the density, think about those Parisian boulevards with all the restaurants and apartments above that doesn't need to be all of Piedmont, but that could be a vision for what the boulevards could look like. That could be Grand Avenue. I live five houses off Grand Avenue. I would be delighted to see Grand Avenue look like that. Instead of flying to Paris I would just walk down to Grand Avenue. That's possible, we can make that happen. This is the kind of venue where that could happen. One other point I vanted to raise is parking, totally a concern. Like you know, I get it. Like, I don't live far from Zachary's. When people are like filling up my spots in front of my house going to Zachary's. Yeah, it's a little annoying, but I think we can all recognize the more we see Uber and Lyft and the like, that's the way of the future. I'm not sure we're going to be worried in 10 years about parking because not as many people will own theri own cars and so we don't want to be building buildings that are going to last for 100 years based
house at 53 Wildwood. My kids go to school, two of them have just graduated from Beach. I know Teddy from doing Beach review, chaperoning with her. There you go, so I'm also a member of the Piedmont Racial Equity campaign. Some of the other speakers, including Deborah Leland are members as well and I just wanted to echo one thing she said that we should all be doing our fair share. Like of course you know 587 units it's just a little part of what the whole state needs to do and so we should do our part. Everybody else should do their part too. We can do ours. Also, just as a more broad point. I think a lot of people love to go to Paris on vacation. I sure do. It's beautiful, and so I think we should imagine instead of being scared of the density, think about those Parisian boulevards with all the restaurants and apartments above that doesn't need to be all of Piedmont, but that could be a vision for what the boulevards could look like. That could be Grand Avenue. I live five houses off Grand Avenue. I would be delighted to see Grand Avenue look like that. Instead of flying to Paris I would just walk down to Grand Avenue. That's possible, we can make that happen. This is the kind of venue where that could happen. One other point I wanted to raise is parking, totally a concern. Like you know, I get it. Like, I don't live far from Zachary's. When people are like filling up my spots in front of my house going to Zachary's. Yeah, it's a little annoying, but I think we can all recognize the more we see Uber and Lyft and the like, that's the way of the future. I'm not sure we're going to be worried in 10 years about parking because not as many people will own their own cars and so we don't want to be building buildings that are going to last for 100 years based on the technology that exists today and then in 10 years we'll be like oh we were worried about parking, this problem just disappeared. I'd also want to say that just to narrow in on some of the things we've been talking about tonight like maybe the most conten
Instead, we need to spread those units out we need to have them be everywhere. We need to have them in Blair. We need to have them in the city center, Grand Avenue, all those places. If we do that, it'll work

Nicholas Stamatakis	My name is Nicholas Stamatakis. I didn't come with any notes but I came to listen to the presentation today and I was just wondering actually you people have placed the cart before the horse. I mean, have y'all had an input from the City? Wouldn't it be nice if y'all would give the City population time to more or less vote on this. I mean, I know what City governments do. You can see what's happening. You're calling about the housing situation. Yeah, that's a housing situation because the politicians let everybody come across the border. That's one thing. Politicians sit up there in Washington and Sacramento. They push things to you. They don't do the same thing. They're sitting at the French Laundry, eating. So you see we, the people here, we'd like a little more input into this whole situation. Fine and good. You see what happens in West Oakland? The government built all those buildings down in West Oakland. What do you have there? A ghetto. So therefore I think the people in Piedmont should vote on this. Are y'all going to push this thing through without the people of Piedmont voting on it? I'm asking you. Yes or no? I mean, I think we fought for our rights a long time ago. You remember the Boston Tea Party? We didn't want big government telling us everything that has to be done. So I think you should think about it and let the people vote on it first and then you can continue with your proposal. I really do. Thank you for your time.
Liz Lumus-O'Neill	Hi you all. Liz Lumus-O'Neill here. Thank you for your time attention and I
	really appreciate the back and forth and the follow up since the June 20th meeting and I love hearing new ideas. I love the idea of: oh my gosh 587. Have we questioned the State on that? In a way the State is given Piedmont an impossible task I think, and on the same token we do need to do something about our housing. I've been a lifetime educator and I've had plenty of colleagues and also young families need to move away, and it's because of housing costs and I'm, you know, it seems like that's a problem in Piedmont, and I think it's solvable, and I think it's great to see these numbers that wow that means teachers and City workers could actually afford to live and be vested in the town where they work. That sounds great to me, as well as attracting new families, and I think the way we approach this as a city matters. I had a colleague at a school where I worked last year comment that she heard from Piedmont unified She lives in Oakland, you know, saying that there are ways to apply to get your kid to go to Piedmont schools. It felt really good and I think those types of things, I think when people understand that Piedmont is a place that's attracting teachers diversity students. It's good for Piedmont, and it feeds on itself, I think it's really, really important. I think it's important that we do have low-and mid-income housing spread throughout the city per variety of reasons. It's hard and it's a bummer, and I don't know the easy answers to that and naive question I have is: have we talked about the Bank of America building yet? And there's probably like a reason why that's not on the table, but I wonder about the Bank of America building. I also wonder about the specific plan and how we're going to make sure that that the citizens are engaged and that there's a process that everybody really knows about

	because I think this process has been going on for a long time, and there's a lot of citizens who are kind of new to it. At each one of these meetings
	there are people who are brand new to it, so my hope is that with this specific plan, it does feel like that's coming at the final hour, but if that's a done deal that we do need to do that, my hope is that constituents, the neighborhood citizens of Piedmont, can be really involved and engaged in that, and I think I'm done with all my notes, Yep. That'll do it, thanks so much you all.
Sonny Bostrom	Hi, my name is Sonny. I have a couple of thoughts. I think it's going to end up being a lot more beautiful than we anticipate. I see no reason why we couldn't put bids out to architects saying we would like to have the most beautiful buildings that you can think of that are the most livable. Things that maybe people have never done before and make them as green as possible to help with all of our global warming concerns. I wonder when the State tells us that they'd like us to build a certain number of units, whatever that ends up being, without a national policy that has to do with population control or tidier immigration rules, what we have to protect us from receiving this message every 10 years to build another 500 maybe 1000 next time. What is the cap? What is the end of this? We'll just go on and on until we're it's so crowded that we can hardly turn around? I haven't heard anybody addressed that and I am an optimist. We wonder why we have a housing crisis and of course there are many reasons, however, with the stresses of life and with the divorce rates, you may have never thought of this, but every time someone gets divorced, they need an extra place to live. Very rare, it's very rare to find a couple that say we're going to just put a line down the middle of the house and be civil to one another, so stresses go up and concerns multiply and divorce goes up suddenly we need two units or complete houses instead of one when people were sharing. I wonder why we can't have 500 square foot studios or small one-bedrooms which would cost even less to build and less to rent instead of these ones that somehow cost \$800,000, which seems like a lot of money to me. At that rate, couldn't we just buy a million and a half Piedmont house and divide it and make it into a duplex or triplex. I mean to me \$800,000 is still a lot of money. People have been concerned about thinking that there'd be perhaps some shame attached to living in a housing project on Blair Park if it was thought of as low-income, and I thought, well,
Mora Chapman*	Hi, it's Mora. First of all, thank you all and you know, I think these meetings
	alone you should get awards for, they're long and I have attended one or
	two, but boy you guys are doing it all so thank you. With that, thank you to

	the City for all the efforts that they have put in, for all of this and I, I totally
	agree with the last speaker and many other speakers who have said that
	there's so much more time that goes into all this than any of us can see. So,
	I have a letter from a few of us and then if I have time I have a couple things
	to. I'll just read it: Dear Piedmont City Council members, we write to you as
	active Piedmont residents to advocate for more housing in Piedmont,
	especially small multifamily and apartment buildings, duplexes, triplexes,
	and accessory dwelling units offered at affordable rates that utilize green
	building design and construction methods and materials as feasible and,
	this is key, are integrated throughout the city at sustainable densities.
	Sustainable meaning these are densities that really our work in terms of
	energy and water and traffic flow and on the fall. We believe that the goal
	of housing in Piedmont is to meet the needs of current and future residents
	while doing everything in our power as a city and community to help
	alleviate both the local and statewide housing shortages and the global
	climate crisis. Providing affordable, sustainable housing of all types
	throughout all areas of Piedmont, equitably and appropriately distributed,
	will give City and school district employees, senior residents, and families
	with children options to rent or purchase housing in town. This benefit will
	extend beyond these individuals, families and groups to the entire
	Community by reducing greenhouse gas emissions in the form of energy
	consumption, and other resources, via the elimination of such actions as
	long commutes and relocations. The energy and water savings and the air
	quality benefits of increasing the residential density in Piedmont can be
	amplified by concentrating new housing sites in centrally located areas such
	as our Civic Center properties, where there is proximity to municipal and
	commercial services, schools, and public transportation. Transportation
	comprises more than half of Piedmont total greenhouse gas emissions, so
	locating new housing on are on or near current public transit lines will help
	to achieve our cities Climate Action Plan 2.0 reduction targets, while serving
	these new residents. We contend that it is incumbent upon the City of
	Piedmont and its current residents to use this Housing Element process as a
	way to begin to make up for the historical inequities in the representation
	of members of diverse income, racial and ethnic groups in our town
	providing housing for a broader population of residents will benefit. I just
	want to last end with it's time for Piedmont to do its fair share in helping to
	address the 21st century challenges of homelessness and climate change
	so.
Francis Fisher*	Thank you for the opportunity to speak. The additional analysis that's been
	done and recognize the urgency under which it has been taken. It seems
	like including downtown Piedmont as an area for housing, including low-
	income housing, would allow us to keep our options open without
	increasing the density of housing and focusing the low-income housing
	along the perimeters of our city. Once further analysis is done, if it's found
	infeasible to coordinate the redevelopment of all of the facilities that Sarah
	has mentioned in with affordable housing, then we'll need to look at other
	has mentioned in with anordable housing, then we inneed to look at other

	opportunities around the city. But why start by illuminating those options? Personally, I see a new downtown, a new downtown that's safer for everyone to walk with new roads and expanded pedestrian facilities. I see a new downtown that has additional housing and that brings students to the schools that are currently underpopulated. I see a downtown built for people with direct access to all of those valuable resources: the pool and Rec Center in Piedmont Park and the Art Center and Gardens that provide us an expert an opportunity to access funds that can be used to build the new police and fire facilities that we so desperately need. I have to admit that tonight has made me sadder than I have expected. I've heard so much more NIMBYism than I'd hoped to hear from my neighbors. I've heard that everywhere is bad. That Piedmont can't be a place for people to live, just us who are already here. But as I look at California's economy, I see we're losing jobs and people and the cultural amenities that make the Bay Area such a wonderful place to live because there isn't enough housing to support our economy. If we don't figure out a way to create housing everywhere, including here in Piedmont, we're looking at an even tougher economic future for all of us. We're looking at a loss of the restaurants that we love and our local businesses. Is it better that people live in fire prone areas and drive hours to urban centers? No, we all need to do our part and put the housing at putting the housing just at the edges of Piedmont at locations that may or may not have any interest in changing their footprint at all. Like the two the properties that have been mentioned on Grand seems to be a folly. We need to look everywhere in the city, including downtown. If we're looking for more students for our schools and people to teach them, we need to find actual ways of building housing and not rely on
Joshua Saffron*	private developers. Thank you. Hi my name is Joshua Saffron. I'm an attorney with the Rudder Law Group and we represent Piedmont for responsible development, which is a nonprofit dedicated to making the City a safe and nurturing community. We did submit a letter dated July 29 which objects to the current draft of the Housing Element, at least the portion of it that modifies that public facilities designation, which folks have been talking about as sort of the central area of the city. We do ask that the letter be made part of the administrative record and that the Council and the City Attorney carefully consider our legal analysis before they do move forward on this Housing Element. I will just say in the shape of comments tonight that I it's a little bit of a clever idea of identifying municipally owned lands and re-designating planning and zoning designations to put multifamily housing on it, but I believe that it's a little bit, ultimately disingenuous and a little bit too clever. You know, the Zeppelin company had this idea of putting lighter than air hydrogen into balloons and transporting people across the Atlantic, and it seemed like a good idea, but ultimately, that hydrogen was highly flammable, and what I'm talking about here is when you're talking about increasing densities twelvefold in a planning document, which ultimately requires modification of Zone B, which right now is currently limited on the residential side to

	single family residential if you're going to blow through that cap exceed even the multifamily density is allowed in Zone C, again by twelvefold number, that kind of a radical legislative change is going to trigger section 9.O2 of the City Charter, which does mandate that modifications to zones need to be submitted to the voters for a vote, and it's our client's understanding that that vote would come back from the people of Piedmont as a resounding no. And so, it's you know why go through the process of submitting this to the State and making promises to the State that this is the way that the City is going to accommodate this housing allocation, when in reality we know there's a combustible gas in this plan that's going to blow up, so that's the gist of our comment. I think we were a little disheartened to see I'm not, you know, blaming anyone in particular, but the staff report did seem to sort of try to pretend that even though this zoning reclassification, a 12-fold increase in density, you know quacks like a duck and looks like duck, that it's not actually a zoning reclassification and therefore would avoid approval by the citizens at the ballot box as required by the Charter and I cite a series of cases and they're basically saying, you know, look, California courts don't accept the kind of trade of not calling a land use duck a duck. It's a duck. It needs to go up for voter approval and it will, and let's make the right decision while we can.
Laurel Plumier*	Madam Mayor and Council members, thank you for all of your hard work on this issue. My name is Laurel Plumier, as I said and I'm the President of
	the League of Women Voters of Piedmont and I'm speaking today on behalf
	of the League of Women Voters of Piedmont. We fully support equal
	opportunity in housing, and we believe that Piedmont should provide its
	fair share. We understand that a number of residents within Piedmont have
	expressed concern over traffic safety and loss of open space that may arise
	as a result of denser housing in our community. While we can understand
	these concerns. We believe they represent the classic "not in my backyard"
	stance that has no place in a community that's striving to provide its fair
	share of housing. We believe that the current Housing Element update
	should include all types of housing available to us in our small community.
	This includes duplexes, triplexes, small apartments, medium sized
	multifamily buildings and more accessory dwelling units rented at
	affordable rates. Embracing these creative and robust solutions instead of
	fighting against change is a necessary first step in doing our part to alleviate
	California's housing crisis. More housing in Piedmont means that more people who work in Piedmont will be able to afford to live here. Seniors
	looking to downsize will be able to do so without having to relocate to a
	different community and young families with small children will be able to
	afford to purchase a home in Piedmont. We urge the City Council to ensure
	that all types of housing in all suitable sites are included in the current
	housing update and I want to emphasize this last point. Piedmont is a small
	community, and we need to take advantage of all sites available to us if we

	solutions to use the properties that are owned by the City of Piedmont,
	including those that are in the city center. Thank you.
Andy Madara*	
Andy Madera*	Hi everybody, good evening. Thank you for giving me this opportunity to address all of you and I'm changing what I'm saying based upon some of the comments that I think we just heard. I think we just heard basically that preserved downtown Piedmont people signal what their intention is when you have a group that was formed just a couple of weeks ago, and when you have them, hire a lawyer who then starts commenting, they're pretty clearly telling us what their intention is. But I think that despite that fact, we still have to do the right thing, which in this case is really make housing and specifically make affordable housing available for people in City of Piedmont. We're really talking about people who do not live here now, because they are priced out because they were legally barred from living in the City of Piedmont because we had racist laws that excluded them. And so, I really think that we have to stand up to that sort of bullying that we really have to consider the best options in the Housing Element that will to do the thing that we ultimately want to have happened, and that is really expand the number of people that can live here that will be invite people that are Black and brown to live in the City of Piedmont in the way that is really, that Piedmont is very exclusive right now. I'd also, again, looking at some of the proposals right now, pushing the amount of density down on Grand Avenue while it pushes out the number of units that need to get absorbed so that you don't have to show anything to downtown, I don't think it's ultimately feasible. We know that we don't have landowners that are going to be willing to sell there, and I think the math doesn't work. I know that the math can work to do affordable housing downtown, and I think if we really considered all the sites that are available downtown and do a master plan like the City has considered doing in the past for downtown, that we can accommodate this. Years ago, when the City wanted to build again, we were talking about the pool years ago a
	downtown when what we want to do is serve affordable housing. Thank you.
Rod Boothby*	Thank you everyone for giving me the time to speak with you all. I want to
•	convey a single idea. Teachers are lower income. California doesn't pay
	them well. We don't pay them well. The people we are considering who
	could be in the housing that we create downtown, spread throughout the
	city, at the edges, everywhere are the people who teach our children. They
	are the people that we move here for. Community is wonderful. The people
	who are our neighbors are wonderful. I don't sure we'll all agree some of
	them have some interesting views. Some of them arewe have a diverse
	5
	set of ideas, obviously. But, the core that holds this community together.
	set of ideas, obviously. But, the core that holds this community together, more than anything else, is our amazing schools. And if we can figure out a

observation Maybe Oak fabulous ap mentioned done with h support wh think she's what four o density was threats bec	, that way we can control it. Another speaker made a great a about how Grand Avenue could be a Parisian boulevard. land can get on the same page and make it 3, 4, 5 stories of artments over great retail. The Protopapas project you on Piedmont Avenue at 51 <sup>st</sup> , it's a great example of work to be high quality, it's not super tall, so at any rate, just want to at you're doing and also point out the Deb Leland petition. I characterized some good perspectives and that photograph of or five units of housing could look like, that doesn't look like high a just really good. So anyway, keep going, ignore the lawsuit ause they're always going to come out and just do the right k you for your effort.
Robert Berger* (No respons	se / bad connection)
	I'd like to first thank the City Council for the additional forms
	ted for the public input on this very appreciative of that. First

-	
	thing I'd like to comment on is this notion of Piedmont's fair share. It's a very emotional concept. I'm not certain how you quantify it, and I challenge anyone to come to quantify that. And I think it's when you when you look at what, that housing is a problem in California, that really we can't put the shoulder of that problem on the City of Piedmont, and I'm not opposed to, you know, increasing housing, but this notion that somehow we have some sort of duty to solve global warming and right the wrongs of the past etc., and then we must do this by the current plan and changing the City Council to me, I think, is preposterous. I want to express that the characterization that the zoning changes could be accomplished without a vote of the citizens it really just shocks me that people that think that are so close to where I live. I just feel it's a real breach of conduct. I think the notion that we should just ignore legal threats by I think pretty accomplished attorneys, I don't think it's worked out very well in Piedmont's 10-year, 15-year past with legal issues. Look, I hear that people want change, people would like to you know, turn Grand Avenue people into Paris. You know, Paris is Paris. Go to Paris if you want Paris. Look, it's fine for people to want to change Piedmont to look different, do whatever they want, etc. It's also fine for people in Piedmont that don't want that so, look live and let live, you want it fine, OK? But the majority of people don't want such a drastic change in such a short period of time. So, I just wish that, you know, the City of Piedmont to I thank them for looking at these other alternatives and to continue to listen to a wide variety of people. Thank you.
Kristen Harknett*	Hi happy to be here. My name is Kristen Harknett. I live in central
	Piedmont. I live on El Cerrito Ave near Dracena Park and I've lived in Piedmont for eight years. It is a great place to live. I've been following the housing element process for the past few months and have really appreciated the Piedmont is home website. The articles I've read in the Piedmont Post, etc. and the multiple opportunities to hear presentations and to provide public input. Through this I've learned a lot and right now I am 100% on board with an all of the above approach to the Housing Element zoning. All of the above as an approach is essential, and as an earlier speaker said, without Civic Center on the table, everything gets harder and when I think about the Housing Element, one way I think about it is as a moral issue. We've got an affordable housing crisis, a homelessness crisis and every city, including Piedmont, has to do something and I hope that Piedmont will do at least their fair share. A bold housing element is the right thing to do, but as we've heard, many speakers articulately expressed- - Megan and Frances, the representative from the League of Women Voters, Rod and many others I want teachers to live in my community. I want them to be able to afford to live here. I want nurses and 1st responders, retirees and young families, to be able to live here. I felt very lucky to be able to move here and to be able to afford to live here, but just barely, and I find a socio-economically diverse group of people to be my neighbors, because as Rod so eloquently said, these teachers, they're low income and they're really the lifeblood of our community. The final thing I

Гг	
re: be Pie pla ve ca	ant to say is that we are so lucky to have a dedicated and expert group of sidents to our policymakers who are planners, architects and who have en volunteering so many hours to think about creative ways for edmont to do their fair share. And although Piedmont is a very small ace, we can make a big difference by doing our fair share, but by doing it ry creatively and expertly and showing other cities how it's done, and we n take a great deal of pride in that. Thank you. ello hi, this is Tracy Woodrow, I am a long-time resident of Piedmont and I
reacha ha fou an en no the wa affi an be ma co co be up an co co be up an co co be up an co co be up an co co be up an co co be up an co co be up an co co co be up an co co co be up an co co co be up an co co co be up an co co co be up an co co co be up an co co co be up an co co co be up an co co co be up an co co co be up an co co co be up an co co co be up an co co co be up an co co co be up an co co co be up an co co co be up an co co co co co co co co co co co co co	ally want to applaud you for all the many public processes that you've d up until this point, and I also think everyone agrees we are very rtunate to live here, and we have a real opportunity to improve our city d create a more vibrant and diverse community and I really want to nphasize all the comments about how we should be looking forward and it looking backwards. I also took this time to speak to support the 'all of e above' approach, but the last speaker spoke so eloquently about, and I ant to name that we should increase housing, particularly multifamily fordable housing in all the areas, including Moraga Avenue, city center, d Grand Avenue. Though I want to also want to be cautious about that cause it's not clear that the City owns that land on Grand Avenue, so they ay not be a realistic option, which would re-up how important it is to nsider the city center upgrading facilities and Piedmont is already mmitted to upgrading facilities in the Civic Center. The high school has en upgraded. The pool and Community Center has already been igraded, so it makes a lot of sense to integrate improving the City facilities d to add a modest housing that fits with the rest of downtown, including nsidering upgrading the tennis courts. And by having affordable housing, rticularly in the city center, we could help contribute to our climate hergency, and reducing our climate footprint because it would allow ore walking, access to transit and I just think this is a red herring about ild safety; well, children could be walking to school. We could redesign e downtown pedestrian safety, and that there will, again, be public ansit access so just want to also just note that you have had a very long occess of outreach. People have seen the beautiful signs that have been t up through town. Many of the people on this call participated in that occess and I think now it's the time that we have an opportunity to really ake change. Change is what we need. We have a housing crisis. Piedmont ould do its fair share to participate with th
to	anks, Mayor King and members of Council. I appreciate the opportunity
	anks, Mayor King and members of Council. I appreciate the opportunity speak to you tonight about the Housing Element. I guess I have three ings that I kind of want to cover with you all tonight. First of all, from a

transportation perspective I've heard a lot from folks about concerns about Civic Center and concerns about safety and as someone who's been a transportation planner and a city planner more than twenty years and as someone who works professionally in this capacity now, I just want to make sure to allay any fears that folks have, and honestly, I would say one of the best things we could do for safety in our Civic Center area is to put a little bit more housing to make it possible for people to walk to the places that are so walkable there and many other folks and spoken about that tonight, but just that's not something that we should be concerned about. The second thing I want to say sort of stepping out from that, a little bit is: one of the main goals of the housing element process as it's evolved over time and as it exists now, and you all know this, is to affirmatively further fair housing. And if we're honest with ourselves, Piedmont has not historically done that, and we know that to be true, and if we're honest with ourselves, the Bay Area hasn't done it, and California hasn't done it, and anybody who's been down to the freeways, who's been to any of the parks or other centers in Oakland, who's been to San Francisco and other areas all over the Bay Area. You see the results of this. You see the number of people who are homeless. You see people living in camper bands in tents all over the place. This is not the result of some fluke thing. This is the result of cities from across California not doing their fair share, not contributing that. And as much as there are people out there who are thinking like, we can sue and the City gets a right to vote as residents, the State is watching that too and that's going to be a concern that the State is going to look at, and could be a thing that leads ultimately to City of Piedmont no longer having land use authority, and I think you really need to take that in consideration as you think about this tonight. And then the last thing I really want to say to you is City Council members and I everybody has made such excellent points about why we need to include the Civic Center and all the other sites. This is ultimately going to reflect on you as leaders. You have an opportunity as a group of people to look, think about to say to the residents of Piedmont: the future that we have in front of us in Piedmont and in society in general, has the potential to be very bleak. We're coming out of a pandemic. We face the very real specter of climate change that's out there. There are major safety issues on our streets, and we can either embrace that and say we're going to do something about this, we're going to look for ways to address this and one of the main things we can do as a society is really think about bringing more people into the cities that we already have, or we can turn against that. And don't let the fears that are being created to say as a city that Piedmont can't do it. People can't do this. You have very talented people that can help you. And if we're going to look at these things and say these are impossible, then that is really, frankly, a city that I don't think is worth living in I don't think you do either, thank you. Hope Salzer\* Hi, thank you very much. First, I just want to say like many others have that I really admire and appreciate the thorough, thoughtful, and lengthy deliberations that all of you are Council members, staff and consultants

	have done our on our behalf of this process to meet our housing responsibility, it's, as I said, admirable and really appreciated. So I just want to express my opinion, which agrees with the position expressed by Frances Fisher, Kristen Harknett, Megan Bennett, Tracy Woodruff, Hugh Lodge, Mora Chapman, Deb Leland and the League of Women Voters and the gentleman who envisions an approximation of the charm and urban beauty of the Parisian boulevards in Piedmont. As these speakers emphasize, building sufficient incremental housing is difficult, and all properties, regardless of their current ownership which qualify for housing redevelopment, should be considered or need to be considered. I think in a good faith effort to build real housing for real people, I share their optimism that increased density and a Town Center redesign will make our pedestrian and school areas in fact safer and invite new members to join our community and it seems like the numbers says, you know, say everything that even with 587 new units, Piedmont will still be a relatively small town. I don't think we need to fear that we will, you know, Manhattan-ize Piedmont. I also share Mr. Boothby, Rod Boothby's regret in hearing the objections to development in the city center in the name of student safety. Some of these newer, low- and moderate-income residents may be the very junior rank firefighters that were sworn in in our last City Council meeting and that who have pledged their lives to protecting all of us, I think we should be so fortunate if those first responders would elect to live in central Piedmont. I also agree humbly and reflect with humility on my own and my husband's family journeys to the US, however many centuries ago that was, and that the space and welcome that was made for our families in, you know, long ago communities and I'm not so long over here in Piedmont. So thank you very much.
Xavier Woodruff Madera*	Hi, I'd just like to say before anything else that I dislike public speaking, it is not easy for me and even though it's not easy for me, I'm willing to do this relatively difficult task for such an important issue as the human right to housing. I've lived in Piedmont all my life. I graduated in 2017, and I think that we should build affordable housing here in Piedmont. I had quite a few notes about how we could make affordable housing possible to build here in Piedmont, you know how it would help the community, how it would make it a more diverse place, but I don't think that the issue is ultimately whether or not it is possible to build affordable housing in Piedmont, but whether or not we want to, and whether or not we want to help people, to give people an opportunity to live here and to give them a basic human right, a roof over their head, and so I think it it'll really come down to whether or not this community wants to be dumb, you know, wants to wants to help people or wants to avoid building affordable housing in Piedmont.
Georgina Russell*	Hi, thank you. My name is Georgina Russell. I was raised in Oakland, CA. I now live in Piedmont. I just wanted to start out by saying thank you for all the work and the progress that you have made since the last meeting.

	Covering the Housing Element. Today I'd like to firstly, urge the Council to take your time in coming up with the right plan. And I say this particularly in light of the macroeconomic/economic environment which is changing quickly. Specifically, we are witnessing the Federal Reserve raise interest rates at a pace that's unprecedented in my lifetime. This is resulting in home price declines in Piedmont and surrounding areas, which started in just the last few weeks. Alongside this is that California saw its population decline last year and we will likely see that again this year. Given the COVID pandemic has enabled increased mobility, many California residents continue to relocate to low or no state income tax jurisdictions, such as Texas and Florida without having to change jobs. These two factors could increase the likelihood that California's affordable housing needs decline versus that outlined years ago when our allocation was determined and resultingly, we may see an about-face by the government on the Housing Element. Therefore, we should not submit our Housing Element early. Secondly, I'd like to encourage the City to work with a sense of urgency to create a special zone for Grand Avenue with a much much higher density. I understand that this may require a ballot initiative and it is for this reason that we need to move quickly. I believe that with only with such rezoning, will we be able to achieve the goals for affordable, inclusive housing that is desired by many of the housing advocates who've attended this meeting tonight. Thank you.
Alice Talcott*	Thank you good evening and you've heard from a lot a lot of great comments tonight, and I know everybody is tired, so I'll try to keep this really short. Just want to say that I, you know, really "ditto" to a lot of the
	comments you've heard on why we need to build affordable housing throughout the whole community and that you know, I'm really the thing I'm most concerned about is that you've moved all of the lower income, well, not all, but a substantial part of the lower-income, we read an
	obligation from the Civic Center to the two sites on Grand and my concern there really is not because I think those are inappropriate sites for affordable housing, because I don't think they're likely going to be feasible.
	You know they're privately owned, so that means that the owners have to be willing to sell. It gives them a lot of leverage in that negotiation, which
	means it's going to be hard to get those at any kind of good price. They also have functioning businesses on them, you know, highly functioning businesses. You know, oftentimes when commercial real estate is
	redeveloped, it's because something has gone out of business. You know, in this case, it means not only you know, is it going to make those properties worth more, but it also means in that an affordable housing developer in
	taking the financing comes with IT requirements that they have to do commercial relocation of existing commercial businesses, that can be very
	expensive and you know some of those buildings have had multiple tenants in them. That's going to make it a very difficult site to develop, even if you could get control of them. So I what really does concern me is that those
	are being sort of, you're giving up the Civic Center sites which have so many

	more, really advantages in actually making them developable. The City has, you know, has control over the land, it can make the land available below market price to make those projects more feasible. But it also has a lot more control over what's developed there. You know when you, a private site and they're coming to you, there's not a lot of under density bonus law, there's not a lot of things you can do, but on a City-owned site you can have a whole negotiated agreement, and so I think it really makes those just, much more possible that those will be the kind of affordable housing that people are saying they want and they can fit into our community really well, so I just really encourage you to go ahead and put back up sites in the Civic Center. I also think, you know, it's highly unlikely HCD, I know you're going to do some analysis, but weather HCD is going to even approve those two sites is pretty debatable, so you might just, I suppose you can find out, but you know, I really encourage the Civic Center sites to come back in. Thank you.
Audrey Wagman*	Thank you. Thank you for the opportunity. I live in the Civic Center, and I have to tell you traffic is a nightmare. It's one of the reasons that they gave resident parking to us because it is so awful. I see kids and cars and contention all the time. It has three schools. It makes it very difficult for cars, especially when schools are in session. Right now, it's not terrible. I kind of like the summer because I can find parking spaces. Also, I would like to say that this area has a very low walkability score. You can't walk to stores. Yes, you have Mulberry, but if you're in affordable housing, chances are you don't want the prices at Mulberry. Transportation is here, but you only have the 33 bus running right now and it doesn't go a whole lot of places. I don't think that Civic Center is a good source of housing. I would hate to see the Fire Department and the Police Department not be in the center of our town where they are available to everybody here easily with the same sort of distances. You put them on the edges or the fringes, they're harder to get there, and certainly Moraga is not a great place for the fire engines. A lot of traffic there also narrow roads and windy. I liked the idea of housing throughout the area, but not close to 20% increase in housing and the simple, actually it's more than that because the number that you're proposing increases our number just way more than any other part of the city. I also have a question about whether or not there is a way to challenge the State, not that we need to put in affordable housing, but the number of units 587 is almost a 20% increase in the number of houses in our community. It seems awfully large. Thank you.
Jill Lindenbaum*	Hi good evening. Thank you guys. I do not envy your position and I really appreciate all your hard work as well as the staff's to date. I am going to try to keep it short. I really don't, I am disappointed with the staff recommendation on removing the city center possibilities because at this point that's what they are if they're left in the Housing Element and to take anything off the table at this point seems premature, and as you guys, we've all been talking about this master plan, which really could be a policy

	baked into the next Housing Element. So if they go hand in hand, then we will come out knowing if there are viable sites with all of the concerns being addressed, and if they're not viable, then we're going to be going through the same exercise that we're going through now: trying to find a different place, but you're removing the sites early before we're looking at a master plan, and it just seems premature, and I really want to understand because I was trying to follow the presentation earlier by the consultant and nothing seemed impossible to me. It was, 'get creative' and 'it's complex' and I don't know how that led staff to say take it out. And I really would like, I really hope that you guys talk about that at some point this evening, because it really is confounding to me. How that just happened? Yes, we'll have to pencil out the numbers, but it's still very early and we can see what's available. And if it's not the best thing for the City, then let's take it off and find you know, we'll reallocate those units and I just want to say getting Mullberry's permitted took three years, so we were looking for a good cup of coffee and a sandwich then, so I know change is scary for people and everyone was against this project that enhanced Piedmont, you know a million-fold, so I just want people to consider that change isn't always bad. And if we're talking about congestion in the center of town, then with a plan it can be improved and I'm just going to leave it at that because I think you guys get where I'm going with it. Thank you again.
Bridgett Harris	OK, all right I will. And then it's very specifically, diagrams should have been shown. Here are the areas we're considering. They're just in the possibility of Housing Elements. We're not necessarily picking them, but we're just looking at them right now. Here's the number of units in each one. How many are we putting in the Civic Center area? How many on Grand? How many on Blair? It's all, it was all too brought to the public I think a little bit too late. Recently we all received this postcard. I mean honestly, it first went into the garbage can and then I thought wait a minute, I think it says Piedmont. Then you realize you have to see a QR code to really get the information. Well, it should have been printed out. I think a lot of residents of Piedmont would have appreciated all this information in writing instead of in the QR code or where you have to go onto a website. The second point I want to talk about is voting. I think that eventually, maybe in 2024, we'll find out about the Housing Element and the mandate, and if it is legal, but that's neither here nor there. What I am interested in though is the this: your position that a vote is not necessary to change the zoning and I think what we're doing whether we are taking public lands and then I think the word was divvying them up, giving parcel numbers to them and then changing those public lands which are in one zone and converting them to multifamily zones. That needs a vote of the people that should be, that concept of changing the vote requires, I mean changing the zone requires a vote. You may go through with it in any event, but I think it does portend that we are going to have some future litigation on that and that's going to further delay u. And then the final point is that the penalties really further

	input. The penalties? What are the penalties? The penalties are: we're going to lose State funding? Do we get any State funding? The next penalties, possibly we lose this funding. The A1 funding. That goes to the developers. It doesn't even go to us. And then the third penalty is that possibly there's financial penalties of 10 to 100,000? That requires a court order. The State can't do this. It requires a court order. So in conclusion, I think we need more time. We need more input and we need the vote of the people.
Ben Mant	My name is Ben Mant: I've been in Piedmont for about 10 years. This is my first time actually attending so this is all a little new for me. Overall, I want to thank you. I'm not going to go into all the details of how much great work you've done, but I do appreciate it. I think everybody does appreciate the great work. I do want to reiterate that I'm also not totally clear as to where all the units are now located or where we're talking. I think a simple infographic would be great. I've gone through this site. I actually filled out the whole thing with the puzzles and stuff like that I sent emails. And then I perused the 107 page, I'm not great with detail, I need simple infographics, PowerPoint, that type of thing so that would be helpful. I do want to say, I mean, I do get this, I'm very supportive. I'm a first generation college student. I grew up very poor and there were times we did not have a house and we had to live with other families so this rings very true. I understand this. I've worked a lot with a lot of families over the years. And so I am supportive, but I do feel that we have an issue with just how concentrated and how we're talking about the downtown. So to have more than 25% of the units within two blocks does not seem very spread out to me. I know we talked about putting it all over town. That seems very concentrated to me. I know and I actually really like the plan today of just starting to look at other locations down on Grand Avenue, I do think that the bulk of the inventory should go on Grand or Moraga. I think there's for the services, the locations and stuff like that, as well as the space I think those do make a ton of sense, and I think even when you do that, if I understand the plans correctly, there's still units in Mulberry and all, and the banks and whatnot. So there's still 50 to 100. I'm not sure how many units are left, but, still quite a few downtown, I think the key thing is when you have three schools, you have the City services with police and fire trucks coming in in and o

Elise Collins*	Yes, I thank you so much again, for all you're doing and staying up late and doing all this and I know you're getting our appreciation. Change things difficult. One of my teachers, my yoga teacher says, "staying the same is hard and change is hard. Which do you want to choose?" So, with that I want to say that I also would like to see some of the sights in the city center put back on the table and the reason I say this is because my family has lived in the center of town since the late 1960s, and the reason we moved here like many was because of the schools. And because my mom never drove a car. We also, my mom had a career and many of the moms at that time were stay at home moms. I'd say like 95%, 90%. And the reason I'm saying that is because the whole economic model of the family has changed, and that allowed us to buy a house in Piedmont and living at Newman in the city center was so beneficial to our family because we took the bus everywhere. My mom didn't drive, so I could walk to school. I walked to school every day from kindergarten to high school. I also was hit by a car on Highland Avenue in the 1970s, so I know that this city center has not always been safe, but I agree with Hugh, who has a lot of expertise in transportation, and I think that we can redesign that the city center. The reason I think it's so important to have units in the city center, sorry I'm tired, is because of the schools because I think it's so important for families to walk to school and for people to have that ability to get on the bus and to go places. I want to say also that one of the things I haven't heard all night is that we are a high opportunity area and what that means is we have our schools. We have our parks. We have this beautiful community and that is why we're being asked to build so many units, because for so many years we said no, we didn't grow. Our population has not changed while the rest of the area has changed and for the school. Two hundred students, we are asking for 200 students, so we ask them to apply
	declining enrollment and are having, you know there's a lot of issues, and it does not look good for us. Thank you.
Ahil Saha*	I just wanted to just briefly share just a little bit of my background. My mom is Black and my father is from India. I grew up in Louisiana and I remember, you know, driving down the street as a child and seeing the Ku Klux Klan handing out flyers and so you know, I've seen racism kind of upfront and close as a result of that and, you know in Piedmont, we moved here we wanted diversity. That was very important to us, and I feel that sometimes the racist term or racism is thrown out pretty casually and I don't think that. You know, I support the Piedmont citizens for responsible community and I feel like everyone there has good intentions. I don't think racism has
	anything to do with what they're doing and I, you know, don't want development to happen downtown and I just wanted to throw that out

there because I know this is kind of a heated topic and you know, and I
think that's a someone who's actually seen it and you know up close I
wanted to share that perspective. So thank you so much.

\* = public comment via Zoom

#### POST COMMENT DEBATE SUMMARY

Please find the meeting minutes for the August 1, 2022 City Council meeting at: <u>https://piedmont.hosted.civiclive.com/common/pages/DisplayFile.aspx?itemId=18828355</u>.

# Section E.12

# HOUSING ELEMENT UPDATE HOUSING SPECIAL PLANNING COMMISSION MEETING SUMMARY

Format: In-Person & Zoom Virtual Meeting | January 12, 2023 - 5:30pm

The purpose of the Special Planning Commission meeting on January 12, 2023, was to hold a public hearing, present changes to the Draft Housing Element Update, and consider a recommendation to the City Council to adopt the 2021-2031 6th Cycle Housing Element and the Initial Study and Negative Declaration prepared pursuant to CEQA for the 6<sup>th</sup> Cycle Housing Element.

The Planning Commission meeting was held both in-person and virtually via a Zoom Meeting on Thursday, January 12, 2023, at 5:30pm. City staff and the consultant team (Lisa Wise Consulting, Inc. and Plan to Place) facilitated the meeting. The agenda, presentation and staff report were posted on the project website: <u>piedmontishome.org</u>. Approximately 8 members of the public attended in the Council Chambers and an unknown number participated via virtual meeting format. The meeting minutes posted to the City of Piedmont website (Piedmont.ca.gov) are the record of the meeting. The meeting agenda is outlined below:

- 1. Piedmont 6<sup>th</sup> Cycle Housing Element Update Recap
- 2. HCD Draft Housing Element
- 3. Recommendation and Next Steps
- 4. Public Hearing
- 5. Planning Commission Recommendation

#### ATTENDANCE

Meeting participants: approximately 8 attendees

#### **City Staff**

- Kevin Jackson *Planning and Building Director*
- Pierce Macdonald– Senior Planner
- Mark Enea Administrative Assistant

#### Planning Commission

- Rani Batra Chair
- Jonathan Levine (not present)
- Douglas Strout
- Justin Zucker (Alternate)
- Yildiz Duransoy (not present)

#### **Consultant Team**

- Lisa Wise Consulting, Inc. (LWC) David Bergman, Kathryn Slama, Stefano Richichi
- Plan to Place Paul Kronser

#### **MEETING SUMMARY**

Chair Rani Batra brought the meeting to order, welcomed public attendees, and explained the purpose of the meeting. The meeting moderator, City of Piedmont Administrative Assistant Mark Enea, then gave an overview of the format of the meeting, including the protocol for the public comment section which occurred both in-person and virtually. Kevin Jackson then provided an introduction to the Housing Element Update process and past engagement process.

Kathryn Slama (LWC) presented a summary of the staff report and recapped the Housing Element process, followed by a summary of the changes since the release of the public review draft. Karly Kaufman from Rincon Consultants then provided a brief overview of the Draft Initial Study and Negative Declaration that was prepared and the findings and next steps. After the presentation concluded, time was given to the Planning Commission members to offer comments and ask any clarifying questions. Wrapping up the presentation, Kathryn then summarized the City Staff recommendation to the Planning Commission and reviewed the next steps in the Housing Element update process.

After the presentation, the Planning Commission members were invited to make comments, ask questions of City staff and the consulting team, prior to hearing public comment. Next, the Planning Commission opened the public hearing and members of the public were asked to make any comments where speakers were allowed up to three minutes to voice comments, and there was not a cut off on the number of speakers. Following the public comment period, members of the Planning Commission led by Chair Batra asked City staff and the consulting team some clarifying questions from the public comment period. After comments and discussion between Commissioners, City staff, and the consulting team, a motion to adopt the Housing Element Update was made and roll call vote was initiated. The motion was passed 3-0 by the Planning Commission to recommend the City Council adopt the 6th Cycle Housing Element Update with revisions necessary to address HCD comments and adopt the Initial Study and Negative Declaration prepared pursuant to CEQA for the 6<sup>th</sup> Cycle Housing Element project.

#### PLANNING COMMISSION COMMENTS AND CLARIFYING QUESTIONS

For a summary of Planning Commission questions and discussion, please see the Planning Commission Meeting Minutes, available <u>HERE</u>.

#### PUBLIC COMMENT

The table below includes public comments in the order they were received.

Commentor	Comment
Deborah Leland	I've been following the process, two things I'm confused by: 1. PC taking up this item before HCD comments have been received, is PC foregoing HCD feedback? or will the Council

approve without HCD input. 2. CEQA process - different then what was scoped out at the
beginning at the process. We would value the actual environmental review, when GP and
Zoning amendments will be made. Make sure impacts are looked at together sooner than
later.

# Section E.13 Miscellaneous Outreach Materials



### FAQ Zoning Regulations, Article 34 of the California Constitution, Voting, and Consequences

September 13, 2022

## 1. What zoning-related actions are proposed in the current draft of the City's 6<sup>th</sup> Cycle Housing Element? When do the zoning-related actions occur?

The adoption of a Draft Housing Element does not enact any modifications to the Zoning Ordinance. The Draft Housing Element includes policies and programs that call for revisions to the Zoning Ordinance that allow for the housing described in the Element. Implementation of modifications to the Zoning Ordinance is expected to occur within 3 years after the Element's adoption and will be subject to public review, community meetings, and consideration by the Planning Commission and City Council.

Proposed zoning-related changes in the current draft of the City's Housing Element include revisions to regulations related to building height, setbacks, lot coverage, floor area ratio, on-site parking, the number of dwelling units per acre (density), and permitting processes. The specific changes will vary by zone. The proposed implementation of 6<sup>th</sup> Cycle Draft Housing Element does not include properties to be transferred from one zoning district to another, nor includes any program that would reduce or enlarge a zoning district boundary with respect to size or area.

# 2. What zoning-related actions trigger a vote of the electorate under Section 9.02 of the Piedmont Charter? Does Council approval of the 6<sup>th</sup> Cycle Housing Element automatically result in revisions to the City's zoning regulations?

No. While the draft Housing Element includes policies and programs to revise the City's Zoning Ordinance, those actions would require the City to go through a robust public process following approval of the Housing Element before any such changes are considered and effectuated. Programs under the Housing Element, such as zoning changes, must occur within 1-3 years, depending on the date of adoption deadline. An action to adopt the Housing Element does not result in automatic changes to the City's Zoning Ordinance.

## 3. After the Housing Element is certified, when and how do the changes to density (and other zoning changes) take place?

In order to be in compliance with State Housing Element law, local jurisdictions in the ABAG region, including Piedmont, must implement significant policies and programs in their adopted Housing Elements within three years of the required adoption deadline of January 31, 2023. However, if a local jurisdiction fails to adopt a 6<sup>th</sup> cycle Housing Element by May 31, 2023, implementation of significant policies and programs must occur with 1 year of the adoption deadline.

Revisions to the Zoning Ordinance is a public process that requires community engagement and several public meetings. Community meetings generally occur before and during the drafting of a revised Code. The revisions are posted for public review and comment. The Planning Commission reviews the revisions and makes a recommendation to the City Council, which is the decision-

making body. Revisions to the City Code are by ordinance, in which the revised Code has a first and then second reading before Council, and which goes into effect 30 days after the second reading.

#### 4. What provisions of the City Charter might be applicable to the Housing Element update?

According to the City Charter, a vote of the electorate is required if the City were to propose extending or reducing the boundaries of any specific zone or changing any property from one zone to another. The Charter does not require a vote if the City changes uses or densities within a zone.

#### 5. What is Article 34 of the California Constitution?

Article 34 of the California Constitution provides a voter approval requirement prior to approving a "low rent housing project," which requirement is subject to several exceptions. The issue of whether voter approval is required in a given circumstance is dependent upon the details of a specific project.

### 6. If the Housing Element provides for the development of affordable housing, does Article 34 of the California Constitution require that the Housing Element be put before the voters?

No. Article 34 of the California Constitution does not impose a requirement on public agencies to place planning documents such as Housing Element revisions before the voters.

### 7. Would a vote of the electorate on the City's Housing Element or zoning regulations provide the residents of Piedmont more control over the type, density, and location of housing in Piedmont?

No. Even if the electorate took an action to vote on the Housing Element, the outcome of the vote would not eliminate any requirement for the City to comply with State law to meet the City's RHNA obligations.

### 8. What are the consequences and potential penalties that the City could face if it does not have a Certified Housing Element by the May 2023 deadline?

Under legislation enacted in recent years, if a city does not comply with State law, a court may limit local land use decision-making authority including the loss of the right to approve or deny certain projects. Additionally, a city without a certified Housing Element can face significant fines and litigation. In effect, if a city does not plan to accommodate new housing units and growth in their community, the State of California will decide how the growth will occur, thereby diminishing rather than enhancing local control.

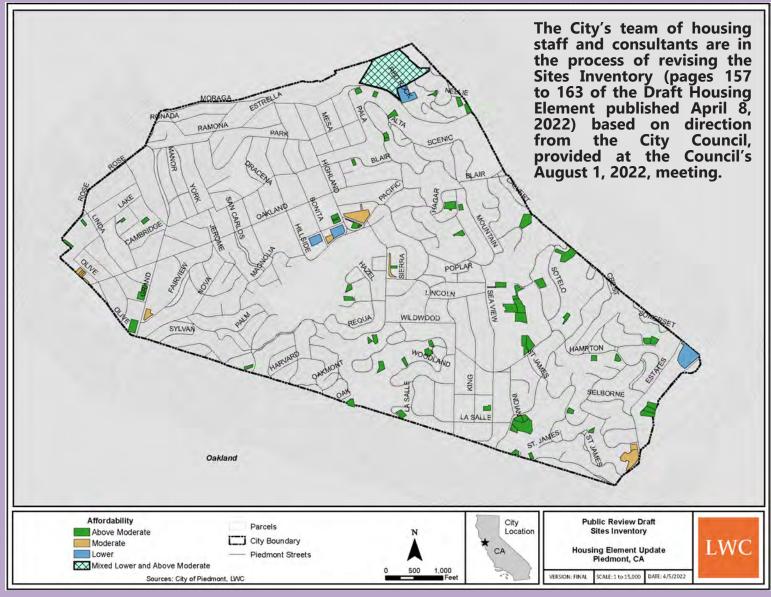
Conversely, an HCD-certified Housing Element makes cities eligible for numerous sources of funding and grants, such as Local Housing Allocations, Affordable Housing and Sustainable Communities Grants, SB 1 transportation funding for roadways and bridges, CalHOME Program Grants, Infill Infrastructure Grants, Pro-Housing Designation funding, Local Housing Trust Funds, and Regional Transportation Funds (such as MTC's OneBayArea Grants). These funding opportunities would not be available to the City if it does not have a certified housing element.



## 6TH CYCLE HOUSING ELEMENT CONSIDERED SITES FAQ

## Q: The EBMUD reservoir site and other sites that appear available for the development of housing are not included in the Draft Housing Element Sites Inventory. Why not?

**A:** Using guidance from HCD, City staff and the consultant team undertook a comprehensive review of properties across Piedmont to identify potential housing sites. This systematic analysis was further refined by input from the community. The table on the following page includes sites that were considered by City decision-makers and consultants but are ultimately not included in the Sites Inventory at this time for the reasons listed in the table.



Note: The Sites Inventory does not obligate a property owner to change how they use their property nor force a property owner to develop if it is not in their best interest to do so.

**CONTACT:** piedmontishome@piedmont.ca.gov https://piedmont.ca.gov



JOIN US AT: piedmontishome.org

Page E





### 6TH CYCLE HOUSING ELEMENT CONSIDERED SITES FAQ

#### Sites Considered But Removed From Sites Inventory Piedmont Draft 6th Cycle Housing Element

	Pledmont Draft oth Cycle Housing Element			
Address/ Location	Known As	Size	Reason Not Included or Removed	
Blair Avenue at Scenic Avenue	EBMUD Reservoir	9.66	City staff met with EBMUD on March 4, 2021, at which time EBMUD confirmed their plans to renovate the Blair Reservoir. Renovation must be completed before EBMUD will consider dedicating any of the Reservoir property to housing	
Highland Avenue 700 Block	Highland Strip	0.32	At its June 20, 2022 meeting, the City Council directed staff to remove this property from the Sites Inventory.	
Vista Avenue at Bonita Avenue	CRTC (Corey Reich Tennis Center)	0.70	At its June 20, 2022 meeting, the City Council directed staff to remove this property from the Sites Inventory.	
120 Vista Avenue	City Hall & Veterans Hall	0.83	At its August 1, 2022, meeting, the City Council directed staff to remove this property from the Sites Inventory, subject to additional analysis.	
801 Magnolia Avenue	Piedmont Center for the Arts	0.31	At its August 1, 2022 meeting, the City Council directed staff to perform fiscal analysis on the feasibility of siting moderate-income housing on this site and to analyze locating the housing elsewhere.	
Highland Way	Roadway between Wells Fargo Bank and Piedmont Community Church	NA	As a public right-of-way, this area does not qualify as a developable parcel and does not meet the criteria to be considered as a site for housing.	
198 Oak Road	Davie Tennis Stadium	5.0	The City of Oakland owns this property and does not have plans to discontinue its current use as a recreational facility.	
(35) Prospect Road	Vacant EBMUD Parcel	0.15	EBMUD water supply line runs underground through this lot. Cannot build atop pipeline and too costly to relocate to the public right-of-way.	
(1100) Harvard Road	Vacant EBMUD Parcel	0.43	EBMUD water supply line runs underground through this lot. Cannot build atop pipeline and too costly to relocate to the public right-of-way.	
1507 Grand Avenue	EBMUD Pump Station	0.11	EBMUD water supply line runs underground through this lot. Cannot build atop pipeline and too costly to relocate facility elsewhere.	
5000 Piedmont Avenue	Mountain View Cem- etery	2+	A small portion of Mountain View Cemetery is in Piedmont. The State of California has established rigorous laws applicable to land designated as a cemetery. There is a presumption under the law in favor of leaving the land undisturbed.	
Parkland	<ul> <li>Piedmont Park</li> <li>Dracena Park</li> <li>Linda Dog Park</li> <li>Crocker Park</li> </ul>	NA	<ul> <li>Under state law, cities are required to identify surplus public land that can be used for housing. In 2019, the State took the following actions to make public lands available for affordable housing development:</li> <li>An executive order to make excess state land available for affordable housing (E. O. N-06-19)</li> <li>Strengthening enforcement of the Surplus Lands Act (AB 1486, Ting, 2019)</li> <li>Requiring cities and counties to inventory and report surplus and excess local public lands (AB 1255, Robert Rivas, 2019).</li> <li>However, pursuant to Government Code Section 54220-54232, land designated for parks is not "surplus and excess public land."</li> <li>At its August 1, 2022 meeting, the City Council added Blair Park to the Sites Inventory on the recommendation of City staff in order to study changes that may be needed to Moraga Avenue, Coaches Field, and the City Corporation Yard to identify locations for new housing and to improve public facilities and open spaces in Moraga Canyon.</li> </ul>	



JOIN US AT: piedmontishome.org





#### What is the Housing Element, and why does it have to be updated?

The Housing Element is a key part of a city's General Plan and must be updated every eight years, per State law. The current project will update the Housing Element for the period of 2023 to 2031. This time period is the 6th Housing Element cycle. The Housing Element update will set forth the City's goals, policies, and actions to address new and additional housing types in order to meet Piedmont's immediate and long-term housing needs as Piedmont grows for the period of 2023 to 2031.

#### What are the objectives of the Housing Element?

The Draft Housing Element provides:

- An analysis of housing needs in Piedmont
- Policies that address those needs based on the collective vision and values of our communities
- Programs that would help implement those policies
- Guiding framework for future city legislation
- A sites inventory (also called the available land inventory or the opportunity sites map)

In the sites inventory, a jurisdiction identifies where it has land capacity to meet the Regional Housing Needs Allocation (RHNA) for all income categories. State law regulates which sites are eligible for inclusion on the sites inventory, including minimum and maximum size, potential displacement of existing occupants, whether or not redevelopment is feasible on the site, and so on. A site's inclusion in the inventory does not require that housing be built there. By including a site in the inventory, the City is demonstrating to the State that, with the implementation of the programs and policies in section IV of the Draft Housing Element, there is enough land capacity for housing to meet the RHNA. The Housing Plan in section IV of the Draft Housing Element is the City's policies and programs developed to facilitate development of housing, demonstrated in the sites inventory, as well as housing programs to increase housing affordability, promote fair housing, reduce barriers, and continue compliance with state law.

#### What are the main changes being proposed in the Draft Housing Element?

The Draft Housing Element, published April 8, 2022, includes 7 goals, 56 policies, and 64 housing programs. The 7 goals are: #1 New Housing Construction; #2 Housing Conservation; #3 Affordable Housing Opportunities; #4 Elimination of Housing Constraints; #5 Special Needs Populations; #6 Sustainability and Energy; and #7 Equal Access to Housing. The proposed housing programs include:

- A proposal to study incentives to increase the production of accessory dwelling units (ADUs), also called second units or in-law units, on single-family property in zones A and E.
- A proposal to implement Senate Bill 9 (SB9) to allow lot splits and duplexes up to four units per lot, in zones A and E.
- A proposal to study the effects of the City Charter on the production of housing.
- A proposed program to consider a specific plan for Moraga Canyon which would study the development of 132 homes along Moraga Avenue on City-owned property in the City's corporation yard over the 8-year planning period.
- A proposed program to consider zoning amendments to increase permitted residential density (allowed dwelling units per acre) in zones B, C, and D, up to a maximum of 80 units per acre.
- A proposed program to consider zoning amendments to permit religious institutions to build housing that is affiliated with the religious use, up to 21 dwellings per acre.





#### What is the Regional Housing Needs Allocation (RHNA)?

Each region of the State is allocated a specific number of housing units to meet the housing needs of people in four income categories: very low, low, moderate, and above moderate. This allocation is termed the Regional Housing Needs Allocation or RHNA, pronounced "*Ree-na*." The RHNA is a housing production goal established by the State of California Department of Housing and Community Development and the Association of Bay Area Governments. The RHNA determines how much housing each municipality must accommodate through its regulations. Piedmont is tasked with creating a plan to ensure land use and zoning regulations allow enough housing to meet the RHNA. Piedmont does not have to develop all the housing needed, but the City must have a plan that allows the housing to be built. The RHNA for Piedmont is 587 housing units in the following categories: 163 homes affordable to very low-income households (earning less than 50% AMI or "area median income"); 94 homes affordable to households earning less than 80% AMI; 92 homes affordable to people earning 80 to 120% AMI; and 238 homes affordable to people earning more than 120% AMI.

#### How is the Regional Housing Needs Allocation determined?

The California Department of Housing and Community Development (HCD) starts the Housing Element revision process by determining how many additional units of housing each region in the State will need over the next cycle. HCD considers the projected population increase to determine the anticipated household growth rate, household sizes, household formation, vacancy rates and jobs-housing balance to determine an allocation of housing need for the region. After determining the need for additional housing in each region, HCD allocates that need to the regional Council of Governments (COGs). The Association of Bay Area Governments (ABAG) is the COG for the nine-county Bay Area region. Next, ABAG assigned each jurisdiction within the region with its "fair share" of the RHNA for the Housing Element cycle, based on an allocation methodology developed as part of the process. The assigned need is broken down by the following income categories: very low, low, moderate, and above moderate.

#### Can the City of Piedmont appeal its RHNA assignment of 587 housing units?

On June 21, 2021, the City considered the option of filing an appeal of the RHNA at a public meeting of the City Council. The staff report and presentation recommended that the City not file an appeal. Staff noted that Piedmont's RHNA is the smallest in Alameda County (Albany has 1,114 new units and Emeryville, 1,815 new units). Based on the criteria for an appeal and the record of appeals filed by Southern California jurisdictions, as well as based on the opinion of the City Attorney, it was clear that an appeal of Piedmont's RHNA would be unsuccessful. Staff's determination was proven correct. ABAG's Administrative Committee denied all 28 appeals submitted by local jurisdictions in the Bay Area region, with the exception of the appeal submitted by Contra Costa County. The ABAG Administrative Committee partially granted that appeal because an area annexed to Pittsburg in 2018 was incorrectly included as part of unincorporated Contra Costa County, and ABAG lowered Contra Costa's RHNA by 35 housing units. There are no further pending appeals nor opportunities to appeal.

#### If 587 units aren't built, does that constitute non-compliance?

No, there is no requirement that 587 housing units be built in Piedmont by 2031. The State requirement is that the City develop a Housing Element and implement its policies and programs that allow for the construction of 587 housing units in multiple income categories. Non-compliance is the failure to comply with State housing laws, including the failure to obtain a certified Housing Element by May 2023.



# FACT: Adopting an updated Housing Element IS NOT OPTIONAL.

The State of California requires all cities to update their Housing Element every 8 years to accommodate their assigned Regional Housing Needs Allocation (RHNA).

The updated Housing Element must receive certification from the State.

### FACT: Putting the draft Housing Element to the voters as a ballot initiative would diminish—not enhance—local control.

Voting on the Housing Element would not eliminate any requirement for Piedmont to comply with State law.

Failure to adopt an updated Housing Element by the State mandated deadline could result in harsh and costly fines and could limit Piedmont's authority over future local land use decisions.

### FACT: The City Charter does not require a vote on the type of zoning changes proposed in the draft Housing Element.

Piedmont's City Charter (Sec 9.01) gives the City Council authority over the General Plan, which includes the Housing Element. Adding uses or changing densities to existing zones does not require voter approval.

### FACT: The Housing Element does not require Piedmont to build 587 units of new housing.

The Housing Element only plans for the CAPACITY for development of new housing. It does not require the actual development or construction of those housing units.

# FACT: The City government itself would not build housing.

Any development being planned in the Housing Element would be carried out by individual property owners and private developers.

# FACT: Affordable housing is less than half of the City's allocation.

Piedmont's allocation includes 257 affordable (low and very low income) units, 92 moderate income units, and 238 above moderate income units, for a total of 587.

### FACT: The City cannot reduce its RHNA allocation or otherwise get out of updating its Housing Element.

Piedmont submitted seven letters to the Association of Bay Area Governments (ABAG) articulating concerns about the 6<sup>th</sup> cycle housing allocations. Due in part to these actions, our mandate is 50% less than many comparable cities.

The period for appeals is over. If the City had appealed to ABAG, we would have risked increasing our numbers. All appeals to ABAG were rejected except for one that involved an incorrect jurisdictional boundary.

### FACT: The Draft Housing Element DOES NOT include "high-density" apartment buildings throughout Piedmont.

The current draft does not propose allowing apartment buildings in single-family areas, which comprise about 86% of land in Piedmont.

The draft proposes increasing allowed density only in existing commercial/mixed use areas, public facilities, and multifamily zones, as well as for houses of worship building on their own property. September 30, 2022

Dear Neighbor,

As many of you know, I grew up in Piedmont and returned to raise children here. My spouse and I plan to stay here after retirement as we love our friendly neighbors, the classic architecture, and the beautiful public spaces.

Like many of you, I had serious concerns when I first learned about the State mandate that requires Piedmont to plan for significant growth over the next 8 years. I am writing to share with you some things I have learned since then.

- **California requires Piedmont to plan for new housing**. Piedmont is required by the State to create a plan, called a "Housing Element," that shows how the City has capacity to accommodate 587 units of new housing, including 257 affordable units, by 2031.
- **The Housing Element does not guarantee new development.** Piedmont does not have to build 587 new homes, only to demonstrate that zoning regulations and land within city limits could accommodate them. Any future development would be carried out by individual property owners and would have to meet Piedmont's design, environmental, and traffic safety standards.
- Adopting a Housing Element is not optional. If Piedmont does not adopt a compliant Housing Element by May 31, 2023, the City will be subject to significant fines. Piedmont could also become ineligible for State funding for essential needs like infrastructure and road repair.
- Failure to meet State deadlines could result in loss of local control. Without a compliant Housing Element, Piedmont would be vulnerable to costly lawsuits. In the event of a successful legal challenge, a court could appoint a receiver to bring the City into compliance. This could result in Piedmont losing authority to regulate development within our city.
- Adopting a Housing Element is only the beginning: Once the State approves Piedmont's Housing Element, the City will spend 2-3 years working with the community to study impacts and implement the policies, programs,

and regulatory changes proposed in the plan. After all that, development of new housing could occur if, where, and when an individual property owner chooses.

It is a complex endeavor to craft a plan that maintains the unique community character we all treasure while also meeting State requirements. As City Administrator, I've been fortunate to have a front row seat to watch the process unfold and help keep it on track.

We've heard from hundreds of Piedmonters at public forums, through interactive online tools, and at dozens of Committee, Commission, and Council meetings. The draft Housing Element has evolved a great deal over the past 18 months based on this input. It may change again before adoption. Right now, the core of the plan is:

- Making it easier for property owners to build ADUs (in-law units).
- Adopting zoning changes that would allow property owners to split certain single-family homes into duplexes, triplexes, or fourplexes, which is now State law (SB9).
- Creating a detailed plan for how to accommodate 132 homes on City-owned property in Moraga Canyon. This would involve significant public participation as well as environmental impact and traffic studies.
- Planning for more density (up to 4 or 5 stories) in the existing commercial area on Grand Avenue.

I invite you to get involved by visiting **PiedmontisHome.org**, where you'll find detailed FAQs, videos, fact sheets, past meeting materials, and much more. Use the feedback form to share your ideas. Sign up for email updates to stay informed about news, future meetings, and other opportunities to weigh in.

I know that by working together, our community can find a way to plan for mandated growth while maintaining Piedmont's beauty, quality schools, and excellent public services. Thank you for being part of this process.

Sincerely,

**CITY OF PIEDMONT** 

)ana

Sara Lillevand City Administrator

# Appendix F: Affirmatively Furthering Fair Housing (AFFH)

### Contents

Section F.1	Introduction	2
F.1.1	Notes on Figures and Analysis	2
Section F.2	Assessment of Fair Housing	3
F.2.1	History of Fair Housing Issues in Piedmont	3
F.2.2	Fair Housing Outreach and Enforcement	7
F.2.3	Integration and Segregation	9
F.2.4	Racially or Ethnically Concentrated Areas of Poverty	19
F.2.5	Access to Opportunity	23
F.2.6	Disproportionate Housing Needs	30
F.2.7	Other Relevant Factors	38
F.2.8	Summary of Fair Housing Issues	40
Section F.3	Sites Inventory	42
F.3.1	Potential Effects on Patterns of Segregation	47
F.3.2	Potential Effects on Access to Opportunity	54
Section F.4	Contributing Factors and Meaningful Actions	66

### Section F.1 Introduction

Assembly Bill 686, signed in 2018, establishes a statewide framework to affirmatively further fair housing (AFFH) with the goal of achieving better economic and health outcomes for all Californians through equitable housing policies. AB 686 requires cities and counties to take deliberate actions to foster inclusive communities, advance fair and equal housing choice, and address racial and economic disparities through local policies and programs. Housing elements are now required to address the following five components:

- 1. **Inclusive and Equitable Outreach:** A summary of fair housing outreach and capacity that includes all economic segments of the community.
- 2. **Assessment of Fair Housing:** An assessment of fair housing issues, including integration and segregation patterns, racially or ethnically concentrated areas of poverty, disparities in access to opportunity, and disproportionate housing needs of special needs groups.
- 3. **Analysis of Sites Inventory:** An evaluation of whether the sites inventory improve or exacerbate conditions for fair housing.
- 4. **Identification of Contributing Factors:** The identification and prioritization of contributing factors related to fair housing issue.
- 5. **Priorities, Goals, and Actions to AFFH:** The identification of fair housing goals and actions that directly address the contributing factors outlined above. The housing element should include metrics and milestones for evaluating progress and fair housing results.

This appendix documents AFFH components two through five. The summary of AFFH-related outreach is included in Housing Element Section I.E (Summary of Public Participation) Appendix E (Meeting Summaries).

#### F.1.1 Notes on Figures and Analysis

This Appendix contains geospatial data downloaded from HCD's AFFH Data and Mapping Resources Hub. Additional analysis is sourced from the U.S. Census' American Community Survey and HCD's pre-certified data, where appropriate. Geospatial data provided by HCD for AFFH mapping purposes is different than the ABAG-provided "safe harbor" data used in the housing needs assessment (Appendix A). Note that each source will be referenced when used in this Appendix.

### Section F.2 Assessment of Fair Housing

#### F.2.1 History of Fair Housing Issues in Piedmont

#### **Overview**

On August 3, 2020, the Piedmont City Council passed a resolution officially acknowledging the racism of the past, resolved to review City policies, ordinances, values, goals, and missions though an anti-racism lens, and committed to fostering a safe, inclusive, and civil community.<sup>1</sup> This included an acknowledgement of exclusionary housing policies that played a determinative role in the formation of the City. The resolution was a Citywide response to national conversations in the aftermath of the killing of George Floyd by police officers in Minneapolis, MN. The following historical context is informed by the City Council's resolution and acknowledges the effects that discrimination at the national, state, and local levels of government has had on the City of Piedmont's land use patterns and demographics.

Consistent with the City Council's resolution, on July 19, 2021, the City Council approved an agreement with the University of Texas, San Antonio to conduct an analysis of calls for service to which police officers respond. The study included the types of calls for service to which police officers respond; if there are alternative responses based on the call types; and the frequency of biased-based calls for police intervention from the public that lack specific criminal-related behavior. The study by University of Texas researchers was presented to the City Council on September 19, 2022, and recommended seven improvements to the City's procedures and requirements, which are on-going (see September 19, 2022 City Council staff report posted on the City website at https://piedmont.ca.gov/common/pages/DisplayFile.aspx?itemId=18933094 ).

In addition, since 2020 and for years before, local community groups are and have been addressing racial justice in Piedmont, each with a different focus. The Piedmont Racial Equity Campaign (PREC) is working with allied organizations and individuals to raise awareness about racism and support policies for racial justice and equity.<sup>2</sup> The Piedmont Anti-Racism and Diversity Committee (PADC) works to create opportunities to engage in meaningful change regarding issues of race and diversity and to advance the shared values of racial equity, diversity, and inclusion.<sup>3</sup> The City of Piedmont appreciates the work of these local organizations and their efforts to identify ongoing or potential issues surrounding access to housing in Piedmont. Consultation with these groups along with input from the Piedmont Historical Society, the Exedra news website, and the Oakland Public Library, helped inform the following discussion as resources of local knowledge and data.

The proceeding subsections describe distinct periods of Piedmont's history as they <u>relatesrelate</u> to broader historical trends in the State/Bay Area and, where applicable, their relevance to fair housing issues and the Housing Element update process.

<sup>&</sup>lt;sup>1</sup> City of Piedmont, Council Agenda Report, "A Resolution Unequivocally Rejecting Racism," August 3, 2020, https://piedmont.ca.gov/common/pages/DisplayFile.aspx?itemId=16929873.

<sup>&</sup>lt;sup>2</sup> Piedmont Racial Equity Campaign (PREC), https://www.piedmontracialequity.org/

<sup>&</sup>lt;sup>3</sup> Piedmont Anti-Racism and Diversity Committee (PADC), https://www.padc.info/

#### **Historical Context**

Before the arrival of European settlers, Alameda County, including the City of Piedmont, was the ancestral homeland of the Chochenyo people, one of the many tribal groupings which constitute the indigenous Ohlone people of Northern California. The Chochenyo inhabited the East Bay for thousands of years; evidence of their long presence includes shell mounds along the Bay and arrowheads, tools, funeral burials, and ornaments occasionally unearthed in settlement sites. Most villages were located along the shoreline and creeks, the nearest to Piedmont being Huichin (from Temescal Creek in North Oakland to present-day Richmond).<sup>4</sup>

The legacies of European colonization – including the Spanish missionary system, the California Gold Rush, foreign diseases, and United States federal- and State-imposed genocidal policies and practices – forcibly displaced the Ohlone people from their land.<sup>5</sup> As part of the 6<sup>th</sup> Cycle Housing Element update, the City consulted with Native American tribes and the California Native American Heritage Commission to determine the extent of pre-settlement resources in Piedmont. Although no places of special significance are documented, it is still possible that artifacts exist today. The U.S. Census reported that no Native American or Alaskan Native person was living in Piedmont in 2021, showing the extent of the removal of this population from the community that had occurred as a part of the settlement of California dating back to the 18<sup>th</sup> Century. Though descendants of the Ohlone are still fighting for federal recognition, communities of Chochenyo, Muwekma, and other Ohlone groups still live throughout the Bay Area and work through political and cultural organizations to revitalize their culture.<sup>6</sup>

Following the completion of the Transcontinental Railroad in 1869, waves of migration and immigration caused the population of the Bay Area to boom. Following the 1906 San Francisco Earthquake and Fire, many displaced people settled in the East Bay, with the City of Oakland expanding rapidly through annexation of the smaller communities which surrounded it. Residents of then-unincorporated Piedmont, concerned about the impact that annexation into a much larger municipality would have on taxes and public services, voted to incorporate as a charter city in 1907. Piedmont would go on to construct its combined City Hall and fire station in 1910, and between 1907 and 1940, some 2,500 homes were built in Piedmont - nearly 70 percent of the City's existing housing stock.

Piedmont's growth was influenced by the City Beautiful urban planning movement, which promoted the idea that city planning and design could not be separated from social issues and should encourage civic pride and engagement. However, this ideology is now seen as having failed to take into account the needs or poor or working-class people, and produced urban landscapes that typically excluded People of Color. In 1913, Wickham Havens, a local real estate developer, listed 32 millionaires living in Piedmont and claimed it "per capita, the wealthiest town of its size in California." Newspapers quickly called Piedmont the "City of Millionaires."<sup>7</sup> Piedmont residents included families that had made their fortunes during the rapid industrialization and laissez-faire regulation of the Gilded Age. Notably, these millionaires did not include any non-White families, and much of the wealth that was accumulated in this era was the product of immigrant and non-White labor living in cities such as Oakland and other larger Bay Area cities.<sup>8</sup>

<sup>&</sup>lt;sup>4</sup> Sogorea Te' Land Trust, "Lisjan (Ohlone) History & Territory," https://sogoreate-landtrust.org/lisjan-history-and-territory/ <sup>5</sup> Ibid.

<sup>&</sup>lt;sup>6</sup> Muwekma Ohlone Tribe, "Learn more about the Tribe's efforts," http://www.muwekma.org/learn-more-about-the-tribes-efforts.html

<sup>&</sup>lt;sup>7</sup> History of Piedmont, "Piedmont Becomes a City," https://www.historyofpiedmont.com/after1907

<sup>&</sup>lt;sup>8</sup> Nick Levinson and Marta Symkowick, Piedmont Exedra, "After Dearing: Residential segregation and the ongoing effects on Piedmont," 2020. https://piedmontexedra.com/2020/10/after-dearing-residential-segregation-and-the-ongoing-effects-on-piedmont

A key method of enforcing racist planning practices was the use of racially restrictive covenants. However, covenants were not always necessary in the face of widely held prejudice, as evidenced by historical newspaper advertisements for Piedmont developers and homes (at the time of their construction) highlighting racial segregation as a selling point.<sup>9</sup> The story of Sidney Dearing, Piedmont's first Black property owner, is an important example that reveals racist and exclusionary historical practices. According to the Piedmont Historical Society, Dearing was a Texas-born businessman who arrived in Oakland in 1907 and founded the Creole Café jazz club.<sup>10</sup> Between 1921 and 1925, the Dearing family faced violence and harassment in the form of angry mobs, bombs, and ultimately the City's threat of condemnation of their property for a roadway – having failed to enforce a racially restrictive covenant that expired in 1923. The Piedmont Police Chief at the time was a high-ranking member of the local Ku Klux Klan and did not provide adequate protection for the family. Dearing hired John D. Drake, an attorney and President of the Northern California branch of the NAACP, to defend his constitutional and civil rights. Though the Dearing family survived the ordeal, they sold their home and left Piedmont in 1925.

Racially restrictive covenants, "redlining," and other practices demonstrate the types of policies that perpetuated patterns of segregation throughout the nation, restricting how non-White residents could purchase homes, acquire wealth, and integrate into predominantly White communities for decades. In Piedmont, the federal government's Home Owners' Loan Corporation (HOLC) specifically classified Piedmont as one of the most desirable neighborhoods in the entire East Bay, adding valuable financial benefits to homeowners to the cumulative impact of local and State policies.<sup>11</sup> While these practices officially ended with the enactment of the Fair Housing Act (1968) and the Home Mortgage Disclosure Act (1975), they shaped patterns that continue to persist in Piedmont today, particularly compared to the economic and racial diversity of the City of Oakland.

#### Fair Housing in Piedmont Today

As the City of Oakland's population grew quickly and encouraged the development of multifamily housing, Piedmont's population remained static. In Piedmont, 9,866 people in 1940 and 10,917 people in 1970 lived in predominantly single-family zoning districts. While African, Hispanic, and Asian American populations grew steadily in Oakland, Piedmont's population of African Americans as a percentage of overall population decreased from 1.6% in 1940 to 0.6% in 1970, and Asian-American populations increased only slowly from 0.8% in 1950 to 2.9% in 1970. Notably, the African American population in Piedmont has increased to only 1.4 percent of the total population in 2021 according to U.S. Census data. Historic policies like the local, State, and national policies described above, as well as the City's historic enforcement of racial covenants and limited multi-family zoning, likely resulted in the racial and ethnic patterns discussed below in Section F.2.3 (Patterns of Integration and Segregation).

In recent years, Piedmont's demographics have become progressively more diverse, with the population reported as races other than White increasing from 3.5 percent in 1970 to 26.6 percent in 2021. Factors that have increased the City's diversity include Piedmont's housing programs from the 4<sup>th</sup> and 5<sup>th</sup> Cycle Housing Element updates. In 2017, the City Council implemented the 5<sup>th</sup> Cycle Housing Element by adopting comprehensive revisions to Chapter 17 (Planning & Land Use). Amendments included adding multi-family

<sup>9</sup> Ibid.

<sup>&</sup>lt;sup>10</sup> Gail G. Lombardi, Piedmont Historical Society, "Sidney Dearing in Piedmont," 1924-1925. https://piedmonthistorical.org/\_\_trashed.html
<sup>11</sup> University of Richmond: Mapping Inequality, "Introduction," https://dsl.richmond.edu/panorama/redlining/#loc=11/37.8/-122.371&city=oakland-

residential uses to commercial zones, decreasing the minimum lot size in the single-family zones, reducing parking requirements for residential uses, relaxing regulations for accessory dwelling units, and clarifying the limitations on the restrictions placed on zoning in the City Charter in 1961.

The City of Piedmont's population remains disproportionately affluent today compared to the diversity of incomes in other Bay Area cities. Piedmont's 6<sup>th</sup> Cycle Housing Element addresses the City's concentration of affluence and lack of racial and economic diversity by a number of new programs to increase access and housing mobility for residents with lower incomes; remove governmental constraints on multi-family housing and affordable housing; overcome non-governmental constraints, such as high land costs and availability of vacant land; and increase production of publicly subsidized, multi-family affordable housing on City-owned surplus land. These programs are listed at the end of this Appendix in Section F.4 (Contributing Factors and Meaningful Actions) and described in detail in Housing Element Section IV (Housing Plan: Goals, Policies, and Programs).

Recognizing the legacy of these practices across the State, Piedmont's efforts to affirmatively further fair housing as outlined in the introduction to this Appendix are intended to address the racial and economic disparities that exist, protect existing vulnerable populations from displacement, and improve access to local opportunities and housing choices for all. The City of Piedmont is committed to advancing and supporting these efforts.

#### F.2.2 Fair Housing Outreach and Enforcement

Fair housing complaints can be an indicator of housing discrimination. Fair housing issues can arise through discrimination against an individual based on the protected classifications of disability, race, national origin, familial status, disability, religion, or sex when renting or selling a dwelling unit.

The U.S. Department of Housing and Urban Development's (HUD) Office of Fair Housing and Equal Opportunity (FHEO) is the federal agency responsible for eliminating housing discrimination, promote economic opportunity, and achieve diverse, inclusive communities. FHEO services and activities include investigating fair housing complaints, conducting compliance reviews, ensuring civil rights in HUD programs, and managing fair housing grants.

Locally, the Eden Council for Hope and Opportunity (ECHO Housing) provides fair housing services to urban and unincorporated areas of Alameda County. Equal housing access is their primary service component. According to 2019 ECHO Housing data, Piedmont accounted for less than one percent of alleged housing discrimination complaints from 2015 to 2019, with most complaints occurring in Oakland, followed by the City of Alameda.<sup>12</sup> These complaints within the County were mostly related to disability (37 percent), race (31 percent), "Other" (15 percent), and familial status (7 percent). According to ECHO Housing, Piedmont had one fair housing complaint from 2016-2021 (a disability complaint in 2021), which resulted in education being provided to the landlord to settle the matter. No attorney was needed for resolution of the complaint in question.

The City does not have any pending lawsuits, enforcement actions, judgements, settlements, or findings related to fair housing and civil rights.

The City provides residents with fair housing information primarily by posting links to the City's website. This information includes the "Piedmont Is Home" policy initiative, requesting resident's feedback on new fair housing programs, instructions on how to be included in the initiative, workshop videos, and providing relevant contact information. The City continues to receive questions, comments, and recommendations on fair housing through the Piedmont is Home website as well as direct calls from Piedmont residents.

Of particular note is resident concern over housing for special needs groups including seniors, persons with disabilities, and new families with young children. These new programs are anticipated to include expanding fair housing information and resources available through the City's website. The website provides links for Housing Element updates, new housing programs, and public participation on housing policy.

The City complies with State and federal housing laws as follows:

- Fair Housing Act; Title VI of the Civil Rights Act of 1964 the City complies by ensuring its actions related to housing are not discriminatory through City protocols, decision-making procedures, and adhering to non-discrimination requirements of federal funding programs.
- **Rehabilitation Act of 1973** see Fair Housing Act; also, the City complies through its accessibility protocols, administered and enforced by the City's ADA/504 Coordinator and Building Official.

<sup>&</sup>lt;sup>12</sup> Regional Analysis of Impediments to Fair Housing Choice, County of Alameda, 2020. Appendix F: Affirmatively Furthering Fair Housing

- Americans with Disabilities Act the City complies with the ADA through building permit review and issuance and as described in Appendix C (Housing Constraints), as well as review by the City engineer during design and construction of improvements in the public right-of-way.
- California Fair Employment and Housing Act (FEHA) and FEHA Regulations the City complies with FEHA and its regulations through established City protocols for hiring and decision making, mandatory trainings for City staff, and legal counsel and advisement.
- Government Code Section 65008 the City ensures that the City's actions are not discriminatory through training programs conducted by the City's Human Resources Department. Programs are included in this Housing Element to facilitate housing for all households, including protected classes (e.g., programs regarding residential care facilities, reasonable accommodation, and emergency shelters).
- **Government Code Section 8899.50** Appendix F of this Housing Element documents compliance with AFFH requirements.
- **Government Code Section 11135 et. seq.** the City complies with anti-discrimination requirements through the City's Human Resources programs and the City's procurement protocols.
- Density Bonus Law (Government Code Section 65915) while the City currently complies with State Density Bonus Law requirements, it must also update its density bonus provisions to ensure consistency with State law as described in Appendix C (Housing Constraints) and Program 1.Q (Density Bonus Ordinance).
- Housing Accountability Act (Government Code Section 65589.5) the City must adopt objective design standards in compliance with the Housing Accountability Act (SB 330) as described in Appendix C (Housing Constraints) and Program 4.M (Facilitate Multi-Family and Residential Mixed-Use Projects by Right Subject to Objective Standards).
- No-Net-Loss Law (Government Code Section 65863) the City has documented compliance with sufficient capacity for RHNA and will ensure compliance with no-net-loss via Program 2.D (Condominium Conversions).
- Least Cost Zoning Law (Government Code Section 65913.1) the City includes programs in this Housing Element to ensure that sufficient land is zoned with appropriate standards to accommodate its RHNA.
- Excessive subdivision standards (Government Code Section 65913.2) the City's subdivision standards are typical or not excessive in compliance with the Government Code (see Appendix C, Section C.2.5).
- Limits on growth control (Government Code Section 65302.8) the City complies as it has no growth control measures.
- Housing Element Law (Government Code Section 65583) this Housing Element documents compliance with Housing Element Law.

#### F.2.3 Integration and Segregation

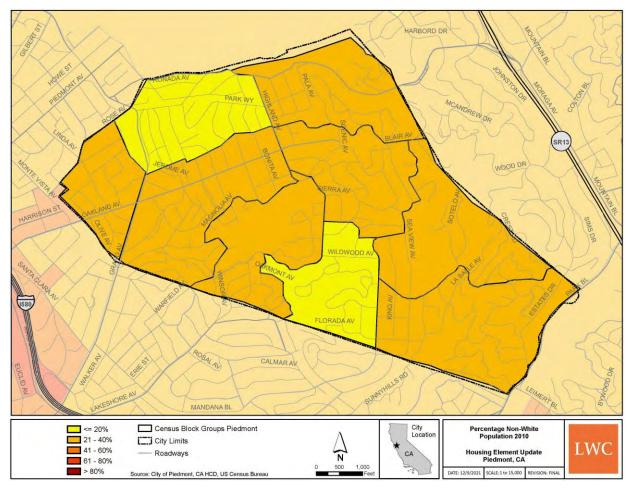
Piedmont's 6<sup>th</sup> Cycle Housing Element is being prepared in the context of a long history of discrimination in access to land in the Bay Area, beginning with the violent expropriation of native Ohlone territory by the Spanish Empire, continuing through the *rancho* era of Mexican independence, and perpetuated by the United States after California achieved statehood in 1850. Racial and ethnic controls were used to limit access to land and housing in Piedmont and throughout the region through a number of institutional tools. These ranged from the exclusion of ethnic Chinese people from legal immigration (and thus land ownership) in the 19<sup>th</sup> and early 20<sup>th</sup> century, the internment of Japanese Americans during World War II, and the use of restrictive covenants to prevent the sale of land and homes to non-White, non-Christian populations into the mid-20<sup>th</sup> century. Restrictive covenants were enforced until the passage of the Fair Housing Act of 1968, but these and other forms of institutional racism still influence patterns and trends of community wealth and population today.

#### **Race and Ethnicity**

According to the United States Census, American Community Survey (ACS), approximately 25.5 percent of the Piedmont population belonged to a racial minority group in 2019. Piedmont has less than half of the proportion of population of non-White racial and ethnic groups than Alameda County where non-White racial and ethnic groups comprises 59.5 percent of the County's total. Piedmont has a larger proportion of White, non-Hispanic residents at 71 percent of the population than the county at 31 percent (see Appendix A, Housing Needs Assessment, Section A.2.3).

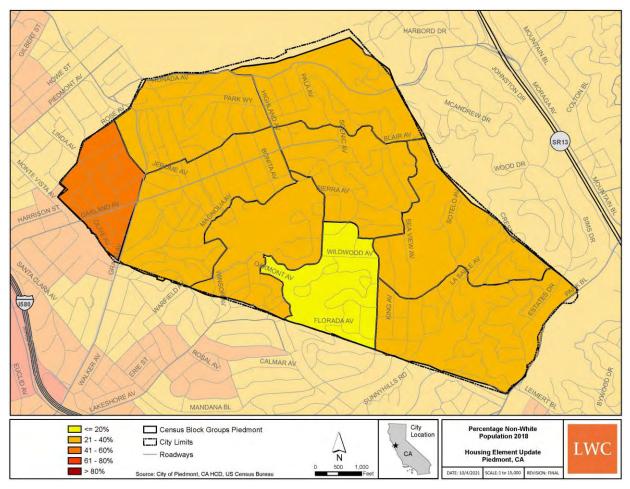
Figure F-1 provides Piedmont's historic non-White population percentages by block group from 2010 ACS data. In that year two block groups had non-White populations that were below 20 percent. All the surrounding areas of the City had a non-White population of 21 to 40 percent in 2010 data.





Source: HCD AFFH Spatial Data

Figure F-2 shows the non-White population percentage by census block group for 2018. The majority of block groups in the City had a non-White population of 21 to 40 percent. One block group had a non-White population percentage of 20 percent or less, and one block had a non-White population of between 41 and 60 percent.



Source: HCD AFFH Spatial Data

The City had higher percentages of non-White population overall in 2018 as compared to 2010 according to the ACS data. The 2018 ACS data showed an increase in non-White population percentage in two block groups in the City over 2010 levels. The block group in the western portion of the City bordered by Rose Avenue and Grand Avenue had the highest non-White percentages in both years increasing from 34 to 43 percent from 2010 to 2018 according to the ACS data. Piedmont contains a racial and ethnic composition that is different from the region with a lower proportion of non-White population than the county and Bay Area, but it has a similar racial and ethnic composition to the block groups in Oakland that are adjacent to the City.

According to the March 2022 UC Merced Urban Policy Lab and ABAG-MTC *AFFH Segregation Report* (Segregation Report):

[T]he most isolated racial group (In Piedmont) is White residents. Piedmont's isolation index of 0.627 for [non-Hispanic] White residents means that the average White resident lives in a neighborhood that is 62.7% White. Other racial groups are less isolated, meaning they may be more likely to encounter other racial groups in their neighborhoods... Among all racial groups in this jurisdiction, the White population's isolation index has changed the most over time, becoming less segregated from other racial groups between 2000 and 2020.

In other words, while the majority of the Piedmont community is comprised of non-Hispanic White residents, the community has become more diverse over the past 20 years. At the same time, according to the *Segregation Report,* Piedmont has a higher degree of segregation of non-Hispanic White population than average

communities in the Bay Area region and non-Hispanic White residents live in neighborhoods where they are less likely to come into contact with other racial groups.

When comparing neighborhood diversity within the City of Piedmont using the Theil's H-Index, which measures neighborhood diversity compared to the diversity of the City overall, the *Segregation Report* noted that "racial segregation in Piedmont was lower than the average value for Bay Area jurisdictions, indicating that neighborhood level racial segregation in Piedmont is less than in the average Bay Area city." This may be due to a variety of factors, including a small proportion of the City in racial or ethnic categories other than non-Hispanic White. Utilizing a different method of measure, called a Dissimilarity Index, which measures how evenly any two groups are distributed across neighborhoods relative to their representation in a city overall, the City has lower rates of dissimilarity, meaning the City has neighborhoods that are more similar and more integrated, than average communities in the Bay Area. Between groups, "the highest level of racial segregation is between Latinx and White residents." However; it is important to note that the City of Piedmont has a low (<5%) proportion of Black/African American residents, indicating segregation between the jurisdiction and the region (inter-city segregation) is likely to be an important feature of Piedmont's segregation patterns rather than intra-city (within the City) segregation.

#### Disability

People are considered to have a disability if they have one or more of the following: hearing difficulty, vision difficulty, cognitive difficulty, ambulatory difficulty, self-care difficulty, and independent living difficulty. Figure F-3 presents the ACS 2010 to 2014 data for percentage of population with a disability and Figure F-4 shows the ACS 2015 to 2019 data for percentage of population with a disability.

According to the 2015 to 2019 ACS, approximately 7.1 percent of Piedmont residents had a disability, compared to 9.2 percent countywide (Table F-1). All census tracts in Piedmont consisted of less than 10 percent of residents experiencing disability during both five-year time periods. The distribution of this population is not appreciably different from the block groups in Oakland that are adjacent to the City.

Year	Piedm	ont	Alameda County
	Number	Percentage	Percentage
2019	808	7.1%	9.2%
Source: ACS 2019 5-Year Estimates, Table S1810			

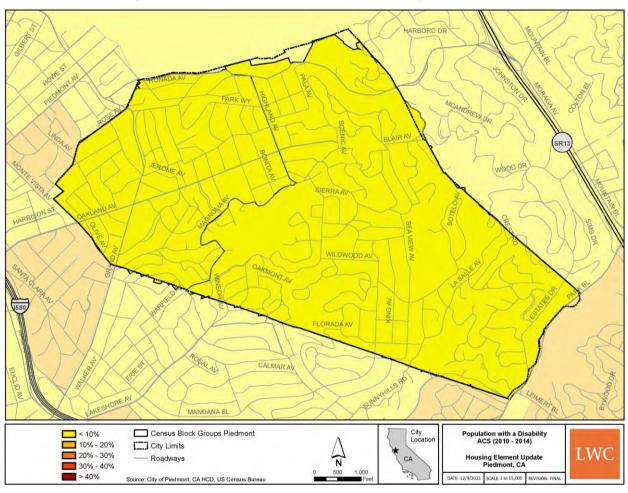


Figure F-3: Percent of Population with a Disability (2010 - 2014)

Source: HCD AFFH Spatial Data

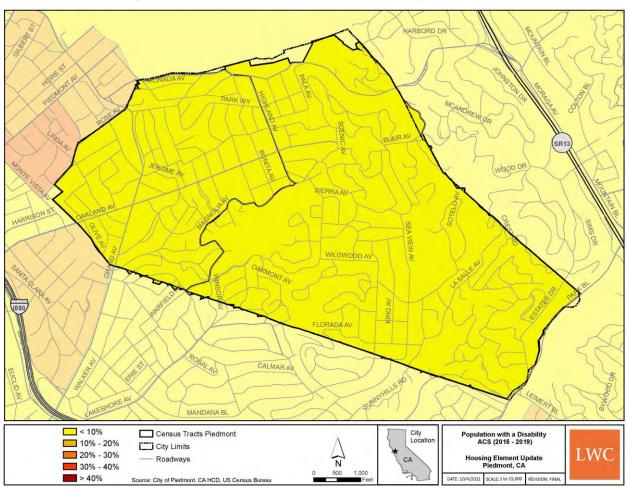


Figure F-4: Percent of Population with a Disability (2015 - 2019)

Source: HCD AFFH Spatial Data

#### **Familial Status**

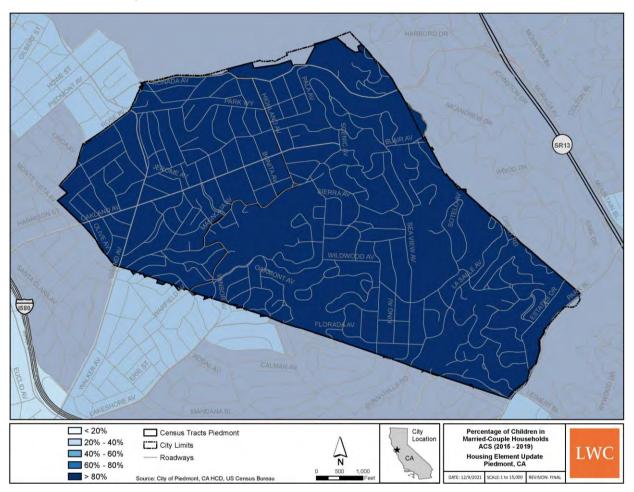
Familial status refers to the presence of at least one child under 18 years old. Examples of familial status discrimination include refusal to rent to families with children, eviction of families once a child joins, confinement of families to specific floors of a building, and overly restrictive rules regarding children's use of common areas.

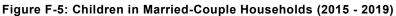
According to the 2015 to 2019 ACS, 39.6 percent of households in Piedmont have one or more children under the age of 18. The City's share of households with children present is higher than that of the county overall at 33.6 percent. It is also higher than the surrounding neighboring jurisdictions of Oakland (27.4 percent), Emeryville (10.8 percent), and Berkeley (19.7 percent). Approximately 34.9 percent of married person households in Piedmont have one or more children under the age of 18 (Table F-2).

Table F-2: Percentage of Married-Couple Households with Children			
Year	Piedmont	Alameda County	
2019 34.9% 23.4%			
Source: ACS 2019 5-Year Estimates, Table DP02			

#### ad Caupla Hawaahalda with Childre

Figure F-5 shows the distribution of children in married couple households in Piedmont. The percentage of children residing within married couple households is consistent across the City at over 80 percent according to the most recent ACS data.





Source: HCD AFFH Spatial Data

Single-parent households are also a special needs group. Piedmont has 2.1 percent of households comprised of male or female single-parent households. Of particular consideration are female-headed households, who may experience greater housing affordability challenges due to typically lower household incomes compared to two-parent households. An estimated1.9 percent<sup>13</sup> of households in Piedmont are single female-headed households with children (Table F-3).

Table F-3: Percentage of Female-Headed Households with Children, No Spouse/Partner Present

Year	Piedmont	Alameda County	
2019	1.9%	4.1%	
Source: ACS 2019 5-Year Estimates, Table DP02			

As shown in Figure F-6, Piedmont has very little variability in the percentage of children in single female-headed households. The number of children in female-headed households is similar across the City at 6.0 percent in the western tract and 4.8 percent in the eastern tract according to ACS data.

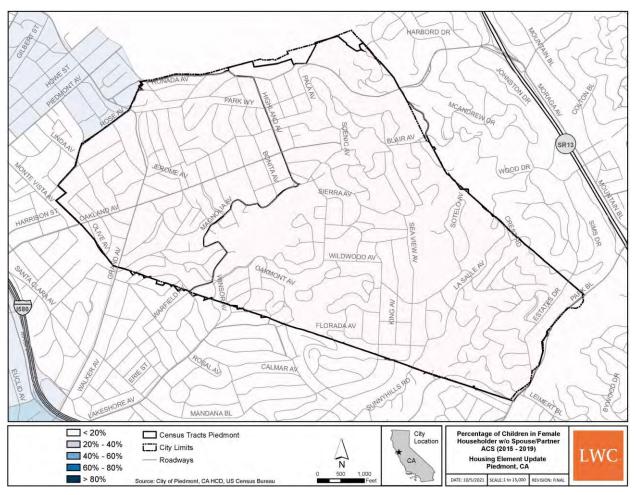


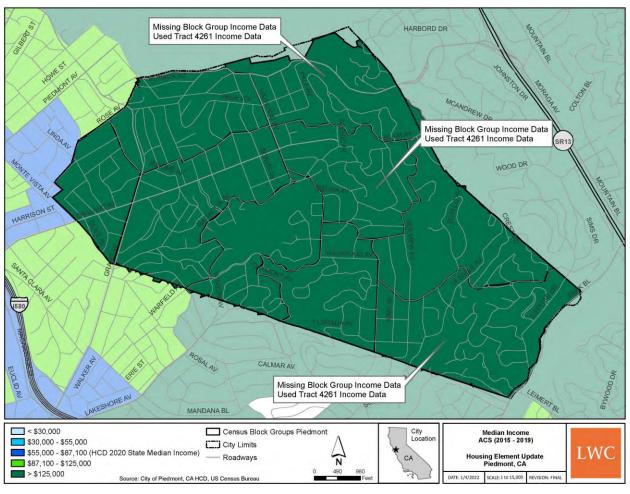
Figure F-6: Children in Female-Headed Households with No Partner Present (2015 - 2019)

Source: HCD AFFH Spatial Data

#### Income

According to the 2015 to 2019 ACS, the median household income in Piedmont is \$224,659, which is more than double the Alameda County median of \$99,406 over the same period.

Figure F-7 displays the distribution of median household income by census block group in Piedmont. No variation in household income is evident in adjacent block groups in the City but three block groups did not have income data. The missing census block data were due to the number of households in these census blocks causing data suppression. The missing household income information was replaced by ACS 2019 five-year data (Table S1901) from census tract 4261 as noted in Figure F-7.





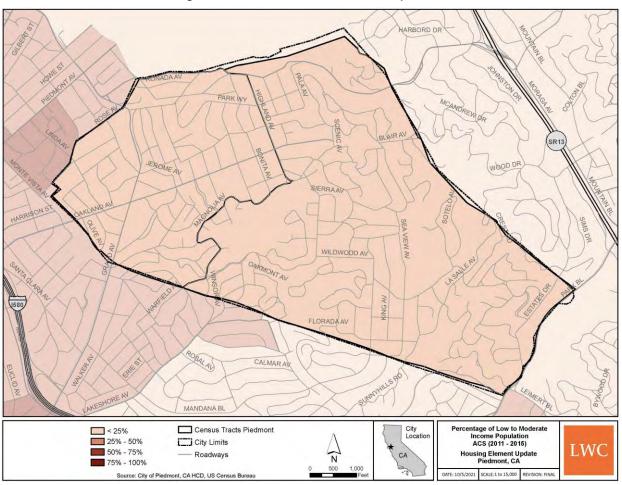
The City has high incomes overall with all six block groups and the tract-level data exceeding \$125,000, which is much higher than the 2020 state median income of \$87,000. Median household incomes in Piedmont and Alameda County for 2019 are presented in Table F-4.

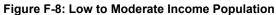
Year	Piedmont	Alameda County		
2019	\$224,659	\$99,406		
Source: ACS 2019 5-Year Estimates, Table S1901				

Source: HCD AFFH Spatial Data

#### Low to Moderate Income Households

Figure F-8 displays income distribution across Piedmont by showing the estimated percentage of low to moderate (LMI) income households by census tract. Neither of the tracts in Piedmont has more than 25% LMI households. The eastern tract has an estimated 525 LMI households representing 8.74 percent of the total, and the western tract has an estimated 480 LMI households representing 10.63 percent of the total. Levels of LMI households in areas to the north and east of the City are similar to Piedmont, while areas to the south and west of the City have higher levels of LMI households than Piedmont. This pattern reflects the general trend within Oakland of LMI households increasing from east to west





Income should also be disaggregated by race and ethnicity to further understand local patterns of segregation and integration. The poverty rates among racial and ethnic groups in Piedmont and Alameda County are presented in Table F-5. Although the Citywide poverty rate was low at 2.4 percent in 2019 compared to 9.9 percent for Alameda County, not all racial and ethnic groups in Piedmont have the same likelihood of experiencing poverty.

Source: HCD AFFH Spatial Data

As shown in Table F-5, a higher percentage of Hispanic or Latino individuals in Piedmont experience poverty than other racial or ethnic groups at 7.0 percent. This level is significant because this group represents only 4.2 percent of the total population according to ACS data. The poverty rate for Latinos in Alameda County is 12.5 percent.

	Piedmont			Alameda County		
Race/Ethnicity	Number in Poverty	Poverty Rate	% of Total Population	Poverty Rate		
Total population below poverty level estimate	275	2.4%	-	9.9%		
White alone	182	2.2%	74.5%	7.7%		
Black or African American alone	0	0.0%	1.4%	20.0%		
American Indian and Alaska Native alone	0	0.0%	0.0%	15.0%		
Asian alone	84	4.2%	17.8%	7.9%		
Native Hawaiian/Other Pacific Islander alone	0	0.0%	0.1%	9.1%		
Some other race alone	0	0.0%	0.2%	14.4%		
Two or more races	9	1.3%	6.0%	8.9%		
Hispanic or Latino origin (of any race)	33	7.0%	4.2%	12.5%		
Source: ACS 2019 5-Year Estimates, Table S1701						

#### Table F-5: Poverty by Race/Ethnicity (2019)

According to the Segregation Report, when analyzing isolation based on income:

Above Moderate-income residents are the most isolated income group in Piedmont. Piedmont's isolation index of 0.845 for these residents means that the average Above Moderate-income resident in Piedmont lives in a neighborhood that is 84.5% Above Moderate-income. Among all income groups, the Low-income population's isolation index has changed the most over time, becoming less segregated from other income groups between 2010 and 2015.

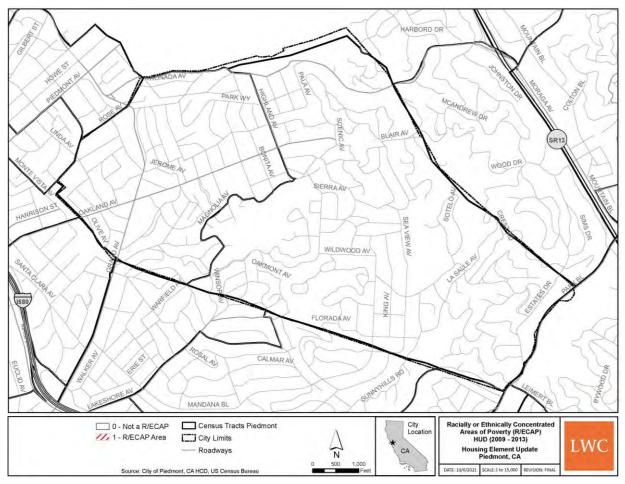
Utilizing the dissimilarity index measurement of isolation and segregation, the *Segregation Report* noted that "Segregation in Piedmont between lower-income residents and residents who are not lower-income decreased between 2010 and 2015...[Additionally,] lower-income residents are less segregated from other residents within Piedmont compared to other Jurisdictions in the region."

When looking at isolation and segregation by income at a regional perspective, "Piedmont had a lower share of very low-income residents than the Bay Area as a whole, a lower share of low-income residents, a lower share of moderate-income residents, and a higher share of above moderate-income residents"

#### F.2.4 Racially or Ethnically Concentrated Areas of Poverty

Racially or Ethnically Concentrated Areas of Poverty (R/ECAP) are areas that exhibit both high racial/ethnic concentrations and high poverty rates. HUD defines R/ECAPs as census tracts with a majority non-White population (50 percent or more) and a poverty rate that exceeds 40 percent or is three times the average poverty rate for the county, whichever is lower.

R/ECAPs may indicate the presence of disadvantaged households facing housing insecurity and need. They identify areas whose residents may have faced historical discrimination and who continue to experience economic hardship, furthering entrenched inequities in these communities. According to the HUD data, there are no R/ECAPs in Piedmont or in the surrounding area (Figure F-9). The R/ECAPs closest to Piedmont are located along Interstate Highway 980 to the west of the City.





Source: HCD AFFH Spatial Data

# **Racially or Ethnically Concentrated Areas of Affluence (RCAAs)**

Racially or Ethnically Concentrated Areas of Affluence (RCAAs) are neighborhoods in which there are both high concentrations of non-Hispanic White households and high household income rates. Based on research from the University of Minnesota Humphrey School of Public Affairs, RCAAs are defined as census tracts where 80 percent or more of the population is White, and the median household income is \$125,000 or greater (which is slightly more than double the national median household income in 2016). However, HCD has adjusted the RCAA methodology to track more closely with California's higher levels of diversity by setting the White population percentage threshold to 50 percent.

Based on this methodology, all of Piedmont is considered an RCAA, part of a broader geographic agglomeration of RCAAs that stretches north, east, and south into Oakland, Berkeley, and beyond into unincorporated Alameda and Contra Costa Counties (Figure F-10). These RCAAs follow a long-standing disparity between the region's higher- and lower-elevation areas, where hillside communities are often Whiter and wealthier while the region's

flatlands are more economically and ethnically diverse. Furthermore, these historic trends underline the importance of the lower- and moderate-income sites identified in Section F.3 below in addressing this regional imbalance in affordable housing access.

RCAAs are not only correlated to fair housing factors such as White race and highest resource areas (based on economic, educational and environmental factors) such as in the case of Piedmont (see Section F.2.5 below), but RCAAs often exist given a lack of zoning for multi-family housing and a lack of publicly assisted housing. The City's current efforts in this Housing Element to adopt intentional housing mobility strategies (i.e., to remove barriers to housing and strategically enhance housing access at all income levels), as well as to actively provide a diversity of new housing choices and affordability (i.e., to promote housing supply diversity, more choices for owners and renters, and improve affordability for people who live and work in and near Piedmont) include the many rezoning programs and other programs targeting housing production for lower- and moderate-income housing development such as:

- Program 1.D: Allow Religious Institution Affiliated Housing Development in Zone A
- Program 1.F: Increase Allowances for Housing in Zone B
- Program 1.G: Facilitating Multi-family Development in Zone C
- Program 1.H: Increase Allowances for Housing in Zone D
- Program 1.J: SB 9 Facilitation Amendments
- Program 1.L: Specific Plan
- Program 1.Q: Density Bonus Ordinance
- Program 1.T: On- and Off-Site Improvement Standards
- Program 1.U: Priority Development Area Designation
- Program 3.B: Increase Number of Legal Accessory Dwelling Units
- Program 3.D: Monitoring Additional ADU Development Opportunities
- Program 3.E: Affordable Housing Fund
- Program 3.F: Incentives for Rent-Restricted ADUs
- Program 4.W: Place-Based Improvement Priority Program
- Program 7.D: Fair Housing Task Force
- Program 7.E: Fair Housing Mobility Program
- Program 5.H: Housing for Extremely Low-Income Individuals and Households
- Program 5.I: Housing for Extremely Low-Income Families
- Program 1.M: Manufactured and Mobile Home

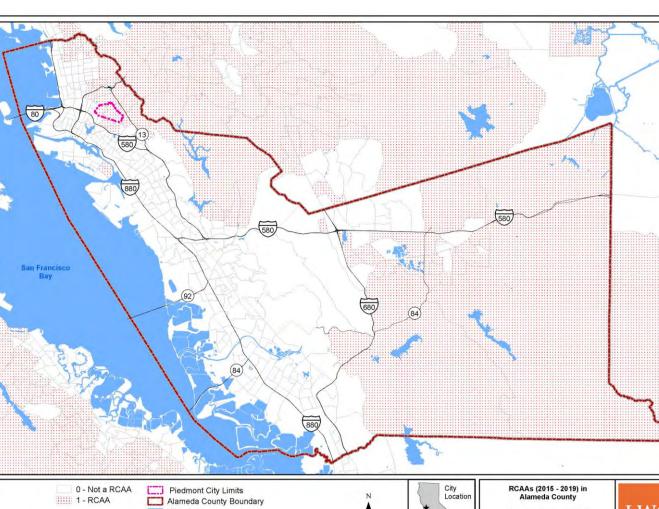


Figure F-10: Racially Concentrated Areas of Affluence (RCAA) by Tract (2019)

Source: HCD AFFH Spatial Data

Waterbody

Sources: City of Piedmont, Alameda County, CA HCD

Major Highways in Alameda County

LWC

Housing Element Update Piedmont, CA

SCALE: 1 to 300,000 DATE: 3/7/2023

CA

# F.2.5 Access to Opportunity

One important component of fair housing is a neighborhood's access to opportunity, which correlates relative place-based characteristics of an area, such as education, employment, safety, and the environment, with critical life outcomes, such as health, wealth, and life expectancy. Ensuring access to opportunity means both investing in existing low-income and underserved communities, as well as supporting residents' mobility and access to 'high resource' neighborhoods.

In February 2017, the Department of Housing and Community Development (HCD) and the California Tax Credit Allocation Committee (TCAC) convened the California Fair Housing Task Force to provide research and evidence-based policy recommendations to further HCD's fair housing goals of (1) avoiding further segregation and concentration of poverty and (2) encouraging access to opportunity through land use policy and affordable housing, program design, and implementation.

HCD and TCAC prepared opportunity maps to identify census tracts with the highest and lowest resources. High resource areas are areas with high index scores for a variety of opportunity indicators. Examples of indicators of high resources areas include high employment rates, low poverty rates, proximity to jobs, high educational proficiency, and limited exposure to environmental health hazards.

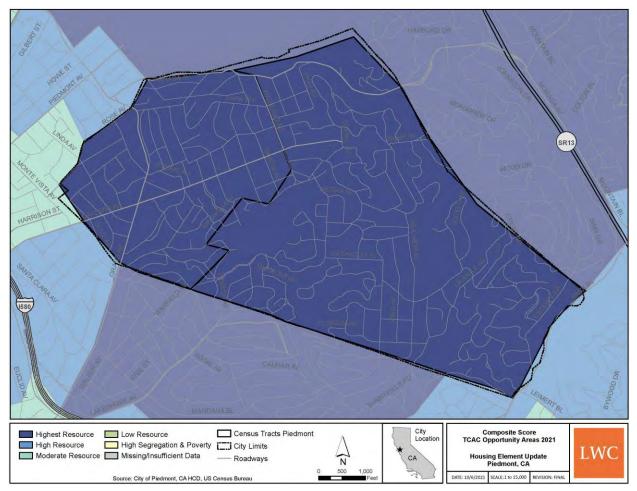
High resources tracts are areas that offer low-income residents the best chance of a high quality of life, whether through economic advancement, high educational attainment, or clean environmental health. Census tracts in the City that are categorized as moderate resource areas have access to many of the same resources as the high resource areas but may have fewer job opportunities, lower performing schools, lower median home values, or other factors that lower their indexes across the various economic, educational, and environmental indicators.

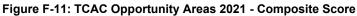
Low resources areas are characterized as having fewer opportunities to employment and education, or a lower index for other economic, environmental, and educational indicators. These areas have greater quality of life needs and should be prioritized for future investment to improve opportunities for current and future residents.

The opportunity maps inform TCAC, which oversees the Low-Income Housing Tax Credit Program, to distribute funding more equitably for affordable housing in areas with the highest opportunity. The analysis evaluates total access to opportunity and categorizes this access as high, moderate, or low, but also individually assesses opportunity access across more specific indicators, such as education, transportation, economic development, and environment.

# TCAC Opportunity Areas – Composite Score

The 2021 TCAC Opportunity Areas Composite Score provides an aggregate index of three domains: economic, education, and environmental. Census tracts with higher composite scores indicate higher resource and higher opportunity areas overall. Piedmont is designated a highest resource area in this category (Figure F-11). Composite scores are also in the highest resource category in areas to the north and south of the City with the scores generally decreasing from east to west across Oakland in the surrounding areas.

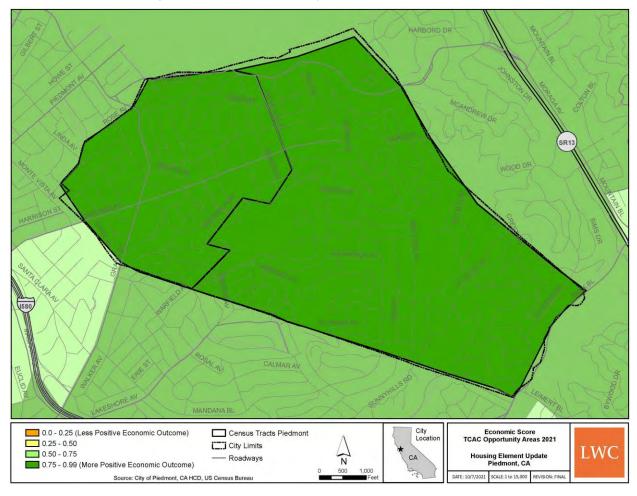


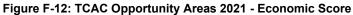


Source: HCD AFFH Spatial Data

### **Economic Score**

The 2021 TCAC Opportunity Areas Economic Score for a census tract is based on poverty, adult education, employment, job proximity, and median home value indicators. The score is broken up by quartiles, with the highest quartile indicating more positive economic outcomes and the lowest score indicating least positive outcomes. The City's two census tracts have the highest economic scores of 0.75 to 0.99 as shown in Figure F-12, generally indicating the most positive economic outcomes for residents. Economic scores in the surrounding Oakland areas are very similar to Piedmont. Economic scores generally decrease from east to west across Oakland in the surrounding areas.

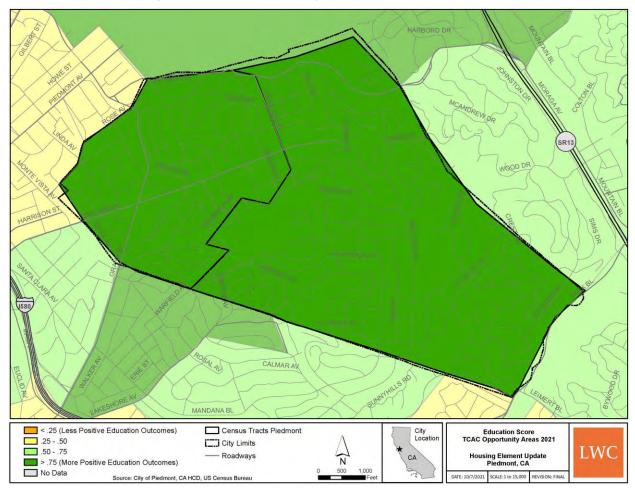


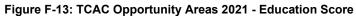


Source: HCD AFFH Spatial Data

### **Education Score**

The 2021 TCAC Opportunity Areas Education Score for a census tract is based on math and reading proficiency, high school graduation rate, and student poverty rate indicators. The score is broken up by quartiles, with the highest quartile indicating more positive education outcomes and the lowest quartile signifying fewer positive outcomes. As shown in Figure F-13, the City has the highest education score of greater than 0.75 overall. These scores suggest that students of all ages generally have positive educational outcomes. Education scores in Oakland are similar to those in Piedmont in the areas to the north of the Piedmont with the scores generally decreasing from north to south across Oakland.



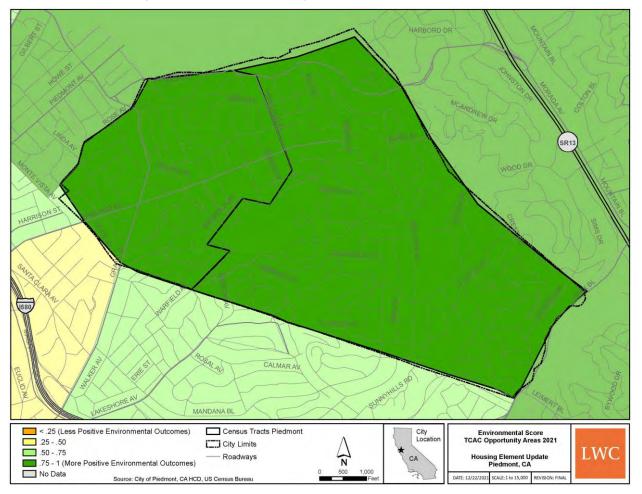


Source: HCD AFFH Spatial Data

### **Environmental Score**

Environmental scores for census tracts presented in Figure F-14 are based on 2021 TCAC Opportunity Areas Environmental Scores that reflect environmental risk. The scores are divided into quartiles with higher scores representing more positive environmental outcomes and lower scores indicating least positive environmental outcomes for residents living there. The City contains the highest environmental scores which indicates that residents are exposed to relatively lower environmental risk factors (Figure F-14). Oakland's environmental scores are similar to those in Piedmont in areas to the north, east, and west of Piedmont with the scores generally decreasing from east to west across Oakland.

The updated Environmental Hazard Element in the General Plan was adopted in February 2020. The focus of this document is on the prevention and mitigation of geologic hazards, wildfires, flooding, hazardous materials management, and noise control.





Source: HCD AFFH Spatial Data

### **Jobs Proximity Index**

HUD's Jobs Proximity Index for a census tract measures the area's distance from employment. This index can be used as a proxy to indicate relative transportation needs in a community. The score is broken up by quintiles, with the highest quintile representing areas closest to job centers. The Jobs Proximity Index score is varied across Piedmont. The score improves from east to west across the City with the western portion in the highest quintile indicating relatively closer proximity to job centers as shown in Figure F-15. Approximately 196 people are both employed and live in Piedmont, which is 10.6 percent of employed residents<sup>14</sup>. The largest proportion of employed Piedmont residents work in the City of Oakland at 34.6 percent, followed by the City of Piedmont (10.6 percent), the City of Berkeley (5.2 percent), and the City of San Francisco (4.9 percent).

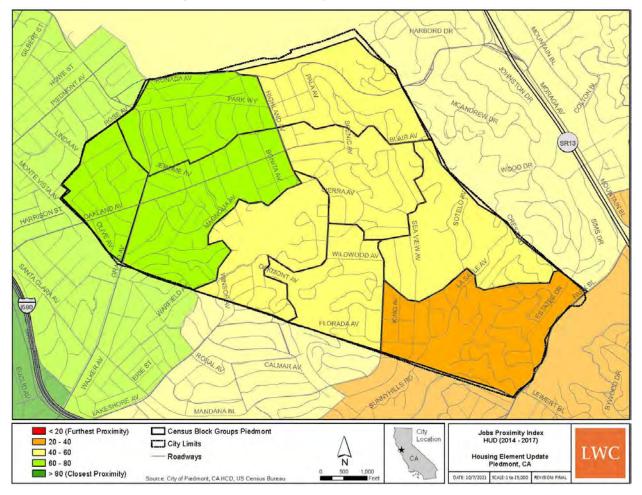


Figure F-15: Jobs Proximity Index (HUD, 2014 - 2017)

Source: HCD AFFH Spatial Data

<sup>14</sup> Longitudinal Employer-Household Dynamics (LEHD), OnTheMap, 2018.

F-28 | Piedmont

## Disparities in Access to Opportunity for Persons with Disabilities

People with disabilities often experience challenges with accessibility, discrimination, and housing choice that make it difficult to find suitable housing to meet their needs. This section analyzes such disparities to ensure the City is able to adequately serve its residents with disabilities.

According to the Needs Assessment (Appendix A, Figure A-23), the most common types of disabilities in Piedmont in 2018 were hearing difficulty followed by independent living difficulty. Disability categories are counted separately and are not mutually exclusive, as an individual may report more than one disability. A total of 7.1 percent of Piedmont residents have a disability of some kind according to 2015 to 2019 ACS data.

The California Department of Developmental Services (DDS) currently provides community-based services to approximately 350,000 persons with developmental disabilities and their families through a statewide system of regional centers, developmental centers, and community-based facilities. DDS also provides data on developmental disabilities by age and type of residence. According to DDS and as shown in the Needs Assessment (Appendix A, Table A-6), there are about 44 residents with a development disability in Piedmont with most of them (34) able to live in their own home with their parent or guardian.

There are a variety of housing types appropriate for people with disabilities, such as licensed and unlicensed single-family homes, group homes, and transitional and supportive housing. The design of housing-accessibility modifications, proximity to services and transit, and the availability of group living opportunities represent some of the types of considerations that are important in serving this need group. The Housing Constraints Appendix (Appendix C) discusses how the City permits various housing types, including the allowance for reasonable accommodations. While there are no current supportive housing projects in Piedmont, the City has approved several applications for reasonable accommodation.

Several facilities in Alameda County provide care and housing for people with disabilities. These include the Housing Consortium of the East Bay, Community Resources for Independent Living, and EveryOne Home. Also, the Center for Independent Living with locations in Berkeley and Oakland provides services for people with disabilities as does the Alameda County Health Care Services Agency.

Furthermore, the Alameda County Social Services Agency operates the In-Home Supportive Services (IHSS) program for low-income seniors or people with disabilities. This program provides support for individuals such as meal preparation, laundry, house cleaning, and personal care to enable them to live at home.

### **Disparities in Access to Transportation Opportunities**

The HUD Low Transportation Cost Index is based on estimates of transportation costs for a family that meets the following description: a three-person single-parent family with income at 50 percent of the median income for renters for the region. These estimates originate from the Location Affordability Index (LAI). Transportation costs are modeled for census tracts as a percent of income for renters in these households.

Index values are inverted, and percentile ranked nationally, with values ranging from 0 to 100. Higher index values indicate lower transportation costs in that neighborhood. Transportation costs may be low within a tract for a range of reasons, including greater access to public transportation and the density of homes, services, and jobs in that area.

Figure F-16 shows the Transportation Cost Index ranges in Piedmont. The City contains only one range for the index, the 79 to 99 quintile. The index values in the eastern and western census tracts are 85 and 90, respectively. The values indicate those areas of Piedmont are estimated to have lower transportation costs than that percentage (85 and 90) of the nation. Transportation costs are therefore estimated to be very low across the City and access to transportation options are relatively even.

Residents have several public transit options. Piedmont contains several Alameda Contra Costa Transit District (AC Transit) bus routes. Three AC Transit bus routes through Piedmont provide trans-bay access (lines C, P, and V) and four AC Transit routes (lines 11, 12, 18, and 41) provide local bus service to Piedmont. The transbay bus routes generally provide westbound transportation in the morning and eastbound traffic in the late afternoon on weekdays. Residents also have access to on-demand shuttle and ride services for residents with disabilities and other special needs through the East Bay Paratransit Consortium.

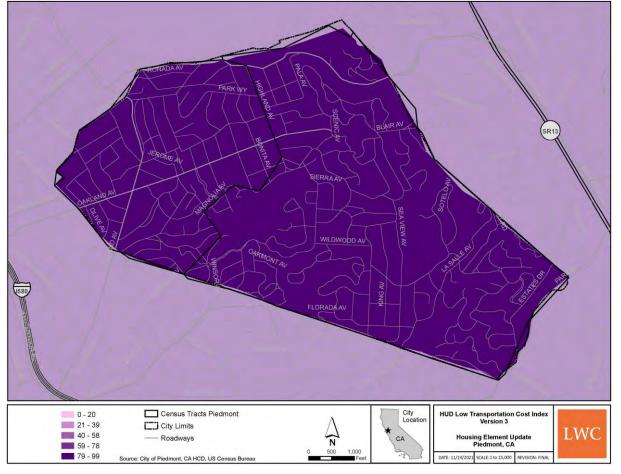


Figure F-16: HUD Low Transportation Cost Index

Source: HUD Spatial Data

# F.2.6 Disproportionate Housing Needs

Disproportionate Housing Needs analyzes if there are significant disparities in the proportion of members of a protected class that may be experiencing a category of housing need (e.g. overpayment, overcrowding, or substandard housing) when compared to the proportion of members of another group experiencing the same housing need in the City.

# Overpayment

HUD defines overpayment, or "housing cost burden", as households paying 30 percent or more of their gross income on housing expenses, including rent or mortgage payments and utilities. Housing cost burden is considered a housing need because households that overpay for housing costs may have difficulty affording other necessary expenses, such as childcare, transportation, and medical costs.

# **Overpayment by Renters**

Renters are more likely to overpay for housing costs than homeowners. As presented in the Needs Assessment (Appendix A), 21.1 percent of renters across Piedmont are cost burdened. The percentage of renter households exhibiting cost burden is highest in western census tract where there is a mix of housing types at about 25 percent and is about 16 percent in the eastern portion of the City (Figure F-17). This census tract also contains the highest amount of LMI population at about 11 percent. According to the Needs Assessment (Appendix A), a total of 37 percent of households in Alameda County are cost burdened.

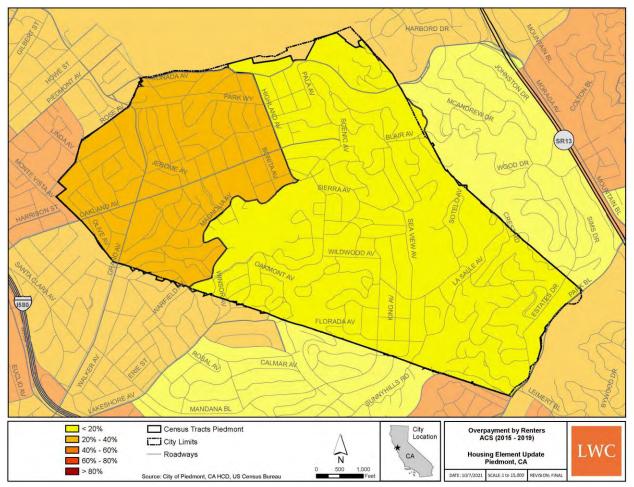


Figure F-17: Overpayment by Renters (2015 - 2019)

Source: HCD AFFH Spatial Data

### **Overpayment by Homeowners**

Homeowners generally experience a lower rate of cost burden than renters. Figures F-18 shows the percentages of homeowners experiencing overpayment in the 2015 to 2019 time period. Percentages of homeowners experiencing overpayment are about 24 percent in the eastern census tract and approximately 34 percent in the western tract. As noted above, a total of 37 percent of households in Alameda County are cost burdened.

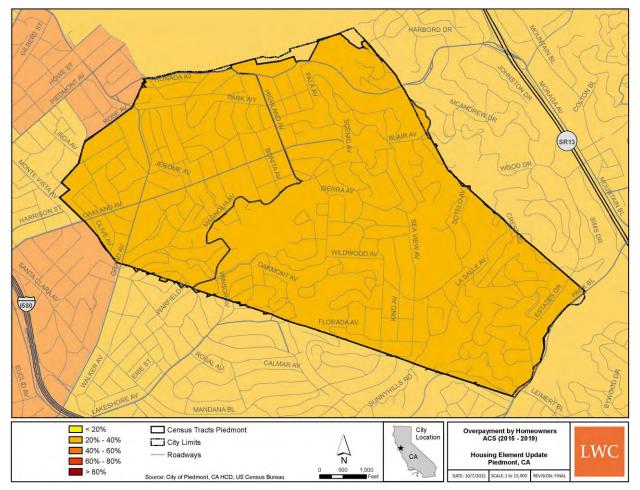


Figure F-18: Overpayment by Owners (2015 - 2019)

Source: HCD AFFH Spatial Data

### Overcrowding

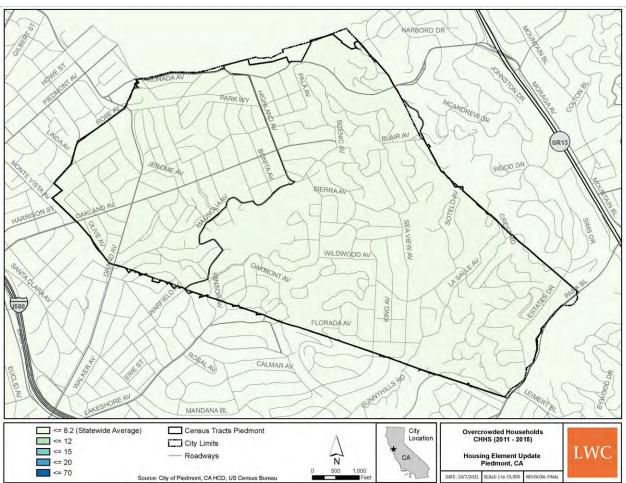
Overcrowding is defined by the Census as a unit in which more than one person occupies a room (excluding bathrooms and kitchens) while severe overcrowding occurs when more than 1.5 people occupy a room. Overcrowded households are an indicator of housing needs, as lower income families or individuals may choose to live together in smaller spaces to save money on housing costs.

In addition to the strain on residents' mental health, overcrowding can also lead to more rapid deterioration of the property due to increased usage. According to the 2015 to 2019 ACS data, 0.2 percent of households in Piedmont experienced overcrowding and 0.1 percent experienced severe overcrowding. The City's overcrowding rates are much less than Alameda County at 5.0 percent and the City's severely overcrowded rate is also much lower than the county's 2.8 percent (Table F-6).

Table F-6: C	Overcrowding and	Severe 0	Overcrowding	Rates

	Piedr	Alameda County							
Occupants Per Room	Units	Percentage	Percentage						
1.01 to 1.5	9	0.2%	5.0%						
1.51 or more	5	0.1%	2.8%						
Source: ACS 5-Year Estimates, Table DP04									

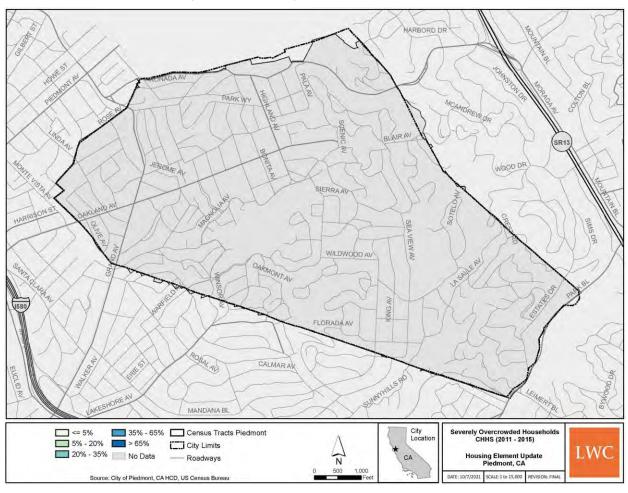
The distribution of overcrowded households in Piedmont are shown by census tract in Figure F-19. Both tracts within the City are below the state average levels of overcrowding at equal to or less than 8.2 percent. The statewide spatial data for severe overcrowding did not contain any values in the vicinity of Piedmont as shown in Figure F-20.



### Figure F-19: Overcrowded Households

Source: HCD AFFH Spatial Data

Figure F-20: Severely Overcrowded Households

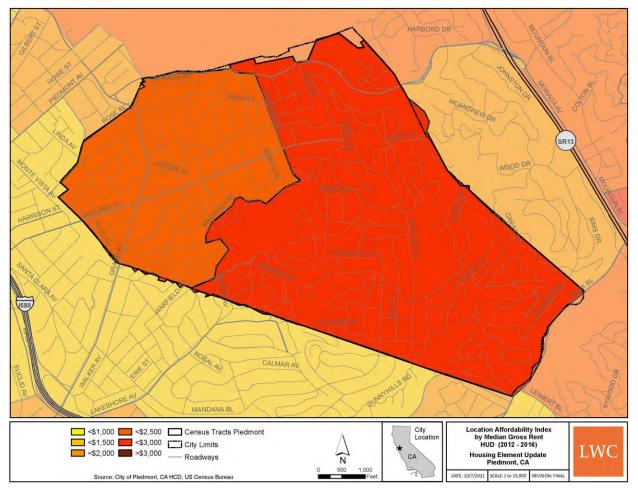


Source: HCD AFFH Spatial Data

### **Location Affordability Index**

Figure F-21 shows the median gross rent across Piedmont per HUD's Location Affordability Index for the years 2012 to 2016. This index estimates household housing and transportation cost on a neighborhood-scale. These estimates show that most of the City has a relatively high index value between \$2,500 and \$3,000 per month. The western census tract has the next lower index value of between \$2,000 and \$2,500 per month.

This Needs Assessment (Appendix A) indicates the median monthly rent paid in Piedmont in 2019 was \$3,130 according to ACS 2015 to 2019 data. This rent amount is primarily affordable to above-moderate income households but would be considered a cost-burden for moderate to lower-income households. It is more expensive to rent housing in Piedmont than it is in Alameda County and the Bay Area (Needs Assessment Appendix A, Figure A-40).



#### Figure F-21: Location Affordability

Source: HCD AFFH Spatial Data

# **Substandard Housing**

Incomplete plumbing or kitchen facilities can be used as a proxy to indicate substandard housing conditions. According to the 2015 to 2019 ACS, no Piedmont households lacked complete plumbing facilities and no households lacked complete kitchen facilities. Within Alameda County the number of households lacking each are 0.4 percent and 1.0 percent, respectively (Table F-7).

The age of housing stock can also be an indicator of substandard housing. As homes get older, there is a greater need for maintenance and repair. If not properly addressed, an aging housing stock can result in poorer living standards, incur more expensive repair costs and, under certain conditions, lower overall property values.

Piedmont's housing stock is generally older than that of Alameda County. According to the Needs Assessment (Appendix A), 86.5 percent of Piedmont's housing stock was built before 1960 compared to 39.2 percent of units in Alameda County.

The greatest share of Piedmont's housing units was built in 1939 or earlier, with 2,523 units constructed during this period, or approximately 64.1 percent of all housing units. The largest portion of Alameda County housing units were built between 1960 and 1979.

	Pied	lmont	Alameda County						
Substandard Condition	Units	Percentage	Percentage						
Lacking complete plumbing facilities	0	0.0%	0.4%						
Lacking complete kitchen facilities	0	0.0%	1.0%						
Source: ACS 5-year estimates 2015-2019, Table DP04									

# Displacement Risk

The University of California Berkeley's Urban Displacement Project (UDP) uses data-driven research to produce maps identifying sensitive communities that are at-risk of displacement. UDP defines sensitive communities as currently having "populations vulnerable to displacement in the event of increased redevelopment and drastic shifts in housing cost". Vulnerability was determined based on the following characteristics:

The share of very low-income residents is above 20 percent:

AND

The tract meets two of the following criteria:

- Share of renters is above 40 percent
- o Share of people of color is above 50 percent
- Share of very low-income households that are severely rent burdened households is above the county median
- Percent change in rent is above county median rent increase
- Rent gap, which is the difference between tract median rent and median rent for surrounding areas

UDP has not identified any vulnerable communities within City limits (Figure F-22).

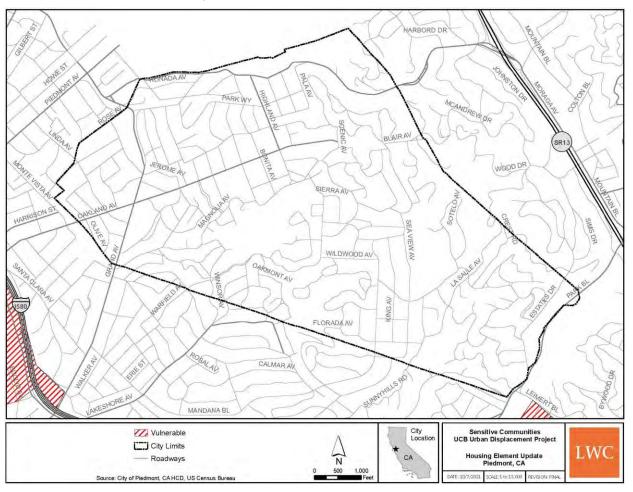


Figure F-22: Vulnerable Communities (2019)

Source: HCD AFFH Spatial Data

### Homelessness

Information on homelessness and City resources for homeless persons is provided in Section A.3.4 Special Housing Needs of the Needs Assessment (Appendix A).

The US Department of Housing and Urban Development (HUD) requires communities to conduct a Point-in-Time (PIT) Count of individuals and families experiencing homelessness every two years in January. The most recent PIT for Alameda County was conducted in 2019 and was managed by the Office of Homeless Care and Coordination within the Alameda County Health Care Services Agency. According to the most recent PIT, there were no sheltered or unsheltered homeless populations in Piedmont at that time.

Piedmont is part of the Alameda County Continuum of Care (CoC). The lead agency for the Alameda County COC is EveryOne Home which is a network of private and public sector homeless service providers established to promote community-wide planning and strategic use of resources to address homelessness. As a member of the Alameda County CoC, EveryOne Home can provide homeless services to all individuals requiring support within Piedmont.

# F.2.7 Other Relevant Factors

### Rates of Homeownership by Race and Ethnicity

The homeownership rate is about 88 percent in Piedmont compared to about 54 percent in Alameda County. However, not all racial and ethnic groups have a similar probability of owning a home. The 2019 ACS data for percentages of occupied housing units by race in Piedmont is presented in Table F-8.

The rates of homeownership are lower than renting for Black residents and individuals identified as some other race alone. The difference is greatest for Black residents by a 0.7 to 5.2 percent margin. Asian residents are more than twice as likely to own their housing unit than rent. Renting versus ownership rates are similar for Latinos at 1.9 to 2.6 percent, respectively. Groups that have lower rates of homeownership are more at risk of being displaced due to rising rental prices.

Race/Ethnicity	Renter	Occupied Units	Owner (	Occupied Units	Total Occupied Units					
	Number	% of Total	Number	% of Total						
White alone, not Latino	399	85.8%	2,780	82.4%	3,179					
Black or African American alone	24	5.2%	22	0.7%	46					
American Indian and Alaska Native alone	0	0.0%	0	0.0%	0					
Asian alone	33	7.1%	539	16.0%	572					
Native Hawaiian/Other Pacific Islander alone	0	0.0%	0	0.0%	0					
Some other race alone	9	1.9%	0	0.0%	9					
Two or more races	0	0.0%	32	0.9%	32					
Hispanic or Latino origin	9	1.9%	89	2.6%	98					
Source: ACS 2019 5-Year Estimates, Table S2502										

### Table F-8: Housing Tenure by Race/Ethnicity in Piedmont (2019)

One obstacle to home ownership is lack of access to the first tier of the financial system to obtain banking services and loans. The Federal Financial Institutions Examination Council (FFIEC) provides the Community Reinvestment Act (CRA) July 2021 census tract spatial data known as CRAMap 2021 (www.ffiec.gov/cra/). Included in the CRAMap 2021 spatial data is the Unbanked index which provides an estimate of households lacking access to the primary banking system. This index estimates the likelihood of a household will lack both a savings and checking account with a bank, thrift, or credit union.

Figure F-23 presents the estimates for the percentages of households that lack access to banking and credit from the CRAMap 2021 Unbanked index. Identifying areas with relatively higher levels of residents without access to the primary banking system can facilitate the process of providing them first-tier financial services. This may aid lower income residents in avoiding a dependency on second-tier services, particularly predatory lenders.

As displayed in Figure F-23, estimates of households without access to primary banking and credit are very low across the City. The eastern and western census tracts have very low estimates of unbanked households where the rates are 0.15 to 0.32 percent, respectively.

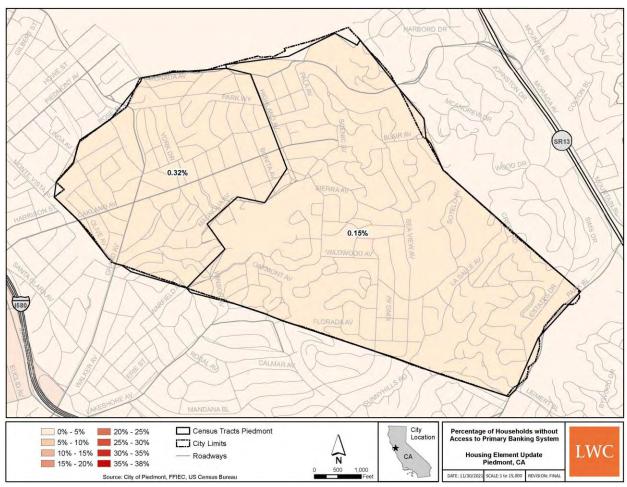


Figure F-23: Percentage of Households without Access to Banking or Credit

Source: FFIEC CRAMap 2021 Spatial Data

### Housing Units by Type

As described in the Needs Assessment (Appendix A), Piedmont's housing stock is over 93 percent detached single-family homes, and though multi-family housing of five or more units saw a 30-unit (34.5 percent) increase between 2010 and 2020, the City's housing stock has seen little growth. As described in the Constraints Analysis (Appendix C), the static housing growth rate is maintained by the application of large-lot, single-family residential zoning districts to the vast majority of residential land in the City, with only a handful of smaller lots allowing for higher densities and reduced setbacks.

Even in these multi-family and mixed-use zones, three-story height limitations, maximum lot coverage requirements, and other development standards result in a cumulative impact that affects the feasibility of denser projects. Furthermore, <u>section 9.02 of</u> Piedmont's City Charter requires a majority of voters to approve zoning map changes, which may present significant cost, timing, and logistical constraints to future housing policya provision which can be misunderstood by members of the public. However, the Zoning Code allows residential use in all zones, and the City Charter allows residential densities. <u>development regulations</u>, and zoning standards to be modified without a ballot initiative. In practice, the Charter has not been and is not expected to be a constraint on housing development during the Housing Element period.

Increasing multi-family housing would help to diversify Piedmont's housing stock, promote housing choice and housing mobility, and accommodate the needs of residents with varying income levels-and housing preferences. Multiple policies and programs are included in the Housing Element to promote a greater mix of housing types, including the activation of new land for housing development (i.e., City-owned parcels, religious facility sites). increasing the maximum allowed density in existing multi-family/mixed-use zones, incentivizing the merging of small lots, allowing parking reductions for various housing types, and evaluating the City Charter for its impact on housing production, up to and including an amendment to the Charter if it is determined to be a constraint. Program 1.D (Religious Affiliated Housing), Program 1.E (Require ADUs for New Single-Family Residence Construction), Program 1.F (Increase Allowances for Housing in Zone B), Program 1.G (Facilitating Multi-family Development in Zone C), Program 1.H (Increase Allowances for Housing in Zone D), Program 1.J. (SB 9 Facilitation), Program 1.I (Lot Mergers to Facilitate Housing in Zone C and Zone D), and Program 1.L (Specific Plan). These new programs activate land for housing development, increase the maximum allowed density in existing multi-family/mixed-use zones, and incentivize the merging of small lots. In addition, these programs, as well as 4.L (Allow Parking Reductions for Multi-Family, Mixed-Use, and Affordable Projects) and 4.Q (Parking Reductions for Persons with Disabilities, Seniors, and Other Housing Types), will modify development standards and reduce or eliminate parking (or replacement parking) for special needs populations and for multi-family, mixed-use, and affordable projects.

Program 4.G directs the City to addresses misconceptions about the City Charter, and Program 4.H (Reform the Municipal Code to Clarify the Charter) directs the City to further clarify the implementation of Section 9.02 of the City Charter regarding the limits of its impact on housing regulation..

# F.2.8 Summary of Fair Housing Issues

Access to opportunity in Piedmont is approximately evenly distributed across the City as evidenced by each TCAC score which is relatively consistent in both census tracts. However, the City meets the criteria to be considered a RCAA and several datasets suggest that non-White residents generally experience different economic conditions than White residents.

Latinos experience higher rates of poverty relative to their overall proportion of the City's population than White residents. Latinos comprise about 4.2 percent of the City's population but 7.0 percent of Latinos live below the poverty level, an estimated 33 residents. More Non-White residents are located in the westernmost census block group of the City. The census tract that overlaps this block group also contains the highest amount of LMI population at about 11 percent and exhibits the highest amount of overpayment by renters in Piedmont. Further, this western census tract contains the highest level of persons with a disability at about eight percent. Another Citywide fair housing issue is high rates of overpayment by homeowners. Also, the City experiences high to very high Location Affordability Index rates.

### The four most-pressing fair housing issues in Piedmont are the following:

1. The primary fair housing issue in Piedmont is disproportionate housing needs, meaning certain groups experience housing challenges (like cost-burden and overpayment) at a greater rate than other groups, because it affects the most residents and protected classes. The contributing factor to this primary issue is land use and zoning laws limiting where multifamily housing can be built. This contributing factor is evident due to the high levels of overpayment by homeowners and renters within both higher and lower income households. These indicators suggest that both higher and lower income households, encompassing various household sizes and characteristics, may choose more affordable housing if

available. <u>The Housing Element includes new programs to increase the production of multifamily</u> housing including Program 1.D (Religious Affiliated Housing), Program 1.F (Increase Allowances for Housing in Zone B), Program 1.G (Facilitating Multi-family Development in Zone C), Program 1.H (Increase Allowances for Housing in Zone D), Program 1.J (SB 9 Facilitation), Program 1.I (Lot Mergers to Facilitate Housing in Zone C and Zone D), and Program 1.L (Specific Plan).

- 2. The second fair housing issue is also disproportionate housing needs because of the contributing factor of a lack available affordable units in a range of sizes. A combination of very high Location Affordability Index rates and high levels of overpayment indicate the need for more affordable housing. High levels of overpayment by renters in the western census tract and high rates of overpayment by homeowners on both tracts in the City indicates that many residents may be struggling to afford housing costs. <u>The Housing Element includes new programs to increase the production of multifamily housing including Program 1.D (Religious Affiliated Housing), Program 1.F (Increase Allowances for Housing in Zone B), Program 1.G (Facilitating Multi-family Development in Zone C), Program 1.H (Increase Allowances for Housing in Zone D), Program 1.L (Specific Plan).</u>
- 3. The third fair housing issue is segregation and integration due to the contributing factor of limited options for affordable housing within Piedmont where both census tracts meet the criteria of a RCAA. <u>The following new Housing Element programs promote integration and housing mobility within the region:</u> Program 1.D (Religious Affiliated Housing), Program 1.F (Increase Allowances for Housing in Zone B), <u>Program 1.G (Facilitating Multi-family Development in Zone C)</u>, Program 1.H (Increase Allowances for Housing in Zone D), Program 1.J (SB 9 Facilitation), Program 1.I (Lot Mergers to Facilitate Housing in Zone C and Zone D), and Program 1.L (Specific Plan).
- <u>4.</u> The fourth fair housing issue is also segregation and integration because of a history of community opposition to building more housing in Piedmont. Evidence of past opposition is demonstrated by the Charter requirement preventing any zone reclassification without voter approval, the continued quantity of City land resources restricted to single-family zoning. section 9.02 requirement preventing any zone reclassification without voter approval, the continued quantity of City land resources restricted to single-family zoning. section 9.02 requirement preventing any zone reclassification without voter approval, and public misconceptions about section 9.02. The City Charter allows residential densities, development regulations, and zoning standards to be modified without a ballot initiative. In practice, the Charter has not been and is not expected to be a constraint on housing development during the Housing Element period. Program 4.G directs the City to addresses misconceptions about the City Charter, and Program 4.H (Reform the Municipal Code to Clarify the Charter) directs the City to further clarify the implementation of Section 9.02 of the City Charter regarding the limits of its impact on housing regulation.

# Section F.3 Sites Inventory

AB 686 requires a jurisdiction's site inventory to be consistent with its duty to affirmatively further fair housing. This section evaluates the City's sites inventory locations against various measures in the Assessment of Fair Housing that includes income level, racially and ethnically concentrated areas of poverty, access to opportunity, and environmental risk to determine any socio-economic patterns or implications.

Table F-9 provides a Census tract<u>and block</u>-level summary of all RHNA units relative to a variety of characteristics that impact fair housing choice<u>(incorporating data as available at the Census block level)</u>. As shown in Table F-9, the creation of new housing units within the two Census tracts in Piedmont will increase access to opportunity, provide housing with low exposure to environmental hazards, and integrate existing racially concentrated areas of affluence.

<u>Although Piedmont is a small cohesive City with no separate neighborhoods, to understand the effects of the sites inventory relative to AFFH indicators on a more meaningful, fine-grained scale, the City investigated available information at the Census block group level, in addition to the Census tract level, described above.</u>

As shown by Table F-9 and the figures below, sites in the inventory at all income levels are well distributed throughout the City's various Census block groups. Table F-9 demonstrates that sites accommodating abovemoderate units exist in all but one of the City's nine Census block groups. As shown in the sites inventory tables in Appendix B, these above-moderate income sites largely correspond to parcels in Zones A and E<sup>15</sup>, which apply to a majority of the City's land area, are located throughout the City, and are not isolated in any one geographic location. Additionally, the sites inventory assumes 160 units to be accommodated through ADUs, including 96 units expected to be affordable to lower-income households.

ADUs are a meaningful part of the sites inventory but are not mapped, and therefore do not show up in Table F-9 or subsequent maps. This means an additional number of housing units equal to 25 percent of the sites inventory is expected to be located primarily in Zones A and E and scattered throughout these zones. These areas with single-family development hold the greatest opportunity to take advantage of new programs to support affordable housing on sites affiliated with religious institutions, Program 1.J (SB 9 Implementation), and the City's successful ADU incentive programs. ADU programs in this Housing Element continue successful programs in the 5<sup>th</sup> Cycle and support the following 6<sup>th</sup> Cycle housing programs:

- Program 1.B: Market-Rate Accessory Dwelling Units
- Program 1.C: Public Engagement for Accessory Dwelling Units
- Program 1.E: Require ADUs for New Single-Family Residence Construction
- Program 1.M: Manufactured and Mobile Home
- Program 3.B: Increase Number of Legal Accessory Dwelling Units
- Program 3.C: Monitoring Accessory Dwelling Unit Missed Opportunities
- Program 3.D: Monitoring Additional ADU Development Opportunities
- Program 3.E: Affordable Housing Fund
- Program 3.F: Incentives for Rent-Restricted ADUs
- Program 3.H: Monitor ADU Occupancy/Affordability

To further promote the development of housing units and a diversity of housing options in all zones and Census Blocks, the City is implementing Program 1.J (SB 9 Facilitation Amendments) which is intended to promote housing mobility through housing diversity, more housing choices, and affordability in areas of greatest

Appendix F: Affirmatively Furthering Fair Housing

<sup>&</sup>lt;sup>15</sup> There are some above moderate sites in Zones B and D as well. To promote their redevelopment for housing, please see the many relevant programs in the main body of this Housing Element.

opportunity, including missing middle housing (such as triplexes and quadplexes) up to four units in single family zones across all Census Blocks (also see Section F.3.2 below and Section IV of this Housing Element for more information in this regard). While not relied upon to accommodate the RHNA, the City's housing target for Program 1.J is 40 units total, at all income levels. It is clear from the above analysis and in Table F-9 that the City's sites are well distributed and integrated throughout the entire City, for all income levels, and that all areas within the City are expected to accommodate and promote housing growth, housing diversity, housing affordability, and housing mobility.

Census Tract			RHNA Capacity			AFFH Indicators										
	Existing	R	ния Сара	city	Block	Integration and Segregation Access to Opportunity			ity	Dis	Vment     Overpayment       %     24.1%					
	Households	Lower	Mod.	Above Mod.	Group	Median Income	Poverty Rate	Low / Mod. Income Pop.	Non-White Pop.	Disability Rate	Resource Designation	Job Proximity Index	CalEnviroScreen Score	Overcrowding	Renter Overpayment	
<b>4261</b> 2,	2,206	97	50	145		\$204,828 - \$250,000	1.5%	8.74%	17.2% - 38.6%	6.7%	Highest	38 - 53	0.3%	0.8%	16.4%	24.1%
		<u>60</u>	<u>0</u>	<u>81</u>	<u>1</u>	<u>\$250,000+</u>	<u>1.9%</u>		<u>25.2%</u>	<u>7.9%</u>						
		<u>0</u>	<u>0</u>	<u>8</u>	<u>2</u>	<u>\$231,736</u>	<u>0%</u>		<u>6.4%</u>	<u>0%</u>						
		<u>37</u>	<u>25</u>	<u>16</u>	<u>3</u>	<u>\$250,000+</u>	<u>0.4%</u>		<u>27.0%</u>	<u>0%</u>						
		<u>0</u>	<u>0</u>	<u>23</u>	<u>4</u>	<u>\$215,613</u>	<u>3.5%</u>		<u>19.6%</u>	<u>0%</u>						
		<u>0</u>	<u>25</u>	<u>4</u>	<u>5</u>	<u>\$250,000+</u>	<u>1.1%</u>		<u>36.1%</u>	<u>0%</u>						
		<u>0</u>	<u>0</u>	<u>13</u>	<u>6</u>	<u>\$204,828</u>	<u>1.7%</u>		<u>14.3%</u>	<u>0%</u>						
4262	1,728	83	17	92		\$154,777 - \$248,125	3.7%	10.63%	26.7% - 42.9%	7.8%	Highest	61 - 71	13.2%	0.3%	25.4%	33.5%
		<u>0</u>	<u>0</u>	<u>0</u>	<u>1</u>	<u>\$211,250</u>	<u>9.4%</u>		<u>22.9%</u>	<u>9.1%</u>						
		<u>0</u>	<u>0</u>	<u>29</u>	<u>2</u>	<u>\$248,125</u>	<u>1.6%</u>		<u>21.8%</u>	<u>3.2%</u>						
		<u>83</u>	<u>17</u>	<u>63</u>	<u>3</u>	<u>\$154,777</u>	<u>0.8%</u>		<u>38.0%</u>	<u>0%</u>						

### Table F-9: Census Tract/<u>Block Group</u> Analysis Summary

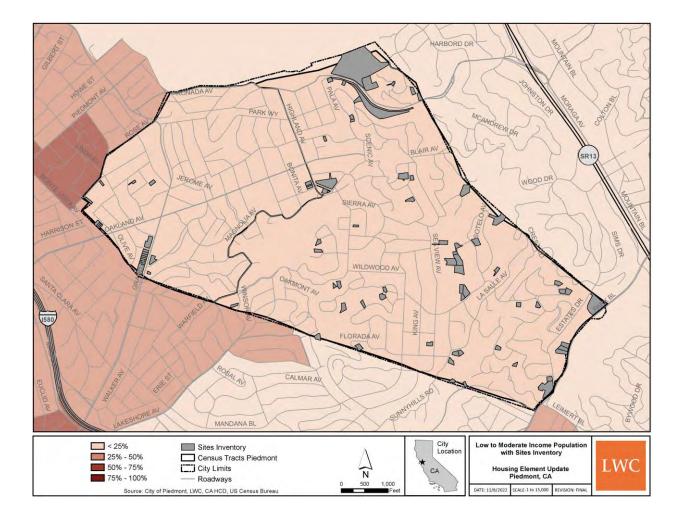
This page left intentionally blank

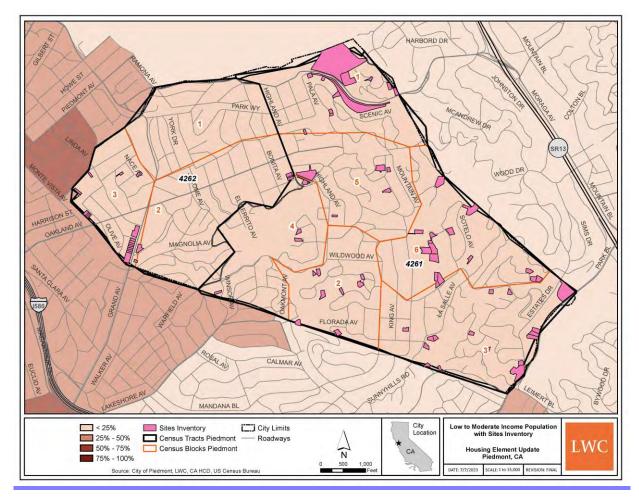
\_\_Appendix F: Affirmatively Furthering Fair Housing

# F.3.1 Potential Effects on Patterns of Segregation

A comparison of a jurisdiction's site inventory against its LMI households and R/ECAP area can reveal if the City's accommodation of housing is exacerbating or ameliorating segregation and social inequity. Figure F-24 shows the locations of Piedmont's sites inventory relative to LMI concentrations, and Figure F-25 shows the distribution of site area relative to the area of LMI concentrations.

Figure F-24: Sites Inventory and LMI Households





Source: HCD AFFH Spatial Data and LWC

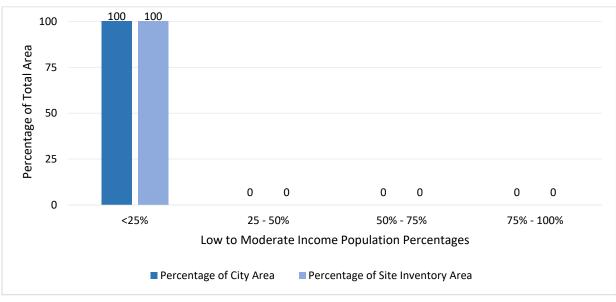
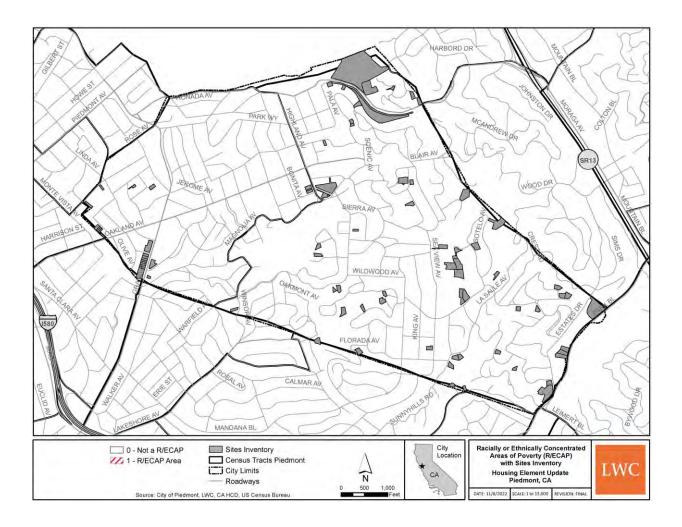


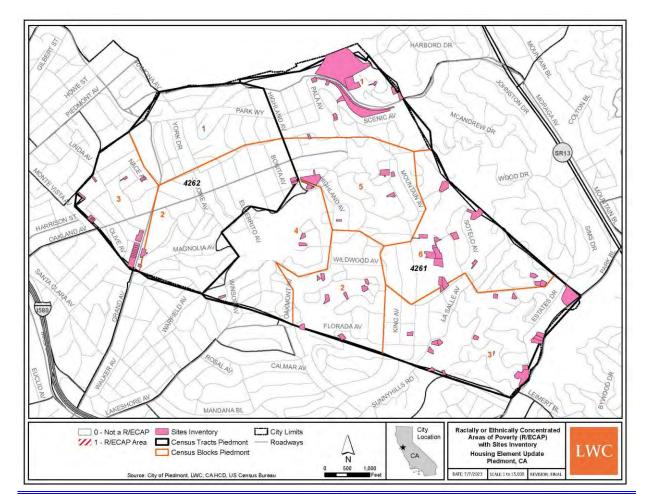
Figure F-25: Percentage of City and Sites Areas across Low to Moderate Income Populations

Source: HCD AFFH Spatial Data and LWC

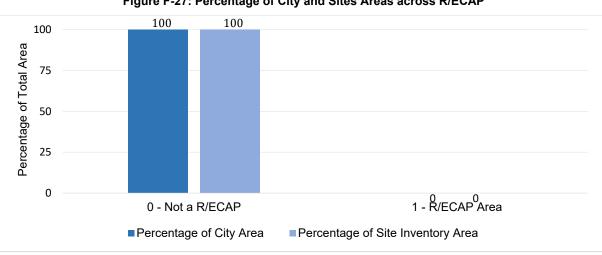
The City contains one LMI percentage category, less than 25 percent LMI households. Very minor amounts of City area along the boundary are in the second and third LMI quartiles and these areas may result from misalignments in the spatial data, but they comprise only about 0.29 percent of City area. If a site was located in more than one quartile it was placed into the category containing the majority of its area, which was the first quartile in each case. One site on Oakland Avenue is fully located in the second LMI quartile but this site only accounts for about 0.2 percent of City area (about 0.08 acres). Since areas are rounded to the nearest whole percentage, the amount of City and site area within the first LMI quartile is 100 percent. The sites inventory is not anticipated to exacerbate fair housing issues with regard to LMI households.

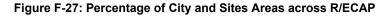
Figures F-26 and F-27 display the site inventory area associated with R/ECAP. As previously noted, Piedmont does not have any R/ECAPs within its boundaries. The amounts of City and sites inventory areas that are not within a R/ECAP is therefore 100 percent.





Source: HCD AFFH Spatial Data and LWC





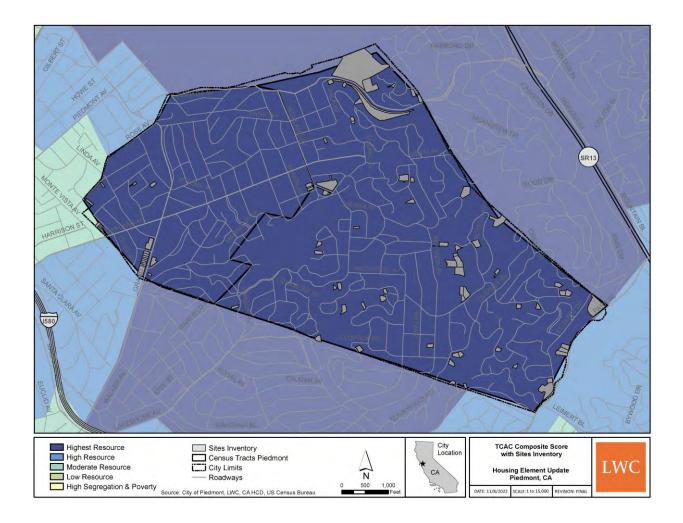


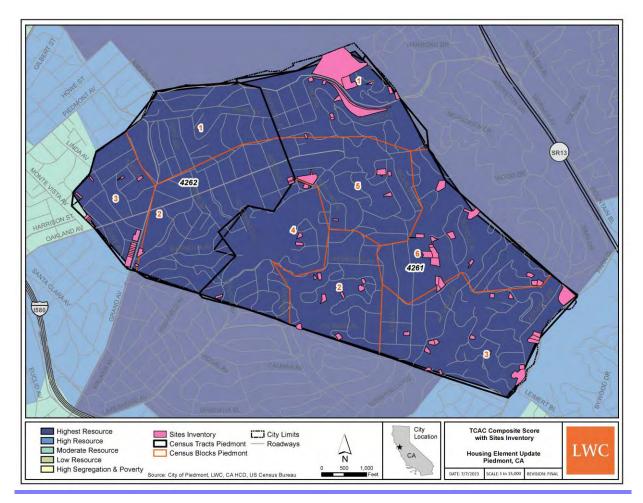
#### F.3.2 **Potential Effects on Access to Opportunity**

Figure F-28 shows sites inventory locations across the City's TCAC Opportunity Areas. The City is categorized mostly as highest resource area based on the TCAC Composite Score. These areas have been scored based

on very good access to high quality schools and economic opportunities. A total of 99 percent of City and site areas are within the highest resource TCAC Composite score. The sites inventory is therefore not anticipated to exacerbate fair housing trends regarding access to opportunities.

Figure F-28: Sites Inventory and TCAC Composite Score





Source: HCD AFFH Spatial Data and LWC

Figure F-29 shows the distribution of Piedmont sites across the TCAC Opportunity Area Composite Score categories. The City is comprised primarily of one category, highest resource (99 percent of the City). A minor amount of City and site areas (one percent) are in high and moderate resource areas, respectively. As mentioned previously however, these areas may result from misalignments in the spatial data and do not significantly affect the analysis. If a site was located on the boundary between two scores it was placed into the category containing the majority of its area.

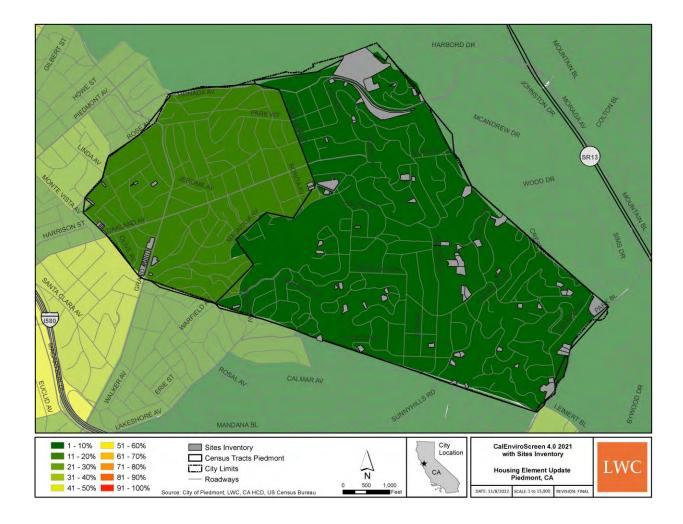


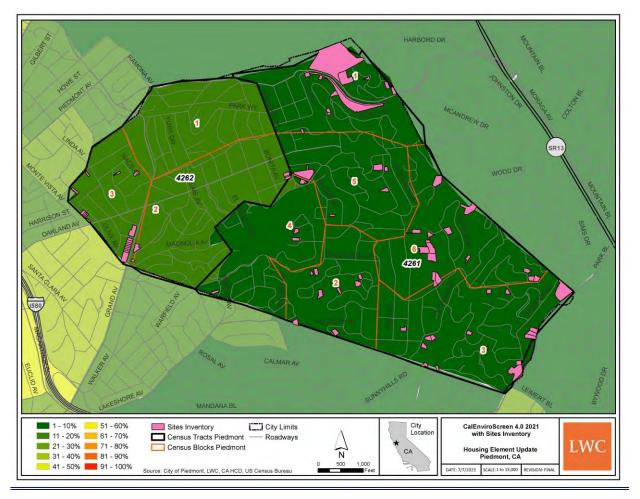
Figure F-29: Percentage of City and Sites Areas across TCAC Opportunity Areas

Source: HCD AFFH Spatial Data and LWC

Figure F-30 shows the sites inventory across the City's CalEnviroScreen scores. The City has two CalEnviroScreen scores, the largest area in the ranges 1 to 10 percent, first decile with lowest risk, and a smaller area in the 11 to 20 percent, second decile with low risk. Most sites are located in the lowest risk area.

Figure F-30: Sites Inventory and CalEnviroScreen Score





Source: HCD AFFH Spatial Data and LWC

Figure F-31 shows the distribution of sites across the range of CalEnviroScreen scores presented as deciles in Piedmont. The lowest CalEnviroScreen score encompasses 69 percent of City area and 92 percent of the sites inventory area. The next CalEnviroScreen score of the second decile covers 31 percent of City area and 8 percent of sites area. Environmental hazard risk is low across Piedmont and the sites inventory locations are not anticipated to exacerbate fair housing issues regarding exposure to environmental hazards.

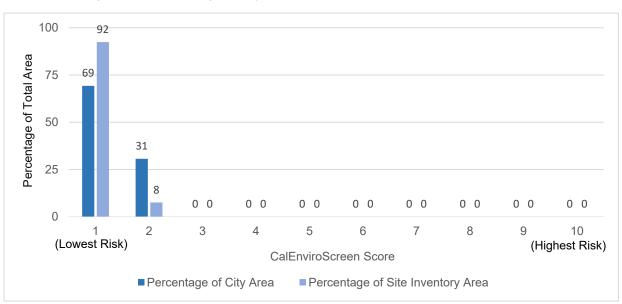


Figure F-31: Percentage of City and Sites Areas across CalEnviroScreen Scores

Piedmont is a cohesive community, driven largely by its small geographic area. Areas that may be seen as on the periphery of the City are still close to all of the City's services and amenities, and do not perpetuate existing nor form any new areas of concentration of poverty or segregation. Figure F-32 displays the City's sites inventory, broken down by affordability category, alongside the location of AC Transit bus routes/stops and relative proximity to City Hall and its amenities. A common way to think about proximity is to measure by walking distance. A comfortable 15-minute walk equates to about ½ mile or ¾ mile, depending on speed. Figure F-32 shows that most of the site inventory (and most of the City) is within a 15-minute walk radius from the City's Civic Center.

Lower- and moderate-income sites on the City's west side are located along the Grand Ave. commercial corridor and AC Transit Line 12, which connects the neighborhood to Berkeley (to the north) and Downtown Oakland (to the south), as well as several transit centers (BART, Amtrak, and ferry service). Likewise, lower- and moderate-income sites on the City's east side are in close proximity to AC Transit Line 33, which connects the neighborhood to commercial corridors in the nearby Oakland neighborhoods of Montclair (to the north) and Glenview (to the southwest), as well as BART stations in Downtown Oakland. Additionally, the AC Transit Transbay P Line connects Piedmont's Civic Center and Oakland Avenue with both Oakland and San Francisco's Downtowns. It is easily accessed by sites in the City's center and west side. Above-moderate income sites are otherwise distributed throughout the City= (see the introduction to Section F.3, above, for more information on the distribution of above-moderate income sites).

The mixed-income development anticipated in Moraga Canyon in the City's north is within half a mile of City Hall, accessible by foot via Moraga Avenue and Highland Avenue. Table F-10 demonstrates that the Moraga Canyon Specific Plan area is no further than one mile from schools, parks, recreation, transit, and civic services, including City Hall and the Fire Department.

Source: HCD AFFH Spatial Data and LWC

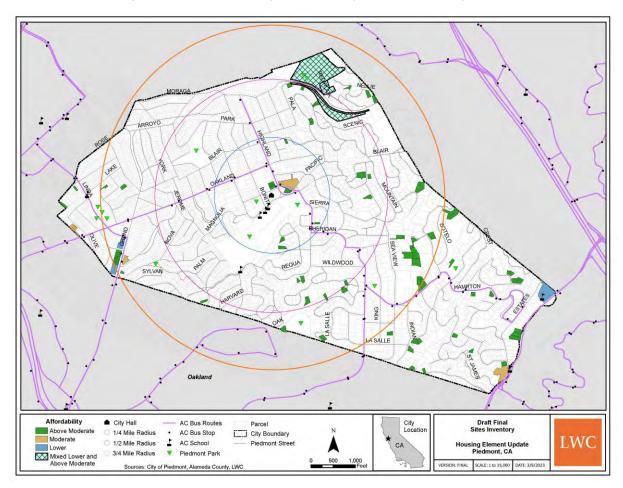


Figure F-32: Sites Inventory and Proximity to Transit and City Center

Source: LWC, AC Transit

Table F-10: Walking Distance to Public	Amenities from Moraga Canyon Specific Plan Area

Amenity	Walking Distance (mi.)			
Frank C. Havens Elementary School	0.8			
Piedmont Middle School	1.0			
Piedmont High School	0.9			
Mulberry's Market	0.8			
City Hall	0.8			
Bus Stop: Line 606 at Moraga Avenue & Highland Avenue	0.4			
Dracena Quarry Park <sup>1</sup>	0.8			
Piedmont Community Tennis Courts	0.9			
1 The proximity to the nearest park does not include Blair Park, Coaches Field, and Kenelly Kennelly Skate Park. These parks will be integrated in the specific plan area.				

# Section F.4 Contributing Factors and Meaningful Actions

Table F-11 lists the most prevalent fair housing issues and its corresponding contributing factors for the City of Piedmont, as prioritized through the findings from the above assessment. The top two priorities for the City of Piedmont, which will have the most immediate impact on AFFH issues, are to:

- Address restrictive land use and zoning laws to facilitate more housing and households in the City, <u>increasing to</u> <u>increase</u> the housing supply in high resource areas (all of the City is a high resource area, <u>)</u>.
- 2) Increase the variety of housing types that are affordable to a range of household income levels which will promote housing mobility and increase housing choice in areas of opportunity.

Fair Housing Issue	Contributing Factor	Priority
Disproportionate Housing Needs	Land use and zoning laws	1
Disproportionate Housing Needs	Availability of affordable units in a range of sizes	2
Segregation and Integration	Location and type of affordable housing	3
Segregation and Integration	Community opposition	4

# **Table F-11: Contributing Factors**

Table F-12 consists of each contributing factor, the City's strategy to address the factor, and the proposed housing programs the City will pursue to specifically overcome identified patterns and trends from the above assessment and proactively affirmatively further fair housing in Piedmont. Contributing factors and strategies with a high priority level are those that the City can directly address, while medium factors are either those that are longer term problems the City is working on or otherwise has limited ability to address.

The data and analysis that follows conforms to guidance provided by the HCD through its Building Blocks program and reflects the recommended AFFH analysis as identified by ABAG in its guidance to member communities. The analysis also recognizes that the City is located in the larger context of Alameda County and the Bay Area as a whole. Piedmont itself is an isolated enclave with its own particular development history that has created meaningful disparities between itself and neighboring communities, particularly in comparison with the City of Oakland. The City does not have extraterritorial zoning powers, nor does it have the ability to regulate land use and housing outside of its boundaries. However, this AFFH analysis recognizes that there are regional elements related to fair access to housing and Piedmont is committed to addressing these regional disparities where possible.

Contributing Factor	AFFH Strategy	Prioritization	Housing Implementation Programs
Land use and zoning laws limit housing diversity and housing development	Modify land use and zoning laws to be less restrictive	High	<ul> <li>1.D Allow Religious Institution Affiliated Housing Development in Zone A</li> <li>1.F Increase Allowances for Housing in Zone B</li> <li>1.G Facilitating Multi-Family Development in Zone C</li> <li>1.H Increase Allowances for Housing in Zone D</li> <li>1.I Lot Mergers to Facilitate Housing in Zone D</li> <li>1.Q Density Bonus Ordinance</li> <li>1.S ADU Compliance</li> <li>1.T On-and Off-Site Improvement Standards</li> </ul>

#### Table F-12: Meaningful Actions

# Table F-12: Meaningful Actions

Contributing Factor	AFFH Strategy	Prioritization	Housing Implementation Programs
Limited         availability of         affordable units         in a range of         sizes	Provide New Housing Choices and Affordability Options in Areas of Opportunity	High/Medium	<ul> <li>2.C Use of Original Materials and Construction Methods</li> <li>4.G Monitoring the Effects of the City Charter</li> <li>4.H. Modify Charter Regarding Zening Amondmente</li> <li>4.L Allow Parking Reductions for Multi-Family, Mixed-Use, and Affordable Projects</li> <li>4.M Facilitate Multi-Family and Residential Mixed-Use Projects by Right Subject to Objective Standards</li> <li>4.N Allow Transitional and Supportive Housing by Right in Zones that Allow Residential Uses</li> <li>4.O Allow Low Barrier Navigation Centers by Right in Zones that Allow Residential Uses</li> <li>4.P Residential Care Facilities</li> <li>4.Q Parking Reductions for Persons with Disabilities, Seniors-, and Other Housing Types</li> <li>4.R Permit Streamlining</li> <li>4.U Amend Conditional Use Permit Findings</li> <li>4.V Emergency Shelters as an Accessory Use</li> <li>4.W Place-Based Improvement Priority Program</li> <li>5.L Definition of Family</li> <li>1.B Market Rate Accessory Dwelling Units</li> <li>1.E Require ADUs for New Single-Family Residence Construction</li> <li>2.A CDBG Funding</li> <li>2.B Preservation of Small Homes</li> <li>3.C Monitoring Additional Accessory Dwelling Unit Missed Opportunities</li> <li>3.D Monitoring Additional Accessory Dwelling Unit Development</li> </ul>
Affordable	Provide More	High/Medium	Opportunities 3.E Affordable Housing Fund 3.F Incentives for Rent-Restricted ADUs 4.J Small Lot Housing Study 4.K Small Lot Affordable Housing Study 4.S Prioritize Sewer Hookups for Residential Development for Lower- Income Housing 5.A Shared Housing Publicity and Media Initiative 5.B Shared Housing Matching Services 5.H Housing for Extremely Low-Income Individuals and Households 5.I Housing for Extremely Low-Income Families 5.K Transitional and Supportive Housing for Extremely Low-Income Residents 7.D Fair Housing Task Force 1.J SB9 Facilitation Amendments
housing is limited by location and type of affordable housing	Choices of Different Affordable Housing Types	ngn/mealam	<ul> <li>1.5 SDS Pacific Plan</li> <li>1.M Manufactured and Mobile Homes</li> <li>1.R Lower-Income Sites Modifications to Address Shortfall</li> <li><u>1.U: Priority Development Area Designation</u></li> <li>2.D Condominium Conversions</li> <li>3.B Increase Number of Legal Accessory Dwelling Units</li> <li>3.G Inclusionary Housing</li> <li><u>7.E Fair Housing Mobility Program</u></li> </ul>

#### Table F-12: Meaningful Actions

Contributing Factor	AFFH Strategy	Prioritization	Housing Implementation Programs
Community opposition and limited awareness of new housing development options	Provide Information Regarding Affordable Housing to Educate Community	Medium	<ul> <li>1.C Public Engagement for Accessory Dwelling Units</li> <li>3.A Affordable Accessory Dwelling Unit Public Information Campaign</li> <li>4.A Media Strategy</li> <li>4.G Clarify the City Charter through Outreach to Residents</li> <li>4.H Reform the Municipal Code to Clarify the Charter</li> <li>5.A Shared Housing Publicity and Media Initiative</li> <li>5.G Faith Community Participation</li> <li>7.A Public Information</li> <li>7.C Housing Equity</li> </ul>

Historically, the City has primarily consisted of single-family residential use. According to the City's Land Use Element of the General Plan, single-family residential makes up just over 68 percent of the City's land uses. The historical prevalence of single-family zoning patterns in Piedmont in the past has limited housing mobility and access, especially for non-White and lower-income populations, as single-family zoning has historically correlated with racial and economic segregation. While Piedmont has become more racially and ethnically diverse over time, particularly over the last 20 years as described in Section A.2 of Appendix A, land use and zoning laws, limited affordable housing stock, and even market forces have contributed to fair housing issues, as described in Table F-12 above.

However, the City is taking measures to remedy these issues through various City programs. These programs are intended to facilitate housing mobility enhancement (more choices and affordability across geographies), as well as to promote new housing choices and affordability in areas of high opportunity (as noted above, all of Piedmont is an area of high opportunity). The City is providing new missing middle and multi-family housing opportunities through programs such as its SB 9 Program 1.J, which promotes missing middle housing types, the many programs to amend existing zoning districts to allow for more residential uses at higher densities, and through its suite of ADU programs, which are described in greater detail in the introduction to Section F.3 of this Appendix. Through the menu of programs described above, the City is proposing to intensify residential densities throughout the City.

<u>Furthermore, all of the programs identified below collectively enhance housing mobility (more choices and affordability across geographies, such as through Program 7.E, Fair Housing Mobility Program), new housing choices and affordability in higher opportunity and income areas (e.g., missing middle housing types), place-based strategies for community preservation (see Program 4.W, Place-Based Improvement Priority Program), and revitalization and displacement protection. <sup>16</sup> Table F-13 below identifies the programs and actions the City will implement to address contributing factors to the fair housing issues described in Table F-12 above. Table F-13 also describes the City's specific commitments, timelines and milestones, geographic targeting, and metrics to this effect.</u>

<sup>&</sup>lt;sup>16</sup> Piedmont complies with Alameda County's renter protection programs and State of California rental protection laws that support community preservation and displacement protection in Piedmont.

<u>Housing Element</u> <u>Programs</u>	<u>Specific</u> Commitment	Timeline	Geographic Targeting	2023-2031_Metric		
Restrictive Land Use and Zoning Laws						
Program 1.D: Allow Religious Institution Affiliated Housing Development in Zone A	Amend the Zoning Ordinance to allow religious institution affiliated housing development projects by right in Zone A as accessory to a permitted religious institution use, allow these uses at densities up to 21 units per acre, and update the parking requirements consistent with State law.	<u>Amend Zoning</u> <u>Ordinance by March</u> <u>2024.</u>	<u>Zone A</u>	Produce 70 moderate-income units during the planning period on Zone A sites with religious institutions.		
<u>Program 1.F: Increase</u> <u>Allowances for Housing</u> <u>in Zone B</u>	Amend the Zoning Ordinance to increase the allowed density in the Public Facilities Zone (Zone B) to 60 dwelling units per acre maximum.	Zoning amendment completed within 3 years of the Housing Element rezoning deadline, by January 2026.	<u>Zone B</u>	<u>Accommodate minimum 20</u> <u>units per site, 132 units on</u> <u>properties in Zone B.</u>		
Program 1.G: Facilitating <u>Multi-family</u> <u>Development in Zone C</u>	Amend the Zoning Ordinance to increase the maximum allowed residential density in Zone C to 60 dwelling units per acre, increase the three-story maximum height limitation to 4 stories, and allow parking reductions for certain multi- family and affordable projects. Commit to modifying other standards as needed to achieve	<u>Complete Zoning</u> <u>Amendments by</u> <u>January 2026.</u>	Zone C	Produce 15 units on properties in Zone C.		

Housing Element	Constille			
Programs	<u>Specific</u> Commitment	<u>Timeline</u>	Geographic Targeting	2023-2031 Metric
Programs				
	maximum allowed			
	<u>densities.</u>			
Program 1.H: Increase	Amend the Zoning	Zoning amendment	Zone D	Produce 191 multi-family or
Allowances for Housing	Ordinance to allow	completed by January		mixed use units in Zone D by
in Zone D	residential densities	2026. Ongoing		the close of the planning
	up to 81 units per	coordination with		period (January 31, 2031).
	<u>acre in Zone D;</u>	property owners.		
	remove the			
	Conditional Use			
	<u>Permit</u>			
	requirements for			
	multi-family			
	<u>development in</u>			
	Zone D; and relax			
	parking, setback,			
	and lot coverage			
	requirements in Zone D. Commit to			
	modifying other			
	standards as			
	needed to achieve			
	maximum allowed			
	densities.			
Program 1.I: Lot Mergers		Zoning amendment	Zones C and D	Zoning Ordinance
to Facilitate Housing in	Code to incentivize	completed within 3		amendment to facilitate new
Zone C and Zone D	lot mergers and	<u>years of the Housing</u>		multi-family and mixed-use housing in Zone C and Zone
	<u>create lot merger</u>	Element rezoning		
	<u>standards.</u>	<u>deadline, by January</u> 2026. Ongoing		<u>D.</u>
		coordination with		
		property owners.		
Program 1.Q: Density	Issue a request for	<u>RFP and Zoning</u>	<u>Citywide</u>	Zoning Ordinance
Bonus Ordinance	proposals for a	amendment completed		amendment to encourage
	<u>consultant or</u>	<u>within 3 years of the</u>		utilization of the density
	consulting firm to	Housing Element		bonus to promote market-rate
	develop a local	rezoning deadline, by		and affordable housing
	density bonus that	<u>January 2026.</u>		construction.
	is inclusive of State			
	of California density			
	bonus incentives and creates			
	incentives for local			
	goals for affordable			
	housing above the			
	minimum			
	requirements of			

<u>Housing Element</u> <u>Programs</u>	<u>Specific</u> Commitment	<u>Timeline</u>	Geographic Targeting	2023-2031 Metric
	<u>State density bonus</u> <u>law.</u>			
Program 1.S: ADU Compliance	Revise the ADU ordinance for compliance with State law to address any issues that HCD raises upon review of the City's ordinance.	Zoning amendment completed within 6 months of receipt of the letter from HCD.	<u>Citywide</u>	Zoning amendment completed to encourage the creation of accessory dwelling units (see metrics for other ADU programs).
Program 1.T: On- and Off-Site Improvement Standards	Develop clear and objective on- and off-site improvement standards to facilitate and streamline housing development and ensure necessary improvements are constructed.	Develop clear development standards for on- and off-site infrastructure development by January 2025.	<u>Citywide</u>	Zoning amendment completed to facilitate and streamline housing development and ensure necessary improvements are constructed.
Program 2.C: Use of Original Materials and Construction Methods	Maintain Planning and Building standards which allow the use of original materials and construction methods in home remodeling.	<u>Ongoing.</u>	<u>Citywide</u>	Maintain Planning and Building standards which allow the use of original materials and construction methods in home remodeling.
Program 4.L: Allow Parking Reductions for Multi-Family, Mixed-Use, and Affordable Projects	Reduce constraints to multi-family housing development and amend the Zoning Ordinance to reduce parking for multi-family, mixed- use, and affordable housing projects.	<u>Amend the Zoning</u> <u>Ordinance by March</u> 2024.	<u>Citywide, focused on Zone</u> <u>C and D</u>	Zoning Ordinance amendment to reduce constraints that may adversely affect multi-family project feasibility.
Program 4.M: Facilitate Multi-Family and Residential Mixed-Use Projects by Right Subject to Objective Standards	Adopt objective design standards for multi-family and residential mixed- use projects and amend required findings for	Adopt first phase of standards by July 2023. Complete second phase City Code amendments by end of 2023.	<u>Citywide, focused on Zone</u> <u>C and D</u>	<u>Facilitate 50 multi-family</u> <u>housing units.</u>

Housing Element	<u>Specific</u>	Timeline	Geographic Targeting	2023-2031 Metric
Programs	<u>Commitment</u>			
	approval to			
	<u>eliminate</u>			
	subjectivity			
	consistent with			
	<u>State law.</u>			
Program 4.N: Allow	Amend the Zoning	Amend the Zoning	Citywide	Zoning Ordinance
Transitional and	Ordinance to permit	Ordinance by March		amendment to facilitate
Supportive Housing by	permanent	2024.		transitional and supportive
Right in Zones that	supportive housing			housing.
Allow Residential Uses	without			
	discretionary action			
	in zones allowing			
	multi-family and			
	mixed-use			
	development and			
	comply with State			
	law.			
Program 4.O: Allow Low	Amend the Zoning	Amend the Zoning	<u>Citywide</u>	Zoning Ordinance
Barrier Navigation	Ordinance to allow	Ordinance by March		amendment to facilitate low
Centers by Right in	Low Barrier	2024.		barrier navigation centers.
Zones that Allow	Navigation Centers			
Residential Uses	in all zones that			
	allow residential			
	and mixed-use.			
Program 4.P: Residential	Amend the Zoning	Amend the Zoning	Citywide	Zoning Ordinance
Care Facilities	Ordinance to define	Ordinance by March		amendment to define and
	and allow	2024.		allow residential care facilities
	residential care			consistent with State law and
	facilities consistent			HCD guidance for care
	with State law and			facilities for both up to six
	HCD guidance for			persons and for seven or
	care facilities for			more persons.
	<u>both up to six</u>			
	<u>persons and for</u>			
	<u>seven or more</u>			
	<u>persons.</u>			
Program 4.Q: Parking	Amend the Zoning	Amend the Zoning	<u>Citywide</u>	Zoning Ordinance
Reductions for Persons	Ordinance to	Ordinance by March		amendment to allow parking
<u>with Disabilities,</u>	include parking	<u>2024.</u>		reductions or waivers for
Seniors, and Other	reductions or			housing for persons with
<u>Housing</u>	waivers for housing			disabilities, seniors, and other
	for persons with			housing types to reduce
	disabilities, seniors,			development constraints.
	and other housing			
	types which may			
	not require the			

Housing Element	<u>Specific</u>	Timeline	Geographic Targeting	2023-2031 Metric
Programs	<u>Commitment</u>			
	standard number of			
	spaces.			
	<u>spaces.</u>			
Program 4.R: Permit	Adopt local	Develop department	<u>Citywide</u>	Adopted procedures to permit
Streamlining	procedures	application form,		streamlining consistent with
	consistent with SB	handouts, and		<u>SB 35.</u>
	35, including	checklists and provide		
	developing an	on City's website by		
	application form,	March 2024.		
	checklist, and			
	written policy and/or			
	project approval			
	guidelines.			
	<u>guidelines.</u>			
Program 4.U: Amend	<u>Develop a</u>	Implement Zoning	<u>Citywide</u>	Completed Zoning Ordinance
Conditional Use Permit	conditional use	amendments within 3		amendment to develop
Findings	permit process that	years of the Housing		revised conditional use permit
	complies with State	Element rezoning		process and findings.
	law and	deadline (by January		
	distinguishes	<u>2026).</u>		
	between required	<u>2020].</u>		
	findings for			
	<u>commercial uses</u>			
	and required			
	findings for			
	<u>residential uses.</u>			
Program 4.V: Allow	Amend the Zoning	Implement Zoning	Zone A religious facility	Completed Zoning Ordinance
Emergency Shelters As	Ordinance to allow	amendments within 3	sites	amendment to facilitate the
Accessory Uses to	emergency shelters	years of the Housing		development of emergency
Religious Facilities in	by right as an	Element rezoning		shelters at religious facilities
Zone A	accessory use to	deadline (by January		in Zone A
	religious facilities.	<u>2026).</u>		
	rengious raolinico.	<u>2020).</u>		
Program 4.W: Place-	<u>Target</u>	Prioritize CIP annually.	Areas identified for future	Allocation of CIP funding to
Based Improvement	improvements in		lower income housing in	prioritize infrastructure
Priority Program	Piedmont that could		the sites inventory, such as	funding using a place-based
	expand housing		Park Boulevard, Grand	and equity-based framework.
	choices for lower		Avenue, and Moraga	
	income people		Canyon.	
	(including people			
	with disabilities),			
	increase housing			
	development			
	opportunities,			
	address community			
	concerns regarding			
	concerns regarding			
	access, and target			
	access, and target investment in areas			
	access, and target			

Housing Element	Specific	Timeline	Geographic Targeting	2023-2031 Metric
Programs	<u>Commitment</u>			
	infrastructure, such			
	as a future sewer			
	system			
Program 5.L: Definition	Revise the	Within 3 years of the	<u>Citywide</u>	Completed Zoning Ordinance
<u>of Family</u>	definition of "family"	Housing Element		amendment to update
	and remove any	rezoning deadline, by		<u>definition of "family".</u>
	implicit	<u>January 2026.</u>		
	requirements that families be			
	<u>"traditional", that</u> members "share			
	household			
	activities", and			
	requiring a "single			
	written lease".			
	whiteh lease .			
Availability of Affordable	<u>Units in a Range of</u>	<u>Sizes</u>	r	
Program 1.B: Market-	Maintain and	Ongoing (maintain and	Citywide (but also in Zones	Produce 128 units across
Rate Accessory Dwelling		update existing	<u>A and E in particular)</u>	multiple income categories.
<u>Units</u>	regulations and	<u>regulations).</u>		
	procedures that			
	support the			
	development of			
	market-rate			
	accessory dwelling			
	units in Piedmont			
	neighborhoods.			
Program 1.E: Require	Study and develop	Zoning amendment	<u>Citywide (but also in Zones</u>	Completed Zoning Ordinance
ADUs for New Single-	an alternative which	completed within 3	A and E in particular)	amendment to require the
Family Residence	will allow an in-lieu	<u>years of the Housing</u>		construction of an ADU or
Construction	fee to fund City	Element rezoning		JADU with the construction of
	affordable housing	<u>deadline, by January</u>		<u>a new residence as specified.</u>
	programs, including	<u>2026.</u>		
	Programs 3.E and			
	<u>3.F.</u>			
Program 2.A: CDBG	Apply for	Apply for Community	Citywide	Assist 8 low-
Funding	Community	Development Block		income/moderate-income
	Development Block	Grant (CDBG) funds for		households with home
	Grant (CDBG)	housing maintenance		rehabilitation by the close of
	funds for housing	and production on an		the planning period (January
	maintenance and	annual basis; Ongoing		<u>31, 2031).</u>
	production and	public awareness		
	establish a process	<u>campaign, if funds are</u>		
	for informing the	<u>received.</u>		
	public that such			
	funds are available.			
	If such funds are			

Housing Element	<u>Specific</u>	Timeline	Geographic Targeting	2023-2031 Metric
Programs	<u>Commitment</u>		Geographic Targeting	<u>EVEN FORTUNETTE</u>
	received, a priority			
	should be placed			
	on their use to			
	assist households			
	with incomes less			
	than 30 percent of			
	<u>area median</u>			
	income.			
Program 2.B: Availability	Maintain zoning	Ongoing (see specific	<u>Citywide</u>	Maintain zoning regulations
of Small Homes	regulations that	timeframes for other		that allow for small (less than
<u>or omail nomes</u>		programs: 1.J, 4.J, 4.K,		1,800 square feet) homes.
	than 1,800 square	<u>4.M).</u>		<u>1,000 square rect/nomes.</u>
	feet) homes.	<u>+.ivi).</u>		
	<u>ieet) nomes.</u>			
Program 3.C: Monitoring	Increase the ADU	Ongoing.	Citywide (but also in Zones	Received input from
Accessory Dwelling Unit	stock and improve		A and E in particular)	applicants who considered
Missed Opportunities	ADU policies and		· · · · · · · · · · · · · · · · · · ·	adding an accessory dwelling
	regulations through			unit, but ultimately decided
	a better			not to, and applicants who
	understanding of			received approval for a unit
	property owners			but then decided not to build
	that considered			or rent it.
	adding an ADU, but			
	decided not to			
	move forward.			
	move forward.			
Program 3.D: Monitoring	Monitor potential	Identify all sites which	Citywide (but also in Zones	Accommodate 10 new
Additional Accessory	opportunities for	meet threshold by 2024.	<u>A and E in particular)</u>	accessory dwelling units in
Dwelling Unit	accessory dwelling	Contact property		new homes or homes that are
<b>Development</b>	units with new	owners by 2025.		expanded with major
<b>Opportunities</b>	home construction	Ongoing advertisement		additions during the planning
	or as part of	of ADU opportunities as		period.
	renovation or	applications are		
	expansion of	submitted.		
	existing homes			
	located on larger			
	lots that are			
	conducive to			
	accessory dwelling			
	unit creation.			
Program 3.E: Affordable	Create Affordable	Meet with City Council	Citywide (but also in Zones	Support approximately 17
Housing Fund	Housing Fund for	by December 2023 to	<u>A and E in particular)</u>	new income-restricted ADUs,
	the construction of	<u>discuss potential risks</u>		Junior ADUs, or other
	new ADUs and	and opportunities.		housing unit types during the
	Junior ADUs and	Create affordable		planning period.
	other affordable	housing fund by July		
	housing types with	<u>2024.</u>		
	occupancy			
	restricted to very-			

Housing Element	Specific	Timeline	Geographic Targeting	2023-2031 Metric
Programs	<u>Commitment</u>			
Program 3.F: Incentives for Rent-Restricted ADUs	Iow-income (31% to50% AMI) andextremely-low-income (30% orless of AMI)residents for aminimum period of15 years.Amend the zoningregulations andprocedures tocreate new	Amend ADU ordinance to increase by January 2026.	<u>Citywide (but also in Zones</u> <u>A and E in particular)</u>	Develop 20 new, income- restricted ADUs and/or Junior ADUs (JADUs) during the planning period.
	incentives for rent and occupant income-restricted ADUs and streamline the review of all ADUs and JADUs.			
<u>Program 4.J: Small Lot</u> <u>Housing Study</u>	Study and develop standards for small lot/infill projects to facilitate small home projects.	Complete small lot/infill study by December 2025. Present results and any recommendations of the study to Council in Q1 2026 for direction to pursue zoning amendments or other recommendations.	<u>Citywide</u>	<u>Completed small lot housing</u> <u>study to explore incentives to</u> <u>protect small homes.</u>
<u>Program 4.K: Small Lot</u> <u>Affordable Housing</u> <u>Study</u>	Seek funding to conduct a study to better understand viability of affordable housing development on small lots, or develop a program to help facilitate the consolidation of land to realize the potential of smaller building sites in this area. Understand the viability of affordable housing on smaller, infill lots.	Monitor grant funding opportunities through March 2024. If no funding becomes available, present status of program to Council in March 2024 for direction.	Citywide	Secure funding to conduct a study to better understand viability of affordable housing development on small lots, or develop a program to help facilitate the consolidation of land to realize the potential of smaller building sites in this area.

Housing Element	<u>Specific</u>	Timeline	Geographic Targeting	2023-2031 Metric
Programs	<u>Commitment</u>			
Program 4.S: Prioritize Sewer Hookups for Residential Development for Lower-Income Housing	policies and	<u>August 2024.</u>	<u>Citywide</u>	Adopted policies to grant a a priority for sewer hookups to developments.
Program 5.A: Shared Housing Publicity and Media Initiative	Increase awareness of Piedmont's shared housing regulations and encourage households to participate in the program.	<u>Initiate in 2022 and</u> ongoing.	<u>Citywide (particularly</u> <u>persons living alone in</u> <u>large single-family homes)</u>	Develop web-based information and news articles to encourage additional room rentals during the planning period.
<u>Program 5.B: Shared</u> <u>Housing Matching</u> <u>Services</u>	Issue an RFP to partner with an organization to provide shared housing matching services, particularly to low- income households, including families and seniors.	<u>September 2023.</u> <u>Amend Ordinance by</u> <u>August 2024.</u>	<u>Citywide</u>	Issued request for proposals (RFP) to partner with an organization to provide shared housing matching services (such as counseling, referrals, educational workshops, and supportive services) in Piedmont.
Program 5.H: Housing for Extremely Low- Income Individuals and Households	Issue a request for proposals from planning consultants to support City staff in expediting developing standards that encourage the development of SROs, co-housing, and additional extremely low- income accessory dwelling units through the City's affordable accessory dwelling	Issue RFP by March 2024 and amend the Zoning Ordinance to allow SROs in Zones C and D within 3 years of the Housing Element rezoning deadline (by January 2026).	<u>Zones C and D</u>	Produce 10 lower-income units.

Housing Element	Specific	Timeline	Geographic Targeting	2023-2031 Metric
Programs	<u>Commitment</u>			
	unit program and			
	other means.			
	Amend the Zoning			
	Ordinance to allow			
	SROs in Zone C			
	and Zone D.			
Program 5.I: Housing	Develop incentives	Investigate incentives	Citywide (but also in Zones	Facilitate 5 new units for ELI
For Extremely Low-	to meet the needs	by December 2023 and	A and E in particular)	individuals.
Income Families	of Piedmont's	pursue		
	extremely low-	recommendations within		
	income families,	1 year (December		
	potentially including	2024).		
	modified			
	development			
	standards for			
	ADUS.			
	<u></u>			
Program 5.K:	Collaborate with	Within 3 years of the	<u>Citywide</u>	Secure \$20 million Homekey
Transitional and	nonprofit affordable	Housing Element		grant to secure a location for
Supportive Housing for	housing	rezoning deadline, by		permanent supportive
Extremely Low-Income	organization to	January 2026.		housing.
Residents	convert a home or			
	homes to			Convert a home or homes to
	transitional housing.			transitional housing for six
				<u>persons.</u>
Program 7.D: Fair	Create a Fair	The Fair Housing Task	Citywide	Convene the Fair Housing
Housing Task Force	Housing Task	Force will work together	<u></u>	Taskforce quarterly
TENETING TRAILEVING	Force to engage in	to determine and		throughout the planning
	outreach with	address fair housing		period.
	lower-income and	issues in the City on a		
	special needs	<u>quarterly basis.</u>		
	households or their	June 2024: Identify		
	representatives	Task Force members.		
	(e.g., school district	December 2024: Host		
	employees, Council	first meeting with Task		
	or Commission	Force and City staff to		
	representation,	determine Task Force		
	local non-profits,	mission and priorities		
	and/or local	and determine meeting		
	<u>religious leaders).</u>	schedule for 2025-		
		2026.		
Location and Type of Aff	ordable Housing			
Program 1.J: SB 9	Adopt objective	Adopt objective design	Zones A and E	Produce 40 units as part of
Facilitation Amendments	design standards	standards for SB 9		<u>this program.</u>
	for single-family	properties by December		-
	zones (Zone A and	2023. Amend the		
	Zone E) to help	Zoning Ordinance to		
				I]

<u>Housing Element</u> <u>Programs</u>	<u>Specific</u> Commitment	<u>Timeline</u>	Geographic Targeting	2023-2031 Metric
	streamline review and approval of projects on properties that are eligible for lot splits and/or additional units under SB 9. Amend the Zoning Ordinance to encourage large lots to take advantage of opportunities under SB 9.	encourage large lot splits under SB 9 by April 2024. Develop SB 9 factsheets and FAQs by July 2024.		
Program 1.L: Specific Plan	Develop a specific plan to accommodate at least 132 dwelling units at a density of 40 to 60 dwelling units per acre affordable to a variety of households, including seniors, disabled persons, single-parents, low- income families, and people requiring supportive services.	Develop a specific plan starting by December 2023 with adoption targeted by end of 2026.	<u>Moraga Canyon</u>	Accommodate at least 132 dwelling units at a density of <u>40 to 60 dwelling units per</u> acre affordable to a variety of households, including seniors, disabled persons, single-parents, low-income families, and people requiring supportive services.
<u>Program 1.M:</u> <u>Manufactured and</u> <u>Mobile Homes</u>	Amend the Zoning Ordinance to allow manufactured homes consistent with State law.	<u>Amend the Zoning</u> <u>Ordinance by March</u> 2024.	<u>Citywide</u>	Produce 5 above-moderate income units during the planning period.
<u>Program 1.R: Lower-</u> <u>Income Sites</u> <u>Modifications to</u> <u>Address Shortfall</u>	Accommodate the lower income RHNA shortfall as required by Government Code Section 55583.2(h) and (i).	Amend the Zoning Ordinance as described above by April 2024. Complete zoning amendment programs (1.D, 1.F, 1.G, and 1.H by January 2026)	<u>Citywide</u>	Completed Zoning Amendment programs to accommodate the lower income RHNA shortfall as required by Government Code Section 55583.2(h) and (i).
<u>Program 1.U: Priority</u> <u>Development Area</u> <u>Designation</u>	<u>Pursue a Priority</u> <u>Development Area</u> <u>(PDA) designation</u> <u>to support</u>	<u>Secure PDA</u> <u>designation by</u> <u>December 31, 2023 and</u> <u>seek State funding to</u>	<u>Zone D along Grand</u> <u>Avenue and land within</u> <u>Moraga Canyon, areas</u> <u>where existing programs</u>	PDA designation to support affordable housing development.

Appendix F: Affirmatively Furthering Fair Housing

Piedmont | F-79

<u>Housing Element</u> Programs	<u>Specific</u> <u>Commitment</u>	<u>Timeline</u>	Geographic Targeting	2023-2031 Metric
	affordable housing development.	support affordable housing development when OBAG 4 funding becomes available.	support increased density, and use of surplus public land to increase production of lower income housing during the 6 <sup>th</sup> Cycle.	
<u>Program 2.D:</u> <u>Condominium</u> <u>Conversions</u>	Maintain the existing requirement that the removal of any multi-family rental apartment must be matched by the creation of a new rental apartment elsewhere in the City.	<u>Ongoing.</u>	<u>Citywide</u>	<u>Maintenance of existing</u> <u>requirements regarding</u> <u>condominium conversions.</u>
<u>Program 3.B: Increase</u> <u>Number of Legal</u> <u>Accessory Dwelling</u> <u>Units</u>	Increase the ADU stock with legal. complying units by offering incentives and waivers for unintended and/or existing non- permitted ADUs.	Initial contact of known unpermitted ADUs by December 2024, ongoing coordination.	<u>Citywide (but also in Zones</u> <u>A and E in particular)</u>	<u>Convert at least 17</u> <u>unintended accessory</u> <u>dwelling units into permitted</u> <u>accessory dwelling units</u> <u>during the planning period.</u>
<u>Program 3.G:</u> <u>Inclusionary Housing</u>	Provide additional affordable housing opportunities equally distributed and integrated with market-rate developments.	RFP to hire consultant to evaluate inclusionary options by December 2023. Finalize recommendations by December 2024. Adopt requirements April 2025, if applicable and recommended by the analysis.	<u>Citywide</u>	Evaluated inclusionary housing requirements and other alternatives for new multi-family housing development.
<u>Program 7.E: Fair</u> <u>Housing Mobility</u> <u>Program</u>	Employ a suite of actions to be targeted in highest resource areas and single-family neighborhoods throughout the City, including targeting education, funding, program resources, and outreach with an overall goal of expanding housing	See respective programs (1.D, 1.E, 1.J, 3.E, 3.F, 4.W, 5.B) for program timelines. Annually review progress and effectiveness as part of Annual Progress Report (APR). By 2027, revise or add additional programs if not making	<u>Citywide</u>	Execution of actions and land use strategies to expand and diversify housing stock.

Housing Element	<u>Specific</u>	Timeline	Geographic Targeting	2023-2031 Metric
Programs	<u>Commitment</u>		<u>Creographic rargening</u>	
	opportunities	adequate progress		
	affordable to	toward total unit target.		
	extremely low, very	toward total drift target.		
	low, low, and			
	moderate income			
	households.			
	<u>nouscrioids.</u>			
<u>Community Opposition a</u>	<u>nd Lack of Awarene</u>	<u>ss</u>		
Program 1.C: Public	Increase	Establish goals and	While promotion of	Established goals and
Engagement for	awareness of the	metrics for ADU	materials and outreach will	metrics; identification of
Accessory Dwelling	ADU program	program and identify	occur citywide, the City will	underserved and racially and
<u>Units</u>	<u>amongst</u>	underserved and	enhance promotion efforts	ethnically diverse groups;
	underserved and	racially and ethnically	reach underserved and	distributed media and
	racially and	diverse groups and	racially and ethnically	<u>materials.</u>
	ethnically diverse	potential contacts and	<u>diverse groups.</u>	
	members of the	liaisons by the end of		
	<u>Piedmont</u>	2022. Coordinate with		
	<u>community.</u>	liaisons and groups to		
		develop appropriate		
		outreach and		
		informational materials		
		by July 2023. Distribute		
		media and materials by		
		December 2023.		
		Annually monitoring		
		program success		
		starting in January		
		<u>2024.</u>		
Program 3.A: Affordable	Initiate a public	<u>Complete campaign</u>	<u>Citywide (but also in Zones</u>	Public information and
Accessory Dwelling Unit		strategy and materials	A and E in particular)	education campaign.
Public Information	education	by 2024, ongoing		
Campaign	campaign about	advertising of materials		
	accessory dwelling	in print and digital		
	units, including	media.		
	definitions,			
	regulations for their			
	use, opportunities			
	for their			
	construction, and			
	the various			
	incentives offered			
	by the City to create			
	rent-restricted units.			
	The campaign			
	should add a			
	"human interest"			
	dimension by			
	focusing on the			
				1

Housing Element	Specific	Timeline	Geographic Targeting	2023-2031 Metric
Programs	Commitment			
	stories of actual accessory dwelling unit owners and tenants in Piedmont.			
<u>Program 4.A: Media</u> <u>Strategy</u>	Prepare and update printed brochures and web-based materials which inform residents about the planning and building processes in Piedmont.	<u>Updated printed</u> <u>brochures and upload</u> <u>material to website by</u> <u>December 2023.</u>	<u>Citywide</u>	<u>Printed brochures and</u> <u>uploaded material to website.</u>
Program 4.G: Clarify the City Charter through	Combat misconceptions by	<u>Conduct two town hall</u> meetings: One at the	<u>Citywide</u>	<u>Conduct two town hall</u> <u>meetings</u>
<u>Outreach to Residents</u>	proactively educating and informing the public regarding City processes and clarifying the legal City Charter interpretation.	time of Zoning Code updates described in programs (1.D, 1.F, 1.G, 1.H) estimated in January 2024 and one at the time of Specific Plan adoption (Program 1.L), estimated in 2025.		
Program 4.H: Reform the		Concurrent with other	<u>Citywide</u>	Completed reform of
<u>Municipal Code to</u> <u>Clarify the Charter</u>	Municipal Code to clarify prior City <u>Attorney</u> interpretation that the City Charter does not preclude zoning amendments and does not impede the production of housing.	Zoning Amendments <u>.</u> but no later than end of 2024.		<u>Municipal Code.</u>
Program 5.A: Shared	Increase	Initiate in 2022 and	Citywide (particularly	Develop web-based
<u>Housing Publicity and</u> <u>Media Initiative</u>	awareness of Piedmont's shared housing regulations and encourage households to participate in the	<u>ongoing.</u>	<u>persons living alone in</u> <u>large single-family homes)</u>	information and news articles to encourage additional room rentals during the planning period.

<u>Housing Element</u> Programs	<u>Specific</u> <u>Commitment</u>	<u>Limeline</u>	Geographic Targeting	2023-2031 Metric
Program 5.G: Faith Community Participation	Work with the local faith community to serve residents in need within Piedmont and the greater East Bay, and to identify potential partners for meeting local extremely low- income housing needs.	Work with local faith- based institutions to assist extremely-low income persons on an ongoing basis; Conduct two outreach meetings with local faith-based institutions to discuss AB 1851, AB 2244, and Housing Element Program 1.D in June 2024 and September 2024.	<u>Citywide</u>	<u>Conduct two outreach</u> <u>meetings with local faith-</u> <u>based organizations to inform</u> <u>them about AB 1851 and</u> <u>provide technical assistance.</u>
Program 7.A: Public Information	Continue to provide and expand printed information on fair housing laws at City Hall and web-based information on the City's website.	<u>Ongoing.</u>	<u>Citywide</u>	Printed information on fair housing laws at City Hall and web-based information on the City's website.
<u>Program 7.C: Housing</u> <u>Equity</u>	Pursue grants to expand its publicity campaign to underserved and racially and ethnically diverse communities.	Identify target underserved and racially and ethnically diverse groups by December 2023. Distribute media for outreach by December 2024.	<u>Citywide</u>	Prepare graphics and photographs and other representation to publicize the benefits of the City's affordable and fair housing programs to all Piedmont community members.